

MONROE COUNTY

Environment and Public Works Committee

April 24, 2023 5:15 PM

AGENDA.

- A. ROLL CALL
- B. PUBLIC FORUM
- C. APPROVAL OF MINUTES

March 27, 2023

D. NEW BUSINESS

23-0118

Classification of Action and Determination of Significance Pursuant to the State Environmental Quality Review Act for the Acceptance of Maintenance Jurisdiction of Approximately .092 Acre of Right-of-Way for former New York State Highway (Route) No. 65, Town of Pittsford - County Executive Adam J. Bello

23-0130

Acceptance of a Grant from the Oswego County Soil and Water Conservation District for the Water Quality Program and Authorize a Contract with the Monroe County Soil and Water Conservation District - County Executive Adam J. Bello

23-0131

Classification of Action and Determination of Significance Pursuant to the State Environmental Quality Review Act for the Innovative Field Home Clubhouse, Batting Building and Site Upgrades Project - County Executive Adam J. Bello

23-0132

Authorize a Contract with Steve General Contractor, Inc for Construction Services for the Innovative Field Home Clubhouse Renovation, Batting Building, and Site Upgrades Project - County Executive Adam J. Bello

23-0133

Classification of Action and Determination of Significance Pursuant to the State Environmental Quality Review Act for the Construction of a Synthetic Turf Pitch and Putt Practice Area at Genesee Valley Park - County Executive Adam J. Bello

E. OTHER MATTERS

F. ADJOURNMENT

The next meeting of the Environment & Public Works Committee will be held on May 22, 2023 at 5:15 p.m



ATTACHMENTS:

Description File Name

 $\begin{tabular}{lll} $\tt M$ arch 27, \\ 2023 \end{tabular} & 3.27.23_{\rm EPW_Minutes.pdf} \end{tabular}$

Summary of Minutes

ENVIRONMENT & PUBLIC WORKS COMMITTEE

March 27, 2023

5:15 p.m.

Chairman McCabe called the meeting to order at 5:18 p.m.

MEMBERS PRESENT: Sean McCabe (Chair) Mark Johns (Vice-Chair), Tracy DiFlorio, George

Hebert, Susan Hughes-Smith (RMM), Howard Maffucci

MEMBERS EXCUSED: Albert Blankley (Excused)

OTHER LEGISLATORS PRESENT: Ricky Frazier, John B. Baynes, Frank X. Allkofer, Dave Long, Maria

Vecchio, Mercedes Vazquez Simmons

ADMINISTRATION PRESENT: Jeff McCann (Deputy County Executive), Adrienne Green (Legislative

Liaison), Don Crumb (Law Dept.) Michael Garland, P.E. (DES Director), Robert Franklin (CFO), John Bringewatt (County Attorney), Laura Smith

(Chief Deputy County Attorney)

<u>PUBLIC FORUM</u>: There were no speakers.

APPROVAL OF MINUTES: The minutes of February 27, 2023 were approved as submitted.

NEW BUSINESS:

23-0073 - Acceptance of a Grant from the New York State Department of Environmental

Conservation for Climate Smart Communities for the Organics Management Plan -

County Executive Adam J. Bello

MOVED by Legislator Johns, SECONDED by Legislator Hebert.

ADOPTED: 6-0

23-0075 - Authorization to Enter into a Grant Agreement with New York State for Aid Relating to

Four (4) Projects at the Frederick Douglass - Greater Rochester International Airport -

County Executive Adam J. Bello

MOVED by Legislator Hebert, SECONDED by Legislator Johns.

ADOPTED: 6-0

OTHER MATTERS

ADJOURNMENT:

There being no other matters, Chairman McCabe adjourned the meeting at 5:45 p.m.

The next meeting of the Environment and Public Works Committee will be Monday, April 24, 2023 at 5:15 P.M.

Respectfully Submitted, Frank Keophetlasy

Deputy Clerk of the Legislature



ATTACHMENTS:

Description File Name

n Referral R23-0118.pdf



Office of the County Executive

Monroe County, New York

Adam J. Bello
County Executive

OFFICIAL FILE COPY

Not to be removed from the Office of the Legislature Of

Monroe County

Committee Assignment

ENV. & PUB. WORKS

April 7, 2023

To The Honorable Monroe County Legislature 407 County Office Building Rochester, New York 14614

Subject:

Classification of Action and Determination of Significance Pursuant to the State Environmental Quality Review Act for the Acceptance of Maintenance Jurisdiction of Approximately .092 Acre of Right-of-Way for former New York State Highway (Route) No. 65, Town of Pittsford

Honorable Legislators:

I recommend that Your Honorable Body determine whether the transfer of maintenance jurisdiction of approximately .092 acre of right-of-way for former New York State Highway (Route) No. 65 in the Town of Pittsford from the New York State Department of Transportation may have a significant adverse impact on the environment pursuant to the State Environmental Quality Review Act ("SEQRA").

The transfer of maintenance jurisdiction of approximately .092 acre of right-of-way of former New York State Highway (Route) No. 65 in the Town of Pittsford has been preliminary classified as an Unlisted action. The SEQRA regulations found at 6 NYCRR Part 617 requires that no agency shall carry out or approve an Action until it has complied with the requirements of SEQRA.

The specific legislative actions required are:

- 1. Determine that the transfer of maintenance jurisdiction of approximately .092 acre of right-of-way for former New York State Highway (Route) No. 65 in the Town of Pittsford is an Unlisted action.
- 2. Make a determination of significance regarding the transfer of maintenance jurisdiction of approximately .092 acre of right-of-way for former New York State Highway (Route) No. 65 in the Town of Pittsford pursuant to 6 NYCRR § 617.7.

3. Authorize the County Executive, or his designee, to take such actions to comply with the requirements of the State Environmental Quality Review Act, including without limitation, the execution of documents and the filing, distribution and publication of the documents required under the State Environmental Quality Review Act, and any other actions to implement the intent of this resolution.

This designation will have no impact on the revenues or expenditures of the current Monroe County budget.

I recommend that this matter be referred to the appropriate committee(s) for favorable action by Your Honorable Body.

Adam J. Bello

Monroe County Executive

AJB:db

Short Environmental Assessment Form Part 1 - Project Information

Instructions for Completing

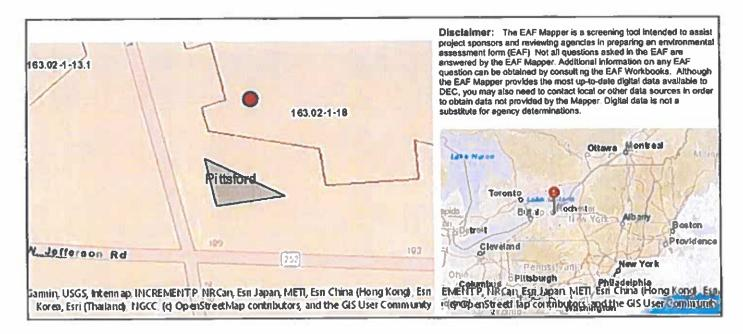
Part 1 – Project Information. The applicant or project sponsor is responsible for the completion of Part 1. Responses become part of the application for approval or funding, are subject to public review, and may be subject to further verification. Complete Part 1 based on information currently available. If additional research or investigation would be needed to fully respond to any item, please answer as thoroughly as possible based on current information.

Complete all items in Part 1. You may also provide any additional information which you believe will be needed by or useful to the lead agency; attach additional pages as necessary to supplement any item.

Part 1 - Project and Sponsor Information						
						
Name of Action or Project:		Ma Ma	A. Otata I Habaraa (Danta) bi	- 05 T-	of Ditto	ford
Accept Maintenance Jurisdiction of Approximately .092		omer New Yo	nk State Highway (Route) N	0. 03, 10	- OI FRES	iora
Project Location (describe, and attach a location						
Right-of-Way for former New York State Highway (Route	e) No. 65, Town of Pillston	0				
Brief Description of Proposed Action:	A one of Diebs of Miss for fo	samor Maur Va	de Stato Wichway (Doute) N	la 65 Ta	was of Pitts	ford as
Accept Maintenance Jurisdiction of Approximately .092 shown on Map No. 25-C Parcel No. 25.	Acre of Right-of-Way for to	omer New To	rk State ragnway (Route) is	0. 05, 10	WII OI FILIS	iloid as
10.7 30. 58						
Name of Applicant or Sponsor:			Telephone: 685-753-123:	3		
Monroe County			E-Mail:			
Address:						
39 West Main Street						
City/PO:			State:	Zip C	ode:	
Rochester		11	NY	14614		
1. Does the proposed action only involve the l	egislative adoption of a	a plan, local	law, ordinance,		NO	YES
administrative rule, or regulation? If Yes, attach a narrative description of the inter	nt of the proposed actio	n and the en	vironmental resources th	nat		
may be affected in the municipality and proceed	to Part 2. If no, contin	nue to questi	on 2.		₩.	
2. Does the proposed action require a permit,				_	NO	YES
If Yes, list agency(s) name and permit or appro-	val: New York State Depa	rtment of Tran	sportation			\checkmark
3. a. Total acreage of the site of the proposed	action?		0.092 acres			
b. Total acreage to be physically disturbed?	?	. —	0.000 acres			
c. Total acreage (project site and any contig or controlled by the applicant or project	guous properties) owne	d	0.092 acres			
of controlled by the approant of project	et sponsot :		40,03			
4. Check all land uses that occur on, are adjoin	ning or near the propose	ed action:				
5. Urban Rural (non-agriculture)	Industrial 🗸	Commercia	Residential (subu	rban)		
Forest Agriculture	Aquatic	Other(Spec	ify):			
Parkland						

		NO	YES	NI/A
5.	Is the proposed action,	NU	169	N/A
	a. A permitted use under the zoning regulations?			\checkmark
	b. Consistent with the adopted comprehensive plan?			V
			NO	YES
6.	Is the proposed action consistent with the predominant character of the existing built or natural landscape	Ħ		7
7	Is the site of the proposed action located in, or does it adjoin, a state listed Critical Environmental Area?		NO	YES
				163
If Y	es, identify:			
_			NO	YES
8.	a. Will the proposed action result in a substantial increase in traffic above present levels?			
	b. Are public transportation services available at or near the site of the proposed action?			7
	c. Are any pedestrian accommodations or bicycle routes available on or near the site of the proposed action?			V
9.	Does the proposed action meet or exceed the state energy code requirements?		NO	YES
Ift	he proposed action will exceed requirements, describe design features and technologies:			
				_
10.	Will the proposed action connect to an existing public/private water supply?		NO	YES
	If No, describe method for providing potable water:	1 2 1 1 20		
_				_
11.	Will the proposed action connect to existing wastewater utilities?		NO	YES
	If No, describe method for providing wastewater treatment:			۱_
				$ \Box$
12	a. Does the project site contain, or is it substantially contiguous to, a building, archaeological site, or dist	trict	NO	YES
wh	ich is listed on the National or State Register of Historic Places, or that has been determined by the			150
	mmissioner of the NYS Office of Parks, Recreation and Historic Preservation to be eligible for listing on the Register of Historic Places?	the	V	<u> </u>
arc	b. Is the project site, or any portion of it, located in or adjacent to an area designated as sensitive for that shaeological sites on the NY State Historic Preservation Office (SHPO) archaeological site inventory?			
	a. Does any portion of the site of the proposed action, or lands adjoining the proposed action, contain		NO	YES
	wetlands or other waterbodies regulated by a federal, state or local agency?			V
	b. Would the proposed action physically alter, or encroach into, any existing wetland or waterbody?		V	
If.	Yes, identify the wetland or waterbody and extent of alterations in square feet or acres:		(Total	
_			4	

14. Identify the typical habitat types that occur on, or are likely to be found on the project site. Check all that apply:		
Shoreline Forest Agricultural/grasslands Early mid-successional		
☐ Wetland ☐ Urban ☑ Suburban		
15. Does the site of the proposed action contain any species of animal, or associated habitats, listed by the State or	NO	YES
Federal government as threatened or endangered?		
16. Is the project site located in the 100-year flood plan?	NO	YES
	lacksquare	
17. Will the proposed action create storm water discharge, either from point or non-point sources?	NO	YES
If Yes,	V	
a. Will storm water discharges flow to adjacent properties?	V	
b. Will storm water discharges be directed to established conveyance systems (runoff and storm drains)?	V	
If Yes, briefly describe:		
	N _E	
18. Does the proposed action include construction or other activities that would result in the impoundment of water	NO	YES
or other liquids (e.g., retention pond, waste lagoon, dam)? If Yes, explain the purpose and size of the impoundment:		
	\checkmark	
19. Has the site of the proposed action or an adjoining property been the location of an active or closed solid waste	NO	YES
management facility?		
If Yes, describe:	\checkmark	
20. Has the site of the proposed action or an adjoining property been the subject of remediation (ongoing or completed) for hazardous waste?	NO	YES
If Yes, describe:		
		╽┖┙
I CERTIFY THAT THE INFORMATION PROVIDED ABOVE IS TRUE AND ACCURATE TO THE BE MY KNOWLEDGE	ST OF	7
Applicant/sponsor/pame: Monroe County Date: 03/09/2023		
Signature: Intly Trycy Title: Director		



Part 1 / Question 7 [Critical Environmental Area]	No
Part 1 / Question 12a [National or State Register of Historic Places or State Eligible Sites]	No
Part 1 / Question 12b [Archeological Sites]	Yes
Part 1 / Question 13a [Wetlands or Other Regulated Waterbodies]	Yes - Digital mapping information on local and federal wetlands and waterbodies is known to be incomplete. Refer to EAF Workbook.
Part 1 / Question 15 [Threatened or Endangered Animal]	No
Part 1 / Question 16 [100 Year Flood Plain]	No
Part 1 / Question 20 [Remediation Site]	No

Agency Use Only	If at	plicable
-----------------	-------	----------

6	one) cor chil [mapped and]
Project:	Clover Rd. 65 Pittsford
Date:	03/09/2022

Short Environmental Assessment Form Part 2 - Impact Assessment

Part 2 is to be completed by the Lead Agency.

Answer all of the following questions in Part 2 using the information contained in Part 1 and other materials submitted by the project sponsor or otherwise available to the reviewer. When answering the questions the reviewer should be guided by the concept "Have my responses been reasonable considering the scale and context of the proposed action?"

		No, or small impact may occur	Moderate to large impact may occur
1.	Will the proposed action create a material conflict with an adopted land use plan or zoning regulations?	▼	
2.	Will the proposed action result in a change in the use or intensity of use of land?	V	
3.	Will the proposed action impair the character or quality of the existing community?	✓	
4.	Will the proposed action have an impact on the environmental characteristics that caused the establishment of a Critical Environmental Area (CEA)?	V	
5.	Will the proposed action result in an adverse change in the existing level of traffic or affect existing infrastructure for mass transit, biking or walkway?	V	
6.	Will the proposed action cause an increase in the use of energy and it fails to incorporate reasonably available energy conservation or renewable energy opportunities?	7	
7.		$\overline{\mathbf{V}}$	
	b. public / private wastewater treatment utilities?	V	
8.	Will the proposed action impair the character or quality of important historic, archaeological, architectural or aesthetic resources?	V	
9.	Will the proposed action result in an adverse change to natural resources (e.g., wetlands, waterbodies, groundwater, air quality, flora and fauna)?	V	
10.	Will the proposed action result in an increase in the potential for erosion, flooding or drainage problems?	V	
11	Will the proposed action create a hazard to environmental resources or human health?	V	

	Agency Use Only [If applicable]				
Project:	Clover Rd. 65 Pittsford				
Date:	03/09/2022				

Short Environmental Assessment Form Part 3 Determination of Significance

For every question in Part 2 that was answered "moderate to large impact may occur", or if there is a need to explain why a particular element of the proposed action may or will not result in a significant adverse environmental impact, please complete Part 3. Part 3 should, in sufficient detail, identify the impact, including any measures or design elements that have been included by the project sponsor to avoid or reduce impacts. Part 3 should also explain how the lead agency determined that the impact may or will not be significant. Each potential impact should be assessed considering its setting, probability of occurring, duration, irreversibility, geographic scope and magnitude. Also consider the potential for short-term, long-term and cumulative impacts.

The action is for the jurisdictional transfer of the property and does not include the physical alteration nor disturbance of the property. Although Part 1 of the EAF indicates there are archaeological resources and wetlands exist in the area, the proposed action does not include physical alteration of the site and any future use of the property will need to be reviewed and consistent with the current zoning code and permitting requirements for wetlands from state and federal regulatory bodies. Accordingly, It has been determined that no significant adverse environmental impacts from this action will occur.

that the proposed action may result in one or more pote environmental impact statement is required.	
Check this box if you have determined, based on the into that the proposed action will not result in any significant Monroe County	rmation and analysis above, and any supporting documentation, adverse environmental impacts.
Name of Lead Agency	Date
Adam J. Bello	County Executive
Print or Type Name of Responsible Officer in Lead Agency	Title of Responsible Officer
Signature of Responsible Officer in Lead Agency	Signature of Preparer (if different from Responsible Officer)

PRINT FORM



ATTACHMENTS:

Description File Name

n Referral R23-0130.pdf



Office of the County Executive

Monroe County, New York

Adam J. Bello
County Executive

April 7, 2023

No. 230130

Not to be removed from the Office of the Legislature Of Monroe County

Committee Assignment

ENV. & PUB. WORKSL

WAYS & MEANS

To The Honorable Monroe County Legislature 407 County Office Building Rochester, New York 14614

Subject:

Acceptance of a Grant from the Oswego County Soil and Water Conservation District for the Water Quality Program and Authorize a Contract with the Monroe County Soil and Water Conservation

District

Honorable Legislators:

I recommend that Your Honorable Body accept a grant from the Oswego County Soil and Water Conservation District in the amount of \$97,200 for the period of April 1, 2023 through December 31, 2024 for the Water Quality Program and authorize a contract with the Monroe County Soil and Water Conservation District in an amount not to exceed \$77,600 for the completion of water quality projects for the period of April 1, 2023 through December 31, 2024.

The purpose of this grant is to assist counties that are members of the Finger Lakes-Lake Ontario Watershed Protection Alliance ("FL-LOWPA") in funding programs to improve water quality. Oswego County Soil & Water Conservation District is the sponsor organization for FL-LOWPA, responsible for the administration of this grant. In Monroe County, program components will include planning, education, and implementation of individual projects to improve water quality. The Monroe County Soil and Water Conservation District will utilize a portion of the grant (\$77,600) to provide storm water management consulting and project management services to identify and implement water quality improvement projects such as stream bank erosion and shoreline stabilization in Monroe County and serve as the program manager for the New York State Watercraft Steward Program to control invasive species in Monroe County. A portion of the grant (\$19,600) will be used by Monroe County to undertake water quality programs including the United States Geological Survey Cooperative Agreement for stream monitoring. The County has received this program specific grant for over two decades.

The specific legislative actions required are:

- 1. Authorize the County Executive, or his designee, to accept a \$97,200 grant from, and to execute a contract and any amendments thereto with, the Oswego County Soil and Water Conservation District for the Water Quality Program for the period of April 1, 2023 through December 31, 2024.
- Amend the 2023 operating budget of the Department of Environmental Services by appropriating the sum of \$97,200 into pure waters fund 9307, funds center 8572020100, Pure Waters Industrial Waste.
- Authorize the County Executive, or his designee, to execute a contract, and any amendments thereto, with the Monroe County Soil and Water Conservation District, 145 Paul Road, Building 5, Rochester, New York 14624, for the completion of water quality projects in an amount not to exceed \$77,600 for the period of April 1, 2023 through December 31, 2024.

- 4. Authorize the County Executive to appropriate any subsequent years of the grant awards in accordance with the grant terms, to reappropriate any unencumbered balances during the grant periods according to the grantor requirements, and to make any necessary funding modifications within the grant guidelines to meet contractual commitments.
- 5. Should funding of this program be modified or terminated for any reason, the County Executive is hereby authorized to terminate or modify the program and, where applicable, to terminate or abolish some or all positions funded under such program. Any termination or abolishment of positions shall be in accordance with New York State Civil Service Law and, when applicable, the terms of any labor agreement affecting such positions.

This action is a Type II Action pursuant to 6 NYCRR § 617.5(c)(26) ("routine or continuing agency administration and management, not including new programs or major reordering of priorities that may affect the environment") and (27) ("conducting concurrent environmental, engineering, economic, feasibility and other studies and preliminary planning and budgetary processes necessary to the formulation of a proposal for action, provided those activities do not commit the agency to commence, engage in or approve such action") and is not subject to further review under the State Environmental Quality Review Act.

This grant is 100% funded by the Oswego County Soil and Water Conservation District. No net County support is required in the current Monroe County budget.

The Monroe County Soil and Water Conservation District is a not-for-profit agency, and the records in the Office of the Monroe County Treasury have indicated that it does not owe any delinquent Monroe County property taxes.

I recommend that this matter be referred to the appropriate committee(s) for favorable action by Your Honorable Body.

Adam J. Bello

Monroe County Executive

AJB:db



ATTACHMENTS:

Description File Name

n Referral R23-0131.pdf



Office of the County Executive

Monroe County, New York

Adam J. Bello
County Executive

April 7, 2023

No. 239131

Not to be removed from the Office of the Legislature Of Monroe County

Committee Assignment

ENV. & PUB. WORKS-L

To The Honorable Monroe County Legislature 407 County Office Building Rochester, New York 14614

Subject:

Classification of Action and Determination of Significance Pursuant to the State Environmental

Quality Review Act for the Innovative Field Home Clubhouse, Batting Building, and Site

Upgrades Project

Honorable Legislators:

I recommend that Your Honorable Body determine whether the Innovative Field Home Clubhouse, Batting Building and Site Upgrades Project in the City of Rochester (the "Action") may have a significant adverse impact of the environment pursuant to the State Environmental Quality Review Act ("SEQRA").

The Action has been preliminary classified as an Unlisted action. The SEQRA regulations found at 6 NYCRR Part 617 requires that no agency shall carry out or approve an Action until it has complied with the requirements of SEQRA.

The specific legislative actions required are:

- 1. Determine that the Action is an Unlisted action.
- Make a determination of significance regarding the Action pursuant to 6 NYCRR § 617.7.
- 3. Authorize the County Executive, or his designee, to take such actions to comply with the requirements of the State Environmental Quality Review Act, including without limitation, the execution of documents and the filing, distribution and publication of the documents required under the State Environmental Quality Review Act, and any other actions to implement the intent of this resolution.

This determination will have no impact on the revenues or expenditures of the current Monroe County budget.

I recommend that this matter be referred to the appropriate committee(s) for favorable action by Your Honorable Body.

Adam J. Bello

Monroe County Executive

Short Environmental Assessment Form Part 1 - Project Information

Instructions for Completing

Part 1 – Project Information. The applicant or project sponsor is responsible for the completion of Part 1. Responses become part of the application for approval or funding, are subject to public review, and may be subject to further verification. Complete Part 1 based on information currently available. If additional research or investigation would be needed to fully respond to any item, please answer as thoroughly as possible based on current information.

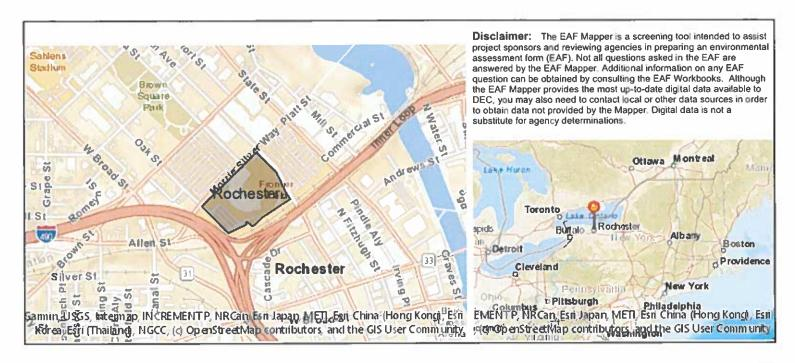
Complete all items in Part 1. You may also provide any additional information which you believe will be needed by or useful to the lead agency; attach additional pages as necessary to supplement any item.

Part 1 - Project and Sponsor Information			
Monroe County Department of Environmental Services			
Name of Action or Project:			
Innovative Field Home Clubhouse, Batting Building, and Site Upgrades Project			
Project Location (describe, and attach a location map):			
One Morrie Silver Way, Rochester, New York, 14608			
Brief Description of Proposed Action:			
See attached Site Plan. MCDES is constructing a new batting building and building additions at Innovative Field to replace the existing batting building that is currently non-compliant with Major Baseball League (MLB) standards and requirements. Also, building additions to the existing stadium are required to improve work and storage conditions. Constructing new batting building and building additions - approximately 11,000 sf.			
Name of Applicant or Sponsor:	Telephone: (585) 753-754	14	
Joseph VanKerkhove, P.E.	E-Mail: josephvankerkhov	ve@monroecounty.gov	
Address:			
50 W. Main St. Suite 7100			
City/PO:	State:	Zip Code:	
Rochester	New York	14614-1228	
 Does the proposed action only involve the legislative adoption of a plan, local administrative rule, or regulation? If Yes, attach a narrative description of the intent of the proposed action and the emay be affected in the municipality and proceed to Part 2. If no, continue to question. Does the proposed action require a permit, approval or funding from any oth 	environmental resources th stion 2.	at NO YES NO YES	
2. Does the proposed action require a permit, approval or funding from any oth If Yes, list agency(s) name and permit or approval:	or government Agency:	V	
a. Total acreage of the site of the proposed action? b. Total acreage to be physically disturbed? c. Total acreage (project site and any contiguous properties) owned or controlled by the applicant or project sponsor?	12 acres 0.25 acres 12 acres		
4. Check all land uses that occur on, are adjoining or near the proposed action: 5. Urban Rural (non-agriculture) Industrial Commercial Forest Agriculture Aquatic Other(Spe		rban)	
Parkland Parkland	·~···		

5.	Is the proposed action,	NO	YES	N/A
	a. A permitted use under the zoning regulations?		√	
	b. Consistent with the adopted comprehensive plan?		V	
	I di		NO	YES
6.	Is the proposed action consistent with the predominant character of the existing built or natural landscape?			V
7.	Is the site of the proposed action located in, or does it adjoin, a state listed Critical Environmental Area?		NO	YES
If Y	'es, identify:		\checkmark	
8.	a. Will the proposed action result in a substantial increase in traffic above present levels?		NO	YES
	b. Are public transportation services available at or near the site of the proposed action?			
	c. Are any pedestrian accommodations or bicycle routes available on or near the site of the proposed action?			V
9.	Does the proposed action meet or exceed the state energy code requirements?		NO	YES
If th	he proposed action will exceed requirements, describe design features and technologies:			V
10.	Will the proposed action connect to an existing public/private water supply?		NO	YES
	If No, describe method for providing potable water:			V
11.	Will the proposed action connect to existing wastewater utilities?	<u> </u>	NO	YES
_	If No, describe method for providing wastewater treatment:	<u> </u>		V
12.	a. Does the project site contain, or is it substantially contiguous to, a building, archaeological site, or district	ct	NO	YES
Coi	ich is listed on the National or State Register of Historic Places, or that has been determined by the mmissioner of the NYS Office of Parks, Recreation and Historic Preservation to be eligible for listing on the te Register of Historic Places?	e		V
	b. Is the project site, or any portion of it, located in or adjacent to an area designated as sensitive for haeological sites on the NY State Historic Preservation Office (SHPO) archaeological site inventory?			V
13.	a. Does any portion of the site of the proposed action, or lands adjoining the proposed action, contain wetlands or other waterbodies regulated by a federal, state or local agency?		NO 🗸	YES
	b. Would the proposed action physically alter, or encroach into, any existing wetland or waterbody?			
IfY	Yes, identify the wetland or waterbody and extent of alterations in square feet or acres:			

14. Identify the typical habitat types that occur on, or are likely to be found on the project site. Check all that apply:		
Shoreline Forest Agricultural/grasslands Early mid-successional		
☐ Wetland ☑ Urban ☐ Suburban		
15. Does the site of the proposed action contain any species of animal, or associated habitats, listed by the State or	NO	YES
Federal government as threatened or endangered? Peregrine Falcon	\Box	$\overline{\mathbf{A}}$
16. Is the project site located in the 100-year flood plan?	NO	YES
16. Is the project site located in the 100-year flood plan:		113
	V	
17. Will the proposed action create storm water discharge, either from point or non-point sources?	NO	YES
If Yes,	\checkmark	
a. Will storm water discharges flow to adjacent properties?	√	
b. Will storm water discharges be directed to established conveyance systems (runoff and storm drains)? If Yes, briefly describe:		✓
11 Tes, offerly describe.		
Stormwater will be directed to RPWD system.		
	210	7750
18. Does the proposed action include construction or other activities that would result in the impoundment of water or other liquids (e.g., retention pond, waste lagoon, dam)?	NO	YES
If Yes, explain the purpose and size of the impoundment:		
	\checkmark	
19. Has the site of the proposed action or an adjoining property been the location of an active or closed solid waste	NO	YES
management facility?	110	T L S
If Yes, describe:		
20.Has the site of the proposed action or an adjoining property been the subject of remediation (ongoing or	NO	YES
completed) for hazardous waste?		
If Yes, describe:		V
Erie Canal Industrial Park site (under the State Superfund Program) was investigated and cleaned up under the voluntary cleanup program site V00099 and V00676		
I CERTIFY THAT THE INFORMATION PROVIDED ABOVE IS TRUE AND ACCURATE TO THE BE MY KNOWLEDGE	ST OF	
Applicant/sponsor/name: Joseph VanKerkhove Date: 3/1/2023		
Signature: Title: Associate Engineer		

EAF Mapper Summary Report



Part 1 / Question 7 [Critical Environmental Area]	No
Part 1 / Question 12a [National or State Register of Historic Places or State Eligible Sites]	Yes
Part 1 / Question 12b [Archeological Sites]	Yes
Part 1 / Question 13a [Wetlands or Other Regulated Waterbodies]	No
Part 1 / Question 15 [Threatened or Endangered Animal]	Yes
Part 1 / Question 15 [Threatened or Endangered Animal - Name]	Peregrine Falcon
Part 1 / Question 16 [100 Year Flood Plain]	No
Part 1 / Question 20 [Remediation Site]	Yes

Ag	gency L	se Oni	y lii appii	cablej
Project:				
Date:				

Short Environmental Assessment Form Part 2 - Impact Assessment

Part 2 is to be completed by the Lead Agency.

Answer all of the following questions in Part 2 using the information contained in Part 1 and other materials submitted by the project sponsor or otherwise available to the reviewer. When answering the questions the reviewer should be guided by the concept "Have my responses been reasonable considering the scale and context of the proposed action?"

		No, or small impact may occur	Moderate to large impact may occur
1.	Will the proposed action create a material conflict with an adopted land use plan or zoning regulations?	✓	
2.	Will the proposed action result in a change in the use or intensity of use of land?	✓	
3.	Will the proposed action impair the character or quality of the existing community?	V	
4.	Will the proposed action have an impact on the environmental characteristics that caused the establishment of a Critical Environmental Area (CEA)?	✓	
5.	Will the proposed action result in an adverse change in the existing level of traffic or affect existing infrastructure for mass transit, biking or walkway?	/	
6.	Will the proposed action cause an increase in the use of energy and it fails to incorporate reasonably available energy conservation or renewable energy opportunities?	V	
7.	Will the proposed action impact existing: a. public / private water supplies?	✓	
	b. public / private wastewater treatment utilities?	✓	
8.	Will the proposed action impair the character or quality of important historic, archaeological, architectural or aesthetic resources?	V	
9.	Will the proposed action result in an adverse change to natural resources (e.g., wetlands, waterbodies, groundwater, air quality, flora and fauna)?	V	
10.	Will the proposed action result in an increase in the potential for erosion, flooding or drainage problems?	✓	
11.	Will the proposed action create a hazard to environmental resources or human health?	V	

Agen	cy Use Only [If applicable]
Project:	
Date:	

Short Environmental Assessment Form Part 3 Determination of Significance

For every question in Part 2 that was answered "moderate to large impact may occur", or if there is a need to explain why a particular element of the proposed action may or will not result in a significant adverse environmental impact, please complete Part 3. Part 3 should, in sufficient detail, identify the impact, including any measures or design elements that have been included by the project sponsor to avoid or reduce impacts. Part 3 should also explain how the lead agency determined that the impact may or will not be significant. Each potential impact should be assessed considering its setting, probability of occurring, duration, irreversibility, geographic scope and magnitude. Also consider the potential for short-term, long-term and cumulative impacts.

Monroe County is undertaking a project at Innovative Field so the Rochester Red Wings baseball team will remain compliant with Major Baseball League Baseball (MLB) standards. The project involves improvements and modifications of facility elements (approximately 11,000 sq.-ft) that include the construction of a new Batting Building, and additions to existing buildings. The proposed work will minimize any ground disturbance since it will be constructed over existing pavement and sidewalk area, and over an existing buried water utility. The relocated utility will be constructed under the pavement of an existing parking lot.

Check this box if you have determined, based on the information and analysis above, and any supporting documentation, that the proposed action may result in one or more potentially large or significant adverse impacts and an environmental impact statement is required.			
Check this box if you have determined, based on the information and analysis above, and any supporting documentatio that the proposed action will not result in any significant adverse environmental impacts.			
Monroe County	3/1/2023		
Name of Lead Agency	Date		
Adam J. Bello			
Print or Type Name of Responsible Officer in Lead Agency	Title of Responsible Officer		
Signature of Responsible Officer in Lead Agency Signature of Preparer (if different from Responsible			



ATTACHMENTS:

Description File Name

n Referral R23-0132.pdf



Office of the County Executive

Monroe County, New York

Adam J. Bello County Executive

April 7, 2023

No. 230132

Not to be removed from the Office of the Legislature Of Monroe County

Committee Assignment

ENV. & PUB. WORKS -L WAYS & MEANS

To The Honorable Monroe County Legislature 407 County Office Building Rochester, New York 14614

Subject:

Authorize a Contract with Steve General Contractor, Inc. for Construction Services for the Innovative Field Home Clubhouse Renovation, Batting Building, and Site Upgrades Project

Honorable Legislators:

I recommend that Your Honorable Body authorize a contract with Steve General Contractor, Inc. in the amount of \$6,765,000 for construction services for the Innovative Field Home Clubhouse Renovation, Batting Building and Site Upgrades Project.

The Rochester Red Wings received notification from Major League Baseball ("MLB") that Innovative Field (formerly Frontier Field) is required to be in full compliance with all new MLB standards by April 1, 2025 or risk losing their approval to conduct baseball at a professional level. Your Honorable Body, through Resolution 453 of 2021, authorized financing in the amount of \$12,000,000 for the MLB Requirements Project. Improvements and modifications of facility elements include stadium security, media facilities, home and visiting club facilities, additional team facilities, playing field features, and maintenance items. These improvements and modifications are being completed in a phased approach. Phase 1 is complete, which involved outfield padding replacements and visitor clubhouse renovations. Phase 2 will involve home clubhouse renovations, construction of a new batting building, and site upgrades (new gate and fencing, parking improvements, and utility work). Phase 2 is scheduled to be complete by August 2024.

The following bids were received on March 16, 2023:

Steve General Contractor, Inc.	\$6,765,000
Holdsworth Klimowski Construction, LLC	\$7,411,000
Javen Construction Co., Inc.	\$7,504,000
LeChase Construction Services, LLC	\$7,974,000

The bids have been reviewed and Steve General Contractor, Inc. has been determined to be the lowest responsible bidder pursuant to General Municipal Law §103

The specific legislative action required is to authorize the County Executive, or his designee, to execute a contract with Steve General Contractor, Inc. in the amount of \$6,765,000 for construction services for the Innovative Field Home Clubhouse Renovation, Batting Building, and Site Upgrades Project, and any amendments necessary to complete the project within the total capital fund(s) appropriation.

Monroe County Legislature April 7, 2023 Page 2

The provisions of the New York State Environmental Quality Review Act shall be complied with prior to Your Honorable Body undertaking, funding, or approving the action requested in this referral.

Funding for this project, consistent with authorized uses, is included in capital fund 2004 and any capital fund(s) created for the same intended purpose. No additional net County support is required in the current Monroe County budget.

The records in the Office of the Monroe County Treasury have indicated that neither Steve General Contractors, Inc., nor its principal officer, David Vasciannie, President, owe any delinquent Monroe County property taxes.

I recommend that this matter be referred to the appropriate committee(s) for favorable action by Your Honorable Body.

Adam J. Bello

Monroe County Executive

AJB:db



ATTACHMENTS:

Description File Name

n Referral R23-0133.pdf



Office of the County Executive

Monroe County, New York

Adam J. Bello
County Executive

April 7, 2023

No. 230133

Not to be removed from the Office of the Legislature Of Monroe County

Committee Assignment

ENV. & PUB. WORKS-L

To The Honorable Monroe County Legislature 407 County Office Building Rochester, New York 14614

Subject: Classification of Action and Determination of Significance Pursuant to the State Environmental Quality Review Act for the Construction of a Synthetic Turf Pitch and Putt Practice Area at Genesee Valley Park

Honorable Legislators:

I recommend that Your Honorable Body determine whether the construction of a Synthetic Turf Pitch and Putt Practice Area may have a significant adverse impact on the environment pursuant to the State Environmental Quality Review Act ("SEQRA").

This project, which includes the construction of an artificial turf, entry-level golf practice area for individuals with increased barriers to accessing the sport of golf, has been preliminarily classified as an Unlisted Action. The SEQRA regulations found at 6 NYCRR Part 617 require that no agency shall carry out or approve an Action until it has complied with the requirements of SEQRA.

The specific legislative actions required are:

- Determine that the construction of this Synthetic Turf Pitch and Putt Practice Area is an Unlisted Action.
- 2. Make a determination of significance regarding construction of this Synthetic Turf Pitch and Putt Practice Area pursuant to 6 NYCRR 617.7.
- 3. Authorize the County Executive, or his designee, to take such actions to comply with the requirements of the State Environmental Quality Review Act, including without limitation, the execution of documents and the filing, distribution and publication of the documents required under the State Environmental Quality Review Act, and any other actions to implement the intent of this resolution.

This designation will have no impact on the revenues or expenditures of the current Monroe County budget.

I recommend that this matter be referred to the appropriate committee(s) for favorable action by Your Honorable Body.

Adam I Bello

Monroe County Executive

Short Environmental Assessment Form Part 1 - Project Information

Instructions for Completing

Part 1 – Project Information. The applicant or project sponsor is responsible for the completion of Part 1. Responses become part of the application for approval or funding, are subject to public review, and may be subject to further verification. Complete Part 1 based on information currently available. If additional research or investigation would be needed to fully respond to any item, please answer as thoroughly as possible based on current information.

Complete all items in Part 1. You may also provide any additional information which you believe will be needed by or useful to the lead agency; attach additional pages as necessary to supplement any item.

Part 1 – Project and Sponsor Information			
Monroe County Parks Synthetic Golf Pitch and Putt Practice Area			
Name of Action or Project:			
Installation of a maximum of 0.5 acre Synthetic Golf Pitch and Putt Practice Area			
Project Location (describe, and attach a location map):			
The Project is Icoated at one site at Genesee Valley Park			
Brief Description of Proposed Action:			
The Project seeks to install a maximum of a 0.5 acre synthetic golf pitch and putt practice are Composed of a synthetic material filled with a silica sand mixture, this would be a water perm maintenance by staff members. This synthetic golf practice area would not require watering divery saturated conditions.	eable practice area which wo	uld require very litt	le
Name of Applicant of Control			
Name of Applicant or Sponsor:	Telephone: 585-753-7279	9	
Monroe County-Robert W. Kiley, Deputy Director	E-Mail: robertklley@mon	roecounty.gov	
Address:			
171 Reservior Rd			
City/PO:	State:	Zip Code:	
Rochester 1. Does the proposed action only involve the legislative adoption of a plan, local	NY	14620	1
 Does the proposed action only involve the legislative adoption of a plan, local administrative rule, or regulation? 	ii iaw, ordinance,	NO	YES
If Yes, attach a narrative description of the intent of the proposed action and the emay be affected in the municipality and proceed to Part 2. If no, continue to ques		at 🗸	
2. Does the proposed action require a permit, approval or funding from any other		NO	YES
If Yes, list agency(s) name and permit or approval: NYS-DEC- Wetland Permitting			V
a. Total acreage of the site of the proposed action? b. Total acreage to be physically disturbed? c. Total acreage (project site and any contiguous properties) owned or controlled by the applicant or project sponsor?	.75 acres .75 acres 718.30 acres		
4. Check all land uses that occur on, are adjoining or near the proposed action:			
☐ Urban ☐ Rural (non-agriculture) ☐ Industrial ☐ Commercial	al 🔲 Residential (subur	rban)	
☐ Forest ☐ Agriculture ☐ Aquatic ☑ Other(Spec	cify): Golf Course		
✓ Parkland			

5.		Is the proposed action,	NO	YES	N/A
		a. A permitted use under the zoning regulations?			V
		b. Consistent with the adopted comprehensive plan?			V
		I de la companya de l		NO	YES
6.		Is the proposed action consistent with the predominant character of the existing built or natural landscape?			V
7.		Is the site of the proposed action located in, or does it adjoin, a state listed Critical Environmental Area?		NO	YES
If	Y	Environmentally Sensitive, by the City of Rochester 1986 es, identify:			V
	_				
8.		a. Will the proposed action result in a substantial increase in traffic above present levels?		NO	YES
		b. Are public transportation services available at or near the site of the proposed action?			H
		c. Are any pedestrian accommodations or bicycle routes available on or near the site of the proposed			
		action?		V	Ш
9.		Does the proposed action meet or exceed the state energy code requirements?		NO	YES
If	th	e proposed action will exceed requirements, describe design features and technologies:			
N/A					
_					
10		Will the proposed action connect to an existing public/private water supply?		NO	YES
		If No, describe method for providing potable water:			
N/A		ii ivo, describe memod for providing polable water.		\checkmark	
-	_		-		
11	•	Will the proposed action connect to existing wastewater utilities?		NO	YES
		If No, describe method for providing wastewater treatment:			
N/A					
10					1/70
		 a. Does the project site contain, or is it substantially contiguous to, a building, archaeological site, or district ch is listed on the National or State Register of Historic Places, or that has been determined by the 	Ĺ	NO	YES
Co	m	nmissioner of the NYS Office of Parks, Recreation and Historic Preservation to be eligible for listing on the			V
36	110	e Register of Historic Places?			
		b. Is the project site, or any portion of it, located in or adjacent to an area designated as sensitive for			$\overline{\mathbf{V}}$
arc	h	aeological sites on the NY State Historic Preservation Office (SHPO) archaeological site inventory?			
13		a. Does any portion of the site of the proposed action, or lands adjoining the proposed action, contain wetlands or other waterbodies regulated by a federal, state or local agency?	-	NO	YES
		wettands or other waterbodies regulated by a federal, state or local agency?		V	
		b. Would the proposed action physically alter, or encroach into, any existing wetland or waterbody?		V	
lf.	Y	es, identify the wetland or waterbody and extent of alterations in square feet or acres:			
-					
_					

14. Identify the typical habitat types that occur on, or are likely to be found on the project site. Check all that apply:		
Shoreline Forest Agricultural/grasslands Early mid-successional		
☐ Wetland ☐ Urban ☑ Suburban		
15. Does the site of the proposed action contain any species of animal, or associated habitats, listed by the State or	NO	YES
Federal government as threatened or endangered?		TES
	V	
16. Is the project site located in the 100-year flood plan?	NO	YES
		V
17. Will the proposed action create storm water discharge, either from point or non-point sources?	NO	YES
If Yes,		
a. Will storm water discharges flow to adjacent properties?		
a. Will storm water discharges flow to adjacent properties?		
b. Will storm water discharges be directed to established conveyance systems (runoff and storm drains)?		V
If Yes, briefly describe:		
Under drains from the future use will be directed to the existing stormsewer system on site.		
18. Does the proposed action include construction or other activities that would result in the impoundment of water	NO	YES
or other liquids (e.g., retention pond, waste lagoon, dam)?		
If Yes, explain the purpose and size of the impoundment:		
	اسا	
19. Has the site of the proposed action or an adjoining property been the location of an active or closed solid waste	NO	YES
management facility?		
If Yes, describe:		
20. Has the site of the proposed action or an adjoining property been the subject of remediation (ongoing or	NO	YES
completed) for hazardous waste?	110	125
If Yes, describe:		
Rochester Fire Academy and Kozel Structural Steel and Fabrication		
	nor on	
I CERTIFY THAT THE INFORMATION PROVIDED ABOVE IS TRUE AND ACCURATE TO THE BI MY KNOWLEDGE	EST OF	
Applicant/sponsor/name: Robert W. Kiley Date: 3/8/2023		
Signature: Title: Deputy Director, Monroe County	Parks	

	YRen	Cy UN	E CHI	fra mbi	pitcapie	
Proje	et:					
Date	=	1000	-	and the same of th		-
Dett	· L					

Short Environmental Assessment Form Part 2 Impact Assessment

Part 2 is to be completed by the Lead Agency.

Answer all of the following questions in Part 2 using the information contained in Part 1 and other materials submitted by the project sponsor or otherwise available to the reviewer. When answering the questions the reviewer should be guided by the concept "Have my responses been reasonable considering the scale and context of the proposed action?"

		No, or small impact may occur	Moderate to large impact may occur
1.	Will the proposed action create a material conflict with an adopted land use plan or zoning regulations?	V	
2.	Will the proposed action result in a change in the use or intensity of use of land?	V	
3.	Will the proposed action impair the character or quality of the existing community?	V	
4.	Will the proposed action have an impact on the environmental characteristics that caused the establishment of a Critical Environmental Area (CEA)?	Z	
5.	Will the proposed action result in an adverse change in the existing level of unfile or affect existing infrastructure for mass treesit, biking or walkway?	V	
6.	Will the proposed action cause an increase in the use of energy and it fails to incorporate reasonably available energy conservation or renewable energy opportunities?	V	
7.	Will the proposed action impact existing: a. public / private water supplies?		
	b. public / private wastewater treatment utilities?	Z	
ō.	wiii the proposed action impair the character or quality of important historic, archaeological, architectural or aesthetic resources?	V	
9.	Will the proposed action result in an adverse change to natural resources (e.g., wetlands, waterbodies, groundwater, air quality, flora and fauna)?	7	
10.	Will the proposed action result in an increase in the potential for erosion, flooding or drainage problems?	V	
11.	Will the proposed action create a hazard to environmental resources or human health?	7	

Agen	cy Use Only [If applicable]
Project:	
Date:	The state of the s

Short Environmental Assessment Form Part 3 Determination of Significance

For every question in Part 2 that was answered "moderate to large impact may occur", or if there is a need to explain why a particular element of the proposed action may or will not result in a significant adverse environmental impact, please complete Part 3. Part 3 should, in sufficient detail, identify the impact, including any measures or design elements that have been included by the project sponsor to avoid or reduce impacts. Part 3 should also explain how the lead agency determined that the impact may or will not be significant. Each potential impact should be assessed considering its setting, probability of occurring, duration, irreversibility, geographic scope and magnitude. Also consider the potential for short-term, long-term and cumulative impacts.

The existing location at Geneses Valley Park is gently graded with well established turf, mowed and maintained as a golf course. This project would see earthen disturbances of less than 0.75 acres, grading and contouring subsoils and then installing the synthetic golf turf stop of that freshly graded material. Erosion and sediment controls will be utilized as needed during construction to ensure that sediment remains on site and erosion is miligated. As such, there is no significant impact to land anticipated.

The Environmental Assessment reports that the Project is located within the 100 foot buffer of NYS-DEC Wetland RH-3. Current wetland delineations of this location do not indicate that wetlands are present, however to ensure coordination with NYS-DEC a wetland delineation has been performed and is currently being reviewed. The intent of the project will only modify the existing mowed and maintained turf areas and not encroach into any regulated areas of Wetland RH-3. As such, there is no significant impact to water anticipated.

The Project is located within the 100 year floodplain of the Genesee River, however as the Project will reconstruct existing porous turfed areas maintained as golf course with a porous synthetic turfed area within the same profile. As there is no change to existing uses, there is no significant impact to flooding anticipated.

In 1986, the City of Rochester designated the area as a critical environmental area, noting that it is a environmentally sensitive area. The NYS-DEC Environmental Resource Mapper was reviewed and no threatened or endanger species were mapped within the project area. As a result, no significant impacts to flora and fauna are anticipated.

There are two remediation sites within 2000 ft of the proposed project, Rochester Fire Academy and Kozel Structural Steel and Fabrication. As the project would not impact these remediation sites, no significant impact is noted.

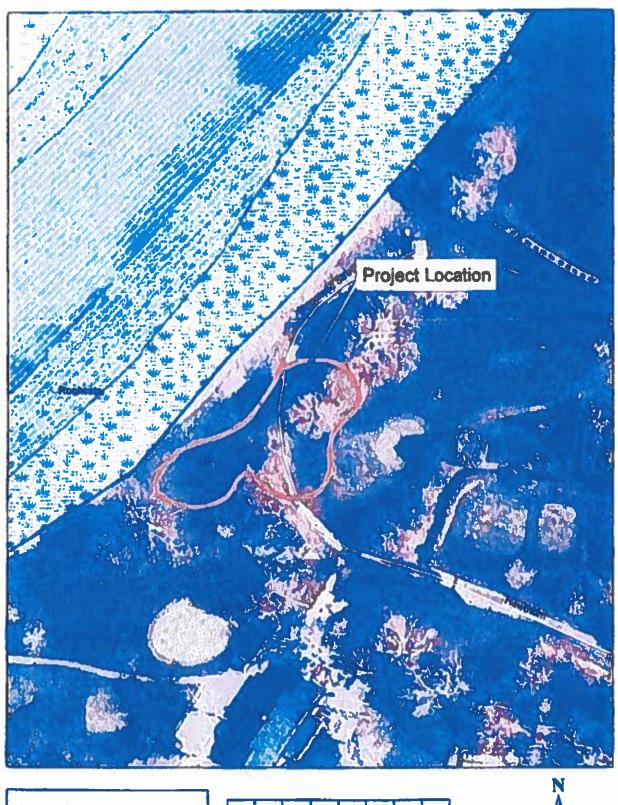
The Project is in keeping with the current uses and aesthetics of the current golf course and thus there is no anticipated impact on aesthetics.

While Genesee Valley Park is an eligible national registrar tocation, the Project is located in an area which the Resource Mapper does not highlight as a sensitive location and further the current and future uses will remain golf course focused. As a result, no eignificant impacts to archaeological resources are anticipated.

environmental impact statement is required.	rmation and analysis above, and any supporting documentation, initially large or significant adverse impacts and an armation and analysis above, and any supporting documentation, adverse environmental impacts.
Monroe County	
Name of Lead Agency	Date
Adem J. Bello	County Executive
Print or Type Name of Responsible Officer in Lead Agency	Title of Responsible Officer
	Robert W. Kiley
Signature of Responsible Officer in Lead Agency	Signature of Preparer (if different from Responsible Officer)

PRINT FORM

Synthetic Golf Location Map












Environmental Assessment Report



Project Name.

Parcel Address. 1000 East River Rd

Rochester 14823

Tex Percei IO # 148.08-1-1.001

Sewer Service SERVICED BY

☑Water Service SERVICED BY

Acreage: 470.8

Owner Name: City Of Rochester Genesee

Latitude: N/A Longitude: N/A

Census Tract: 38 06 TAZ. 3805500000085

Agricultural Oletrict
☐Western Agriculatural District
Eestern Agriculatural District
Soils Type: Ge
C.N. There were
☑ Hydric Soils on Site?
☐Steep Slope
Aguifer on Site
Type: N/A
Aquifer near Site Type: N/A
Streem on Site?
Throughout stream on site?
Name of Stream: N/A
Stream Cleseffication; N/A
☐Within 500' of Barge Censt?
☑ Drainage Beain
Besin Name: Genesce River
☑Adjacent to County Park? Name of Park: Genesee Valley Park
Pedestrian or bitte routes on site? Trail Use: N/A

She within NYS DEC Wetland? Турв: N/A Site within 100' of NYSDEC Wetland? Type: ☐Federal Watland Type: N/A ☑ 100 Year Floodplain **☑**500 Year Floodplein Floodway ☐Coastal Erosion Area ☑CEA on site? **CEA Name:** Not named Basis for Designation: Environmentally sensitive Rochester, City of Designating Agency: 0 14 00 Cate of Contgration: ☑CEA on site? CEA Name: Not named Basis for Designation: Environmentally sensitive Rochester, City of Designating Agency: Date of Designation: 1.14.88 □CEA adjacent to site? CEA Name: N/A Basis for Designation: NA Designating Agency N/A

MIFA

RH-3

Date of Designation:

☐ Woodlot within site?	
☐ Hazardous Waste Site on site?	
le it a Remediation Site?	
Name of Hazardous Waste Site: N/A	
Type of waste on site: N/A	
Site adjacent to Hazardous Waste Site?	
Name of Hazardous Waste Site: N/A	
Type of waste on site: N/A	
Manimu conni di Memediziron dest	
Site Name: Rochester Fire Academy	
Type of waste on site: See NYSDEC Website	
✓Within 2000f of Remediation Site?	
Site Name: Kozel Structural Steel & Fabrication	
The distant as the first the 11 to 12 to 1	
□ National Historic Area on site?	
Name of Site: N/A	
☐Netional Historic Area edjacent to site?	
Name of Site: N/A	
☐Natural Community on alle?	
Name of Community: N/A	
Sits within airport boundary?	
☑Site within one mile of sirport?	

North Mittill 2646tt tuties of subout.
Site within RPZ7
Site within Noise Impact Ares?
Fire District Name: City of Rochester
EMS Service Area: American Medical Response
Police Service Area: Rochester Police Department
School Disrict: ROCHESTER
Within 500' of Municipal Boundary? Municipality: N/
NYS Haritage Area: West Erie Canal Corridor

The property of the property o

