

MONROE COUNTY

Environment and Public Works Committee

September 25, 2023 5:15 PM

AGENDA

- A. <u>ROLL CALL</u>
- B. <u>PUBLIC FORUM</u>
- C. <u>APPROVAL OF MINUTES</u>

August 21, 2023

D. <u>NEW BUSINESS</u>

23-0278

Classification of Action and Determination of Significance Pursuant to the State Environmental Quality Review Act for the Acquisition of Easements for the Parrish Road Drainage Improvement Project in the Town of Mendon - County Executive Adam J. Bello

23-0280

Classification of Action and Determination of Significance Pursuant to the State Environmental Quality Review Act for the Acquisition of Permanent Easements for the Calkins Road Traffic Signal at Calkins Road and 745 Calkins Road in the Town of Henrietta - County Executive Adam J. Bello

23-0282

Classification of Action and Determination of Significance Pursuant to the State Environmental Quality Review Act for the Acquisition of Easements and Abandonment and Transfer of Surplus North Hamlin Road Right-of-Way for the North Hamlin road Bridget Project in the Town of Hamlin - County Executive Adam J. Bello

23-0301

Authorize a Contract with Hadley Exhibits, Inc. for the Creation of the Frederick Douglass Legacy Commemoration Project at the Frederick Douglass-Greater Rochester International Airport - As a Matter of Importance - County Executive Adam J. Bello

E. OTHER MATTERS

F. <u>ADJOURNMENT</u>

The next meeting of the Environment & Public Works Committee will be held on October 23, 2023 at 5:15 p.m



ATTACHMENTS:

Description File Name

D August 21, 8.21.23_EPW_Draft_Minutes.pdf

Summary of Minutes

ENVIRONMENT & PUBLIC WORKS COMMITTEE

August 21, 2023

5:15 p.m.

Chairman Johns called the meeting to order at 5:15 p.m.

MEMBERS PRESENT:	Mark Johns (Chair), Sean McCabe (Vice-Chair), Tracy DiFlorio, George Hebert, Susan Hughes-Smith (RMM), Howard Maffucci, Albert Blankley
OTHER LEGISLATORS PRESENT:	Steve Brew
<u>ADMINISTRATION PRESENT</u> :	Adrienne Green (Legislative Liaison), Jeff McCann (Deputy County Executive), Michael Garland (Director, DES) Robert Franklin (CFO), John Bringewatt (County Attorney), Laura Smith (Chief Deputy County Attorney), Clem Chung (Climate Deputy Director, DES), Sean Murphy (DES)
PUBLIC FORUM:	There were no speakers.
APPROVAL OF MINUTES:	The minutes of July 24, 2023 were approved as submitted.

NEW BUSINESS:

23-0263 - <u>Classification of Action and Determination of Significance Pursuant to the State</u> Environmental Quality Review Act for Designation to Serve as Lead Agency, the Sale of <u>County Owned Property Located Along Crittenden Road in the Town of Brighton, State</u> <u>of New York</u> - County Executive Adam J. Bello

<u>MOVED</u> by Legislator McCabe, <u>SECONDED</u> by Legislator DiFlorio. <u>ADOPTED</u>: 7-0

23-0265 - <u>Acceptance of a Municipal Waste Reduction and Recycling Grant-In-Aid from the New</u> <u>York State Department of Environmental Conservation for a Municipal Waste Reduction</u> <u>and/or Recycling Project</u> - County Executive Adam J. Bello

<u>MOVED</u> by Legislator DiFlorio, <u>SECONDED</u> by Legislator Hebert. <u>ADOPTED</u>: 7-0

23-0266 - <u>Acceptance of Two Grants from the New York State Department of Environmental</u> <u>Conservation for Climate Smart Communities for the Climate Vulnerability Assessment</u> <u>and Climate Adaptation Plan</u> – County Executive Adam J. Bello

<u>MOVED</u> by Legislator Hebert, <u>SECONDED</u> by Legislator McCabe. <u>ADOPTED</u>: 7-0

23-0268 - <u>Amend the 2023-2028 Capital Improvement Program and the 2023 Capital Budget to Add</u> <u>a Project Entitled "CDC Annex - Mod B Renovation" and Authorize Financing for the</u> <u>Project</u> – County Executive Adam J. Bello

<u>MOVED</u> by Legislator McCabe, <u>SECONDED</u> by Legislator DiFlorio. <u>ADOPTED</u>: 7-0

OTHER MATTERS

ADJOURNMENT:

There being no other matters, Chairman Johns adjourned the meeting at 5:55p.m.

The next meeting of the Environment and Public Works Committee will be **Monday, September 25, 2023 at 5:15 P.M.**

Respectfully Submitted, Frank Keophetlasy Deputy Clerk of the Legislature



ATTACHMENTS: Description File Name Referral R23-0278.pdf

Monroe County Legislature - September 25, 2023

Office of the County Executive

Monroe County, New York



Adam J. Bello County Executive

	September 8, 2023	OFFICIAL FILE COPY No. 230278 Not to be removed from the Office of the Legislature Of Monroe County Committee Assignment ENV. & PUB. WORKS -L
--	-------------------	--

To The Honorable Monroe County Legislature 407 County Office Building Rochester, New York 14614

Subject: Classification of Action and Determination of Significance Pursuant to the State Environmental Quality Review Act for the Acquisition of Easements for the Parrish Road Drainage Improvement Project in the Town of Mendon

Honorable Legislators:

I recommend that Your Honorable Body determine whether the acquisition of the following easements for the Parrish Road Drainage Improvement Project in the Town of Mendon may have a significant adverse impact on the environment pursuant to the State Environmental Quality Review Act ("SEQRA"):

Parcel	Owner	Amount
Map 3	Charles F. Gruschow	
Parcel 1 PE 486 sf	Glory Ann Gruschow	\$700
Parcel 2 TE 9,942 sf	63 Parrish Road	\$800
T.A. # 230.01-1-25	Honeoye Falls, NY 14472	
Town of Mendon		

The acquisition of easements for the Parrish Road Drainage Improvement Project in the Town of Mendon, New York has been preliminarily classified as an Unlisted action. The SEQRA regulations found at 6 NYCRR Part 617 requires that no agency shall carry out or approve an Action until it has complied with the requirements of SEQRA.

The specific legislative actions required are:

1. Determine that the acquisition of easements for the Parrish Road Drainage Improvement Project in the Town of Mendon is an Unlisted Action.

- 2. Make a determination of significance regarding the acquisition of easements for the Parrish Road Drainage Improvement Project in the Town of Mendon pursuant to 6 NYCRR § 617.7.
- 3. Authorize the County Executive, or his designee, to take such actions to comply with the requirements of the State Environmental Quality Review Act, including without limitation, the execution of documents and the filing, distribution and publication of the documents required under the State Environmental Quality Review Act, and any other actions to implement the intent of this resolution.

This designation will have no impact on the revenues or expenditures of the current Monroe County budget.

I recommend that this matter be referred to the appropriate committee(s) for favorable action by Your Honorable Body.

Sincerel Adam J. Bello

Adam J. Bello Monroe County Executive

AJB:db

Short Environmental Assessment Form Part 1 - Project Information

Instructions for Completing

Part 1 – Project Information. The applicant or project sponsor is responsible for the completion of Part 1. Responses become part of the application for approval or funding, are subject to public review, and may be subject to further verification. Complete Part 1 based on information currently available. If additional research or investigation would be needed to fully respond to any item, please answer as thoroughly as possible based on current information.

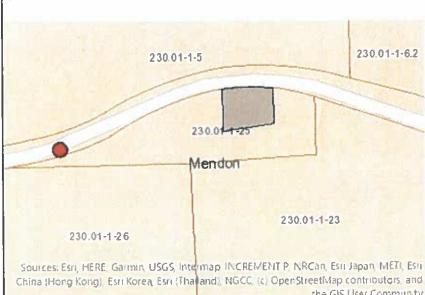
Complete all items in Part 1. You may also provide any additional information which you believe will be needed by or useful to the lead agency; attach additional pages as necessary to supplement any item.

Part 1 - Project and Sponsor Information					
Name of Action or Project:					
Parrish Road Easements related to drainage Improvem					
Project Location (describe, and attach a location	map):				
63 Parrish Road					
Brief Description of Proposed Action:					
Acquisition of two easements related to the Parrish Roa part of road maintenance that includes raising deck help	d Drainage Improvements Proj	ect. Two easements totaling ler the culvert carrying Parris	10,428 square h Road.	feet are pro	posed as
part or toad maintenance that includes raising deck heig	ght and though g drainage and	of the outvolt outlying to the			
Name of Applicant or Sponsor:		Telephone: 585-7	53-2032		
Monroe County		E-Mail: Patrick T.	Gooch		
Address:					
39 W Main Street					
City/PO: Rochester		State: NY	Zip (14614		
1. Does the proposed action only involve the	egislative adoption of a pla	n, local law, ordinance,	<u> </u>	NO	YES
administrative rule, or regulation?					
If Yes, attach a narrative description of the inter may be affected in the municipality and proceed	nt of the proposed action an I to Part 2. If no, continue to	d the environmental resount of question 2.	irces that		
2. Does the proposed action require a permit,	approval or funding from a	ny other government Age	ncy?	NO	YES
If Yes, list agency(s) name and permit or appro-	val:				
3. a. Total acreage of the site of the proposed	action?	0.239 acres		1	I
b. Total acreage to be physically disturbed	?	0.011 acres			
c. Total acreage (project site and any contiguous properties) owned or controlled by the applicant or project sponsor? 0.239 acres					
4. Check all land uses that occur on, are adjoining or near the proposed action:					
5. Urban 🗌 Rural (non-agriculture)	🔲 Industrial 🔲 Con	nmercial 🚺 Residentia	l (suburban)		
Forest Agriculture	Aquatic Dth	er(Specify):			
Parkland					

. Is the proposed action,	NO	YES	N/A
a. A permitted use under the zoning regulations?			\checkmark
b. Consistent with the adopted comprehensive plan?			\checkmark
5. Is the proposed action consistent with the predominant character of the existing built or natural landscape	?	NO	YES
		$\mathbf{\nabla}$	
7. Is the site of the proposed action located in, or does it adjoin, a state listed Critical Environmental Area?		NO	YES
f Yes, identify:		\checkmark	
		NO	YES
3. a. Will the proposed action result in a substantial increase in traffic above present levels?			
b. Are public transportation services available at or near the site of the proposed action?			
c. Are any pedestrian accommodations or bicycle routes available on or near the site of the proposed action?		$\mathbf{\overline{\mathbf{A}}}$	
Does the proposed action meet or exceed the state energy code requirements?		NO	YES
If the proposed action will exceed requirements, describe design features and technologies:			
10. Will the proposed action connect to an existing public/private water supply?		NO	YES
If No, describe method for providing potable water:		\checkmark	
11. Will the proposed action connect to existing wastewater utilities?		NO	YES
If No, describe method for providing wastewater treatment:		\checkmark	
12. a. Does the project site contain, or is it substantially contiguous to, a building, archaeological site, or distr	ict	NO	YES
which is listed on the National or State Register of Historic Places, or that has been determined by the Commissioner of the NYS Office of Parks, Recreation and Historic Preservation to be eligible for listing on the	ie		
b. Is the project site, or any portion of it, located in or adjacent to an area designated as sensitive for archaeological sites on the NY State Historic Preservation Office (SHPO) archaeological site inventory?			
State Register of Historic Places? b. Is the project site, or any portion of it, located in or adjacent to an area designated as sensitive for		N0	YE
 State Register of Historic Places? b. Is the project site, or any portion of it, located in or adjacent to an area designated as sensitive for archaeological sites on the NY State Historic Preservation Office (SHPO) archaeological site inventory? 13. a. Does any portion of the site of the proposed action, or lands adjoining the proposed action, contain 			
 State Register of Historic Places? b. Is the project site, or any portion of it, located in or adjacent to an area designated as sensitive for archaeological sites on the NY State Historic Preservation Office (SHPO) archaeological site inventory? 13. a. Does any portion of the site of the proposed action, or lands adjoining the proposed action, contain wetlands or other waterbodies regulated by a federal, state or local agency? 			+

14. Identify the typical habitat types that occur on, or are likely to be found on the project site. Check all that apply:		
Shoreline Forest Agricultural/grasslands Early mid-successional		
Wetland 🗌 Urban 🗹 Suburban		
15. Does the site of the proposed action contain any species of animal, or associated habitats, listed by the State or	NO	YES
Federal government as threatened or endangered?		
16. Is the project site located in the 100-year flood plan?	NO	YES
17. Will the proposed action create storm water discharge, either from point or non-point sources? If Yes,	NO	YES
a. Will storm water discharges flow to adjacent properties?		
b. Will storm water discharges be directed to established conveyance systems (runoff and storm drains)?		
If Yes, briefly describe:		
18. Does the proposed action include construction or other activities that would result in the impoundment of water	NO	YES
or other liquids (e.g., retention pond, waste lagoon, dam)?		TLU
If Yes, explain the purpose and size of the impoundment:		
19. Has the site of the proposed action or an adjoining property been the location of an active or closed solid waste management facility?	NO	YES
If Yes, describe:		
20.Has the site of the proposed action or an adjoining property been the subject of remediation (ongoing or	NO	YES
completed) for hazardous waste? If Yes, describe:		
	ECT OF	<u> </u>
I CERTIFY THAT THE INFORMATION PROVIDED ABOVE IS TRUE AND ACCURATE TO THE B MY KNOWLEDGE	ESI UP	¢
Applicant/sponsor/name: Amy Grande Date: 2023.09.0)5	
Signature: May Mande		

EAF Mapper Summary Report



Disclaimer: The EAF Mapper is a screening tool intended to assist project sponsors and reviewing agencies in preparing tool intended to assist assessment form (EAF). Not all questions asked in the EAF are answered by the EAF Mapper. Additional information on any EAF question can be obtained by consulting the EAF Workbooks. Although the EAF Mapper provides the most up-to-date digital data available to DEFENDED to the provides the most up-to-date digital data available to DEFENDED. DEC, you may also need to contact local or other data sources in order to obtain data not provided by the Mapper. Digital data is not a substitute for agency determinations.



the GIS User Community

Part 1 / Question 7 [Critical Environmental Area]	No
Part 1 / Question 12a [National or State Register of Historic Places or State Eligible Sites]	No
Part 1 / Question 12b [Archeological Sites]	No
Part 1 / Question 13a [Wetlands or Other Regulated Waterbodies]	Yes - Digital mapping information on local and federal wetlands and waterbodies is known to be incomplete. Refer to EAF Workbook.
Part 1 / Question 15 [Threatened or Endangered Animal]	No
Part 1 / Question 16 [100 Year Flood Plain]	No
Part 1 / Question 20 [Remediation Site]	No

Agency Use Only [If applicable]

Project: Parrish Rd.

Date: 2023.07.31

3.07.31

Short Environmental Assessment Form Part 2 - Impact Assessment

Part 2 is to be completed by the Lead Agency.

Answer all of the following questions in Part 2 using the information contained in Part 1 and other materials submitted by the project sponsor or otherwise available to the reviewer. When answering the questions the reviewer should be guided by the concept "Have my responses been reasonable considering the scale and context of the proposed action?"

		No, or small impact may occur	Moderate to large impact may occur
1.	Will the proposed action create a material conflict with an adopted land use plan or zoning regulations?	\checkmark	
2.	Will the proposed action result in a change in the use or intensity of use of land?		
3.	Will the proposed action impair the character or quality of the existing community?		
4.	Will the proposed action have an impact on the environmental characteristics that caused the establishment of a Critical Environmental Area (CEA)?		
5.	Will the proposed action result in an adverse change in the existing level of traffic or affect existing infrastructure for mass transit, biking or walkway?		
6.	Will the proposed action cause an increase in the use of energy and it fails to incorporate reasonably available energy conservation or renewable energy opportunities?		
7.	Will the proposed action impact existing: a. public / private water supplies?		
	b. public / private wastewater treatment utilities?		
8.	Will the proposed action impair the character or quality of important historic, archaeological, architectural or aesthetic resources?		
9.	Will the proposed action result in an adverse change to natural resources (e.g., wetlands, waterbodies, groundwater, air quality, flora and fauna)?		
10.	Will the proposed action result in an increase in the potential for erosion, flooding or drainage problems?		
11.	Will the proposed action create a hazard to environmental resources or human health?		

U J	1	1 .	 ,
	Parrish	Rd	
Date:	2023.07	7.31	

Short Environmental Assessment Form Part 3 Determination of Significance

For every question in Part 2 that was answered "moderate to large impact may occur", or if there is a need to explain why a particular element of the proposed action may or will not result in a significant adverse environmental impact, please complete Part 3. Part 3 should, in sufficient detail, identify the impact, including any measures or design elements that have been included by the project sponsor to avoid or reduce impacts. Part 3 should also explain how the lead agency determined that the impact may or will not be significant. Each potential impact should be assessed considering its setting, probability of occurring, duration, irreversibility, geographic scope and magnitude. Also consider the potential for short-term, long-term and cumulative impacts.

The only impacts determined on Part 1 of the EAF indicates that the site is on or near wetlands. The proposed action includes work in or on the banks of the unnamed stream (NHD:846-136) which is classified as a class "C" Stream, no other wetlands are present on site. Although, a class C stream is not classified as a protected stream under the Protection of Water Program, Monroe County has started a consultation with the NYS DEC to determine appropriate regulations and work to be performed and will work within all necessary regulations. Accordingly, no or small impacts will occur as all work will be within permitted regulations. No other impacts have been identified.

Accordingly, this proposed action will not result in any significant adverse environmental impacts.

	Name of Lead Agency Date
Mor	iroe County
✓	Check this box if you have determined, based on the information and analysis above, and any supporting documentation, that the proposed action will not result in any significant adverse environmental impacts.
	environmental impact statement is required.
	that the proposed action may result in one or more potentially large or significant adverse impacts and an
	Check this box if you have determined, based on the information and analysis above, and any supporting documentation,

Adam J. Bello

ł

Print or Type Name of Responsible Officer in Lead Agency

Signature of Responsible Officer in Lead Agency

County Executive Responsible Officer

Signature of Preparer (if different from Responsible Officer)



ATTACHMENTS: Description File Name Referral R23-0280.pdf

Monroe County Legislature - September 25, 2023


Office of the County Executive

Monroe County, New York

September 8, 2023



Adam J. Bello County Executive



To The Honorable Monroe County Legislature 407 County Office Building Rochester, New York 14614

Subject: Classification of Action and Determination of Significance Pursuant to the State Environmental Quality Review Act for the Acquisition of Permanent Easements for the Calkins Road Traffic Signal at Calkins Road and 745 Calkins Road in the Town of Henrietta

Honorable Legislators:

I recommend that Your Honorable Body determine whether the acquisition of the following permanent easements for the Calkins Road Traffic Signal at Calkins Road and 745 Calkins Road in the Town of Henrietta may have a significant adverse impact on the environment pursuant to the State Environmental Quality Review Act ("SEQRA"):

Parcel	Owner	Amount
Map 53 Parcel 1 PE 848 SF	2695 Commercial LLC 7 Van Auker St	\$1
T.A. #176.05-1-59.22 Town of Henrietta	Rochester, NY 14608	
Map 54	Wegmans Food Markets Inc	
Parcel 1 PE 437 SF	PO Box 24470	\$1
T.A. # 176.06-1-75.001 Town of Henrietta	Rochester, NY 14624	
Town of Hennetta		

Acquisition of permanent easements for the Calkins Road Traffic Signal at Calkins Road & 745 Calkins Road in the Town of Henrietta has been preliminarily classified as an Unlisted action. The SEQRA regulations found at 6 NYCRR Part 617 requires that no agency shall carry out or approve an Action until it has complied with the requirements of SEQRA.

Monroe County Legislature September 8, 2023 Page 2

The specific legislative actions required are:

- 1. Determine that the acquisition of permanent easements for the Calkins Road Traffic Signal at Calkins Road and 745 Calkins Road in the Town of Henrietta is an Unlisted Action.
- 2. Make a determination of significance regarding the acquisition of permanent easements for the Calkins Road Traffic Signal at Calkins Road and 745 Calkins Road in the Town of Henrietta pursuant to 6 NYCRR § 617.7.
- 3. Authorize the County Executive, or his designee, to take such actions to comply with the requirements of the State Environmental Quality Review Act, including without limitation, the execution of documents and the filing, distribution and publication of the documents required under the State Environmental Quality Review Act, and any other actions to implement the intent of this resolution

This designation will have no impact on the revenues or expenditures of the current Monroe County budget.

I recommend that this matter be referred to the appropriate committee(s) for favorable action by Your Honorable Body.

Adam J. Bello Monroe County Executive

AJB:db

Short Environmental Assessment Form Part 1 - Project Information

Instructions for Completing

Part 1 – Project Information. The applicant or project sponsor is responsible for the completion of Part 1. Responses become part of the application for approval or funding, are subject to public review, and may be subject to further verification. Complete Part 1 based on information currently available. If additional research or investigation would be needed to fully respond to any item, please answer as thoroughly as possible based on current information.

Complete all items in Part 1. You may also provide any additional information which you believe will be needed by or useful to the lead agency; attach additional pages as necessary to supplement any item.

Part 1 – Project and Sponsor Information					
Name of Action or Project:					
Traffic Signal #225 Permanent Easements					
Project Location (describe, and attach a location map):					
745 Calkins Road and Fair Street					
Brief Description of Proposed Action:					
Authorize the acquisition of Permanent Easements for the Calkins Road Traffic Signal at 745 Calkins Road in the Town of Henrietta.					
Name of Applicant or Sponsor:	Telephone: 585-753-2023	3			
Monroe County	E-Mail: PatrickGooch@m	nonroecoun	ty.gov		
Address:					
39 West Main Street					
City/PO: Rochester	State: NY	Zip Cod 14614	e:		
1. Does the proposed action only involve the legislative adoption of a plan, local	al law, ordinance,		NO	YES	
administrative rule, or regulation? If Yes, attach a narrative description of the intent of the proposed action and the of may be affected in the municipality and proceed to Part 2. If no, continue to quest		iat	\checkmark		
2. Does the proposed action require a permit, approval or funding from any oth	er government Agency?		NO	YES	
If Yes, list agency(s) name and permit or approval:			\checkmark		
3. a. Total acreage of the site of the proposed action? 23.56 acres b. Total acreage to be physically disturbed? 0.029 acres c. Total acreage (project site and any contiguous properties) owned or controlled by the applicant or project sponsor? 23.56 acres					
4. Check all land uses that occur on, are adjoining or near the proposed action:					
5. 🔲 Urban 🔲 Rural (non-agriculture) 🔲 Industrial 🖌 Commerce	ial 🔽 Residential (subu	rban)			
Forest Agriculture Aquatic Other(Spe	cify):				
Parkland					

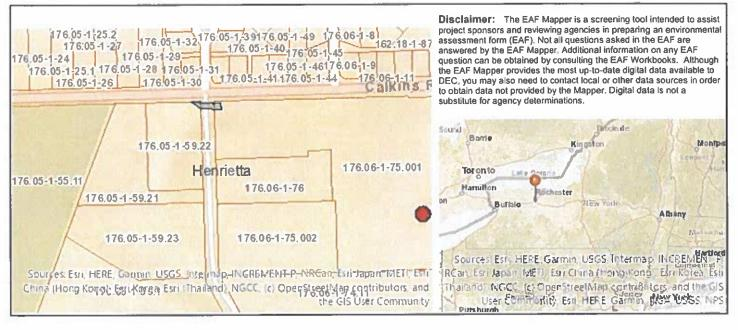
5. Is the proposed action,	NO	YES	N/A
a. A permitted use under the zoning regulations?			
b. Consistent with the adopted comprehensive plan?			\checkmark
The tensor of the existing purity with the production of the existing built or natural landscape?	,	NO	YES
5. Is the proposed action consistent with the predominant character of the existing built or natural landscape?			
7. Is the site of the proposed action located in, or does it adjoin, a state listed Critical Environmental Area?		NO	YES
f Yes, identify:	-		
		NO	YES
3. a. Will the proposed action result in a substantial increase in traffic above present levels?			
b. Are public transportation services available at or near the site of the proposed action?			
c. Are any pedestrian accommodations or bicycle routes available on or near the site of the proposed action?			
Does the proposed action meet or exceed the state energy code requirements?		NO	YES
If the proposed action will exceed requirements, describe design features and technologies:			ļ
10. Will the proposed action connect to an existing public/private water supply?		NO	YES
If No, describe method for providing potable water:			
11. Will the proposed action connect to existing wastewater utilities?		NO	YES
If No, describe method for providing wastewater treatment:			
			1.100
12. a. Does the project site contain, or is it substantially contiguous to, a building, archaeological site, or distri which is listed on the National or State Register of Historic Places, or that has been determined by the	let	NO	
Commissioner of the NYS Office of Parks, Recreation and Historic Preservation to be eligible for listing on th State Register of Historic Places?	e		
Blace Register of Fileforie Classes.			
b. Is the project site, or any portion of it, located in or adjacent to an area designated as sensitive for archaeological sites on the NY State Historic Preservation Office (SHPO) archaeological site inventory?			
13. a. Does any portion of the site of the proposed action, or lands adjoining the proposed action, contain		NO	YE
wetlands or other waterbodies regulated by a federal, state or local agency?			
b. Would the proposed action physically alter, or encroach into, any existing wetland or waterbody?			
If Yes, identify the wetland or waterbody and extent of alterations in square feet or acres:		和制度	
		168.8	2 2 2 2 2

14. Identify the typical habitat types that occur on, or are likely to be found on the project site. Check all that apply:		
Shoreline Forest Agricultural/grasslands Early mid-successional		
🗌 Wetland 🔄 Urban 🗹 Suburban		
15. Does the site of the proposed action contain any species of animal, or associated habitats, listed by the State or	NO	YES
Federal government as threatened or endangered?		
16. Is the project site located in the 100-year flood plan?	NO	YES
17. Will the proposed action create storm water discharge, either from point or non-point sources?	NO	YES
If Yes,		
a. Will storm water discharges flow to adjacent properties?		
b. Will storm water discharges be directed to established conveyance systems (runoff and storm drains)?		
If Yes, briefly describe:		
18. Does the proposed action include construction or other activities that would result in the impoundment of water	NO	YES
or other liquids (e.g., retention pond, waste lagoon, dam)? If Yes, explain the purpose and size of the impoundment:		
		$ \Box $
19. Has the site of the proposed action or an adjoining property been the location of an active or closed solid waste	NO	YES
management facility? If Yes, describe:		
20. Has the site of the proposed action or an adjoining property been the subject of remediation (ongoing or	NO	YES
completed) for hazardous waste? If Yes, describe:		
I CERTIFY THAT THE INFORMATION PROVIDED ABOVE IS TRUE AND ACCURATE TO THE BI MY KNOWLEDGE	EST OF	ĩ
Applicant/sponsor/name: Monroe County Date: 2023.09.0	5	
Signature: Mup Maxde	s	



Monroe County Legislature - September 25, 2023

EAF Mapper Summary Report



Part 1 / Question 7 [Critical Environmental Area]	No
Part 1 / Question 12a [National or State Register of Historic Places or State Eligible Sites]	No
Part 1 / Question 12b [Archeological Sites]	Yes
Part 1 / Question 13a [Wetlands or Other Regulated Waterbodies]	No
Part 1 / Question 15 [Threatened or Endangered Animal]	No
Part 1 / Question 16 [100 Year Flood Plain]	No
Part 1 / Question 20 [Remediation Site]	No

Agency Use Only [If applicable]

Project: Traffic Signal #225

Date:

2023.07.24

Short Environmental Assessment Form Part 2 - Impact Assessment

Part 2 is to be completed by the Lead Agency.

Answer all of the following questions in Part 2 using the information contained in Part 1 and other materials submitted by the project sponsor or otherwise available to the reviewer. When answering the questions the reviewer should be guided by the concept "Have my responses been reasonable considering the scale and context of the proposed action?"

		No, or small impact may occur	Moderate to large impact may occur
1.	Will the proposed action create a material conflict with an adopted land use plan or zoning regulations?		
2.	Will the proposed action result in a change in the use or intensity of use of land?	\checkmark	
3.	Will the proposed action impair the character or quality of the existing community?	\checkmark	
4.	Will the proposed action have an impact on the environmental characteristics that caused the establishment of a Critical Environmental Area (CEA)?	\checkmark	
5.	Will the proposed action result in an adverse change in the existing level of traffic or affect existing infrastructure for mass transit, biking or walkway?		
6.	Will the proposed action cause an increase in the use of energy and it fails to incorporate reasonably available energy conservation or renewable energy opportunities?		
7.	Will the proposed action impact existing: a. public / private water supplies?		
	b. public / private wastewater treatment utilities?	\checkmark	
8.	Will the proposed action impair the character or quality of important historic, archaeological, architectural or aesthetic resources?		
9.	Will the proposed action result in an adverse change to natural resources (e.g., wetlands, waterbodies, groundwater, air quality, flora and fauna)?		
10.	Will the proposed action result in an increase in the potential for erosion, flooding or drainage problems?		
11.	Will the proposed action create a hazard to environmental resources or human health?		

PRINT FORM

Agency Use Only [If applicable] Project: Traffic Signal #225 Date: 2023.07.24

Short Environmental Assessment Form Part 3 Determination of Significance

For every question in Part 2 that was answered "moderate to large impact may occur", or if there is a need to explain why a particular element of the proposed action may or will not result in a significant adverse environmental impact, please complete Part 3. Part 3 should, in sufficient detail, identify the impact, including any measures or design elements that have been included by the project sponsor to avoid or reduce impacts. Part 3 should also explain how the lead agency determined that the impact may or will not be significant. Each potential impact should be assessed considering its setting, probability of occurring, duration, irreversibility, geographic scope and magnitude. Also consider the potential for short-term, long-term and cumulative impacts.

The environmental mapper indicates the site is located in or adjacent to an area designated as sensitive for archaeological sites on the State Historic Preservation Office (SHPO) archaeological site inventory. Upon review of the NYS Culturally Resource Information System (CRIS) for archaeologically sensitive areas within the project area it appears archaeologically sensitive areas are adjacent to and not within the permanent easement being acquired. Additionally, the permanent easement is adjacent to the right-of-way of the road and existing commercial development, both of which are previously disturbed areas.

Accordingly, the acquisition of a permanent easement along Calkins Road for traffic signal #225 will not result in any significant adverse environmental impacts.

 Check this box if you have determined, based on the information and analysis above, and any supporting documentation, that the proposed action may result in one or more potentially large or significant adverse impacts and an environmental impact statement is required. Check this box if you have determined, based on the information and analysis above, and any supporting documentation. 							
Check this box if you have determined, based on the information and analysis above, and any supporting documentation, that the proposed action will not result in any significant adverse environmental impacts.							
Monroe County							
Name of Lead Agency	Date						
Adam J. Bello	County Executive						
Print or Type Name of Responsible Officer in Lead Agency	Title of Responsible Officer						
Signature of Responsible Officer in Lead Agency	Signature of Preparer (if different from Responsible Officer)						

PRINT FORM



ATTACHMENTS: Description File Name Referral R23-0282.pdf

Monroe County Legislature - September 25, 2023

Office of the County Executive

Monroe County, New York

September 8, 2023



Adam J. Bello County Executive OFFICIAL FILE COPY No. 230232 Not to be removed from the Office of the Legislature Of Monroe County Committee Assignment ENV. & PUB. WORKS_L

To The Honorable Monroe County Legislature 407 County Office Building Rochester, New York 14614

Subject:

Classification of Action and Determination of Significance Pursuant to the State Environmental Quality Review Act for the Acquisition of Easements and Abandonment and Transfer of Surplus North Hamlin Road Right-of-Way for the North Hamlin Road Bridge Project in the Town of Hamlin

Honorable Legislators:

Town of Hamlin

I recommend that Your Honorable Body determine whether the acquisition of easements and abandonment and transfer of surplus North Hamlin Road right-of-way for the North Hamlin Road Bridge Project in the Town of Hamlin may have a significant adverse impact on the environment pursuant to the State Environmental Quality Review Act ("SEQRA"). This action includes the acquisition of easements and abandonment and transfer of approximately 0.1090 acre of surplus North Hamlin Road right-of-way and the acceptance of 0.290 acre permanent easement and 0.113 temporary easement for highway purposes, described as follows:

Parcel	Offeror	Amount
Map 1 Parcel 1 PE 0.072 Acres Parcel 2 TE 0.013 Acres 2160 North Hamlin Road T.A. # 006.03-2-12.1 Town of Hamlin	James L. Metcalf and Joanne M. Metcalf 2160 North Hamlin Road Hamlin, NY 14464	\$900 \$100
Map 2 Parcel 1 PE 0.218 Acres Parcel 2 TE 0.100 Acres 2274 North Hamlin Road T.A. # 006.03-2-14.11 Town of Hamlin	Christopher T. Sturm and Tracy L. Sturm 2274 North Hamlin Road Hamlin, NY 14464	\$2,600 \$200
Parcel	Grantee	Amount
Abandonment Map 3 Parcel 1 Fee 0.055 Acres 2160 North Hamlin Road T.A. # 006.03-2-12.1	James L. Metcalf and Joanne M. Metcalf 2160 North Hamlin Road Hamlin, NY 14464	\$1

 110 County Office Building • 39 West Main Street • Rochester, New York 14614

 Monroe County gets
 September 253202β4 • www.monroecounty.gov • e-mail: countyexecutive@monroecounty.gov

Monroe County Legislature September 8, 2023 Page 2

Abandonment	Christopher T. Sturm and Tracy L. Sturm
Map 4	2274 North Hamlin Road
Parcel 1 PE 0.540 Acres	Hamlin, New York 14464
T.A. # 006.03-2-14.11	
Town of Hamlin	

The acquisition of easements and abandonment and transfer of surplus North Hamlin Road right-of-way located at the addresses identified above in the Town of Hamlin have been preliminarily classified as an Unlisted Action. The SEQRA regulations found at 6 NYCRR Part 617 requires that no agency shall carry out or approve an Action until it has complied with the requirements of SEQRA.

The specific legislative actions required are:

1. Determine that the acquisition of easements and abandonment and transfer of surplus North Hamlin Road right-of-way located at the above listed addresses in the Town of Hamlin is an Unlisted action.

\$1

- 2. Make a determination of significance regarding the acquisition of easements and abandonment and transfer of surplus North Hamlin Road right-of-way identified above in the Town of Hamlin pursuant to 6 NYCRR 617.7.
- 3. Authorize the County Executive, or his designee, to take such actions to comply with the requirements of the State Environmental Quality Review Act, including without limitation, the execution of documents and the filing, distribution and publication of the documents required under the State Environmental Quality Review Act, and any other actions to implement the intent of this resolution.

This designation will have no impact on the revenues or expenditures of the current Monroe County budget.

I recommend that this matter be referred to the appropriate committee(s) for favorable action by Your Honorable Body.

Adam J. Bello Monroe County Executive

Short Environmental Assessment Form Part 1 - Project Information

Instructions for Completing

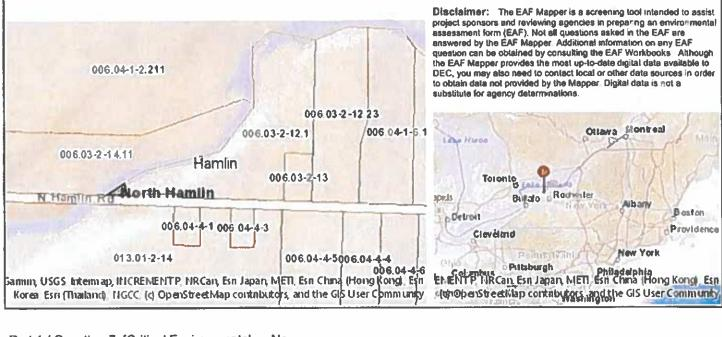
Part 1 – Project Information. The applicant or project sponsor is responsible for the completion of Part 1. Responses become part of the application for approval or funding, are subject to public review, and may be subject to further verification. Complete Part 1 based on information currently available. If additional research or investigation would be needed to fully respond to any item, please answer as thoroughly as possible based on current information.

Complete all items in Part 1. You may also provide any additional information which you believe will be needed by or useful to the lead agency; attach additional pages as necessary to supplement any item.

Part 1 – Project and Sponsor Information		
Name of Action or Project:		
North Hamlin Road Bridge Project		
Project Location (describe, and attach a location map):		
North Hamlin Road In th Town of Hamlin		
Brief Description of Proposed Action:		
Acquisition of interests in real property related to the North Hamlin Road Bridge Project in the will be acquired for 2160 North Hamlin Road and 2274 North Hamlin Road. These easements necessary for construction and maintenance.	Town of Hamlin. Temporary a are part of a bridge improven	nd permanent easements nent project and are
Name of Applicant or Sponsor:	Telephone: 585-753-1233	1
Monroe County E-Mail: amygrande@monroecounty.gov		iroecounty.gov
Address:	in l	
39 West Main St		
City/PO: Rochester	State: NY	Zip Code: 14614
1. Does the proposed action only involve the legislative adoption of a plan, loca	l law, ordinance,	NO YES
administrative rule, or regulation? If Yes, attach a narrative description of the intent of the proposed action and the environmental resources that may be affected in the municipality and proceed to Part 2. If no, continue to question 2.		
2. Does the proposed action require a permit, approval or funding from any other		NO YES
If Yes, list agency(s) name and permit or approval:		
 a. Total acreage of the site of the proposed action? b. Total acreage to be physically disturbed? c. Total acreage (project site and any contiguous properties) owned or controlled by the applicant or project sponsor? 	0.0938 acres O acres O acres	
4. Check all land uses that occur on, are adjoining or near the proposed action:		
5. 🔲 Urban 🦳 Rural (non-agriculture) 🗌 Industrial 🔲 Commerci	al 🔽 Residential (subu	rban)
Forest Z Agriculture Z Aquatic Other(Spe	cify):	

5.	Is the proposed action,		NO	YES	N/A
	a. A permitted use under the zoning regulations?				$\mathbf{\nabla}$
	b. Consistent with the adopted comprehensive plan?				
6.	Is the proposed action consistent with the predominant character of the existing built or natural land	scape?		NO	YES
0.	is the proposed action consistent with the predominant character of the existing out of natural fand.	scape:		\checkmark	
7.	Is the site of the proposed action located in, or does it adjoin, a state listed Critical Environmental A	.rea?		NO	YES
IfY	'es, identify:			\checkmark	
8.	a. Will the proposed action result in a substantial increase in traffic above present levels?			NO	YES
	b. Are public transportation services available at or near the site of the proposed action?				
	c. Are any pedestrian accommodations or bicycle routes available on or near the site of the propo action?	sed			
9.	Does the proposed action meet or exceed the state energy code requirements?			NO	YES
	ne proposed action will exceed requirements, describe design features and technologies:			\checkmark	
10.	Will the proposed action connect to an existing public/private water supply?			NO	YES
	If No, describe method for providing potable water:			V	
11.	Will the proposed action connect to existing wastewater utilities?			NO	YES
	If No, describe method for providing wastewater treatment:				
	a. Does the project site contain, or is it substantially contiguous to, a building, archaeological site, or	r distric	t	NO	YES
Co	ich is listed on the National or State Register of Historic Places, or that has been determined by the mmissioner of the NYS Office of Parks, Recreation and Historic Preservation to be eligible for listing te Register of Historic Places?	; on the			
	b. Is the project site, or any portion of it, located in or adjacent to an area designated as sensitive fo haeological sites on the NY State Historic Preservation Office (SHPO) archaeological site inventory?				
13.	a. Does any portion of the site of the proposed action, or lands adjoining the proposed action, con wetlands or other waterbodies regulated by a federal, state or local agency?	tain		NO	YES
	b. Would the proposed action physically alter, or encroach into, any existing wetland or waterbody	/?			
If Y	(es, identify the wetland or waterbody and extent of alterations in square feet or acres:				

14. Identify the typical habitat types that occur on, or are likely to be found on the project site. Check all that apply:		
Shoreline 🔲 Forest 🗹 Agricultural/grasslands 🗹 Early mid-successional		
Wetland Urban Suburban		
15. Does the site of the proposed action contain any species of animal, or associated habitats, listed by the State or	NO	YES
Federal government as threatened or endangered?		
16. Is the project site located in the 100-year flood plan?	NO	YES
17. Will the proposed action create storm water discharge, either from point or non-point sources?	NO	YES
If Yes,		
a. Will storm water discharges flow to adjacent properties?	$\mathbf{\overline{\mathbf{A}}}$	
b. Will storm water discharges be directed to established conveyance systems (runoff and storm drains)?	$\mathbf{\nabla}$	
If Yes, briefly describe:		e-il.
18. Does the proposed action include construction or other activities that would result in the impoundment of water	NO	YES
or other liquids (e.g., retention pond, waste lagoon, dam)? If Yes, explain the purpose and size of the impoundment:		
It res, explain the purpose and size of the infoundment		
19. Has the site of the proposed action or an adjoining property been the location of an active or closed solid waste	NO	YES
management facility? If Yes, describe:		
		1/20
20.Has the site of the proposed action or an adjoining property been the subject of remediation (ongoing or completed) for hazardous waste?	NO	YES
If Yes, describe:		
I CERTIFY THAT THE INFORMATION PROVIDED ABOVE IS TRUE AND ACCURATE TO THE BE	ST OF	<u>r.</u> 1
MY KNOWLEDGE	1.2	
Applicant/sponsor/name: Monroe County Date: 012	120)
Signature: CARL MAME Title: Director		



Part 1 / Question 7 [Critical Environmental Area]	No
Part 1 / Question 12a [National or State Register of Historic Places or State Eligible Sites]	No
Part 1 / Question 12b [Archeological Sites]	No
Part 1 / Question 13a [Wetlands or Other Regulated Waterbodies]	Yes - Digital mapping information on local and federal wetlands and waterbodies is known to be incomplete. Refer to EAF Workbook.
Part 1 / Question 15 [Threatened or Endangered Animal]	No
Part 1 / Question 16 [100 Year Flood Plain]	Yes
Part 1 / Question 20 [Remediation Site]	No

Monroe County Legislature - September 25, 2023

CAP AL

. .

n. . . .

Short Environmental Assessment Form Part 2 - Impact Assessment

Part 2 is to be completed by the Lead Agency.

Answer all of the following questions in Part 2 using the information contained in Part 1 and other materials submitted by the project sponsor or otherwise available to the reviewer. When answering the questions the reviewer should be guided by the concept "Have my responses been reasonable considering the scale and context of the proposed action?"

		No, or small impact may occur	Moderate to large impact may occur
1.	Will the proposed action create a material conflict with an adopted land use plan or zoning regulations?	\checkmark	
2.	Will the proposed action result in a change in the use or intensity of use of land?		
3.	Will the proposed action impair the character or quality of the existing community?		
4.	Will the proposed action have an impact on the environmental characteristics that caused the establishment of a Critical Environmental Area (CEA)?		
5.	Will the proposed action result in an adverse change in the existing level of traffic or affect existing infrastructure for mass transit, biking or walkway?	\checkmark	
6.	Will the proposed action cause an increase in the use of energy and it fails to incorporate reasonably available energy conservation or renewable energy opportunities?		
7.	Will the proposed action impact existing: a. public / private water supplies?		
	b. public / private wastewater treatment utilities?		
8.	Will the proposed action impair the character or quality of important historic, archaeological, architectural or aesthetic resources?	\checkmark	
9.	Will the proposed action result in an adverse change to natural resources (e.g., wetlands, waterbodies, groundwater, air quality, flora and fauna)?		
10.	Will the proposed action result in an increase in the potential for erosion, flooding or drainage problems?		
11.	Will the proposed action create a hazard to environmental resources or human health?		

Project: North Hamlin Road Brid Date: 2023.09.05

Short Environmental Assessment Form Part 3 Determination of Significance

For every question in Part 2 that was answered "moderate to large impact may occur", or if there is a need to explain why a particular element of the proposed action may or will not result in a significant adverse environmental impact, please complete Part 3. Part 3 should, in sufficient detail, identify the impact, including any measures or design elements that have been included by the project sponsor to avoid or reduce impacts. Part 3 should also explain how the lead agency determined that the impact may or will not be significant. Each potential impact should be assessed considering its setting, probability of occurring, duration, irreversibility, geographic scope and magnitude. Also consider the potential for short-term, long-term and cumulative impacts.

Part 1 of the EAF indicates the site contains or is near a 100 Year Flood Plan and Wetlands. The culvert that is the subject of this action runs over Sandy Creek, which is classified as a wetland. No other wetlands are indicated by the EAF Mapper or State and Federal Records.

The action is for the acquisition of easements, rehabilitation or reconstruction of existing culverts. Replacement, rehabilitation, and reconstruction of existing structures are generally Type II Actions that have no significant adverse impacts on the environment. The acquisition of interests is limited to easements, temporary and permanent, for bridge improvements and future maintenance. This action is generally a Type II action and all changes or disturbance will be temporary or subject to permitting authorities such as the NYS Department of Environmental Conservation. Any bridge improvement work will be subject to all permit regulations and limitations as applicable for this site. Acquisition of easements are limited to bridge improvements and maintenance and will not result in any significant adverse environmental impacts.

 that the proposed action may result in one or more period environmental impact statement is required. Check this box if you have determined, based on the in 	formation and analysis above, and any supporting documentation,	
that the proposed action will not result in any significant adverse environmental impacts.		
Monroe County		
Name of Lead Agency	Date	
Adam J. Bello		
ridani o. Bono	County Executive	

Signature of Responsible Officer in Lead Agency

Signature of Preparer (if different from Responsible Officer)

PRINT FORM



ATTACHMENTS: Description File Name Referral R23-0301.pdf

Monroe County Legislature - September 25, 2023

Office of the County Executive

Monroe County, New York



Adam J. Bello County Executive

September 19, 2023

	OFFICIAL FILE COPY
	No. 230301
	Not to be removed from the
	Office of the
	Legislature Of
3	Monroe Gounty
5	Coramittee Assignment
	ENV. & PUB. WORKS -L
	WAYS & MEANS

To The Honorable Monroe County Legislature 407 County Office Building Rochester, New York 14614

Subject:

Authorize a Contract with Hadley Exhibits, Inc. for the Creation of the Frederick Douglass Legacy Commemoration Project at the Frederick Douglass-Greater Rochester International Airport

Honorable Legislators:

I recommend that Your Honorable Body authorize a contract with Hadley Exhibits, Inc. in a total amount not to exceed \$800,000 for the creation of the Frederick Douglass Legacy Commemoration Project at the Frederick Douglass-Greater Rochester International Airport.

This project will include the creation of an immersive display/exhibit that includes multimedia components, displays, and related materials in accordance with the Frederick Douglass Legacy Initiative that will be located in the Viewing Area in the upper level non-secured area of the Airport Terminal.

The current Airport observation deck will be transformed into a state-of-the-art visitor experience to introduce Airport users to Frederick Douglass and the Rochester community that he called home. Historical documents and artifacts, various forms of art and technology will combine to create engaging participatory educational experiences for visitors of all ages, backgrounds, and abilities.

A Request for Qualifications was issued for this contract and Hadley Exhibits, Inc. was the successful respondent.

This project will be funded 100% by the New York State 2022 Upstate Economic Development and Revitalization Program Grant.

The specific legislative action required is to authorize the County Executive, or his designee, to execute a contract with Hadley Exhibits, Inc., 1700 Elmwood Avenue, Buffalo, New York 14207, for the creation of the Frederick Douglass Legacy Commemoration Project at the Frederick Douglass-Greater Rochester International Airport in an amount not to exceed \$800,000, along with any amendments necessary to complete the project within the total capital fund(s) appropriation.

Monroe County Legislature September 19, 2023 Page 2

This action is a Type II action pursuant to 6 NYCRR §617.5(c)(2) ("replacement, rehabilitation or reconstruction of a structure or facility, in kind, on the same site, including upgrading buildings to meet building, energy, or fire codes unless such action meets or exceeds any of the thresholds in section 617.4 of this Part;") and is not subject to further review under the State Environmental Quality Review Act.

Funding for this contract, consistent with authorized uses, is included in capital fund 2051 and any capital fund(s) created for the same intended purpose. No net County support is required in the current Monroe County budget.

The records in the Office of the Monroe County Treasury have indicated that neither Hadley Exhibits, Inc., nor its principal officer, Theodore K. Johnson, President and Owner, owe any delinquent Monroe County property taxes.

I recommend that this matter be referred to the appropriate committee(s) for favorable action by Your Honorable Body.

Adam J. Bello

Adam J. Bello Monroe County Executive