

MONROE COUNTY LEGISLATURE

September 12, 2023 6:00 PM

AGENDA - Day 9

- A. Call to Order
- B. Prayer led by Reverend Todd Goddard of Rush United Methodist Church, at the invitation of Legislator Milne
- C. Pledge of Allegiance led by Legislator Kirk Morris
- D. Approval of Journal

August 8, 2023

E. Presentation of Petitions and Communications

New Referral Packet

Read and Files

Reports from Administration

Approved Committee Minutes

Proposed Resolutions for September 2023

- F. Proclamations There are several scheduled
- G. Recess Legislature Public Hearing(s) before the Legislature

6:15 P.M. - "Authorizing Acquisition of Property Located at 650 Beahan Road in Town of Chili and Amending Resolution 437 of 1989 Amending Lease and Operating Agreement with Monroe County Airport Authority"

- H. Reconvening Legislature
- I. Presentation of Formal Committee Reports None
- J. Public Forum There are several speakers registered

K. Local Laws

1. 23-0272.LL

McCabe and Dondorfer

Enacting a Local Law Amending Chapter 384, Entitled "Pawnbrokers, Secondhand Dealers and Jewelry and Coin Exchange Dealers" (For Introductory Purposes Only)

2. 23-0272.LL

McCabe and Dondorfer

Providing that Local Law (Intro. No. ___ of 2023) Entitled "Enacting a Local Law Amending Chapter 384, Entitled "Pawnbrokers, Secondhand Dealers and Jewelry and Coin Exchange Dealers,"" be Tabled

3. 23-0272.LL

McCabe and Dondorfer

Fixing a Public Hearing on Local Law (Intro. No. ___ of 2023) Entitled "Enacting a Local Law Amending Chapter 384, Entitled "Pawnbrokers, Secondhand Dealers and Jewelry and Coin Exchange Dealers"" (Public Hearing is Scheduled for Tuesday, October 10, 2023 at 6:15 P.M.)

L. Consideration of Motions, Resolutions and Notices

4. 23-0234

Smith and Delehanty

Providing that Resolution (Intro. No. 318 of 2023), Entitled "Authorizing Acquisition of Property Located at 650 Beahan in Town of Chili and Amending Resolution 437 of 1989 Amending Lease and Operating Agreement with Monroe County Airport Authority," be Lifted from the Table Ways and Means Committee; July 25, 2023 - CV: 11-0

5. 23-0234

Smith and Delehanty

Providing that Resolution (Intro. No. 318 of 2023), Entitled "Authorizing Acquisition of Property Located at 650 Beahan in Town of Chili and Amending Resolution 437 of 1989 Amending Lease and Operating Agreement with Monroe County Airport Authority," be Adopted

6. 23-0257

Keller and Smith

Amending Resolution 215 of 2019, as Amended by Resolution 315 of 2022, Accepting Additional Funding from New York State Department of Health for Tuberculosis Prevention and Control Program Human Services Committee; August 22, 2023 - CV: 9-0 Ways and Means Committee; August 22, 2023 - CV: 11-0

7. 23-0258

Keller and Smith

Amending Resolution 266 of 2019, as Amended by Resolution 354 of 2022, Accepting Additional Funding from Columbia University and Extending Time Period for HEALing Communities Study Program Human Services Committee; August 22, 2023 - CV: 9-0 Ways and Means Committee; August 22, 2023 - CV: 11-0

8. 23-0259

Keller and Smith

Accepting Grant from Health Research, Inc. for Strengthening Infrastucture, Workforce and Data Systems Program Human Services Committee; August 22, 2023 - CV: 9-0 Ways and Means Committee; August 22, 2023 - CV: 11-0

9. 23-0260

Keller and Smith

Authorizing Contract with Tallavera, LLC to Provide Nursing Services for Monroe County Department of Public Health Early Intervention Program Human Services Committee; August 22, 2023 - CV: 9-0 Ways and Means Committee; August 22, 2023 - CV: 11-0

10. 23-0261

Dondorfer and Smith

Accepting Grant from New York State Division of Criminal Justice Services for Implementation of Components of Action Plan Addressing Racial and Ethnic Disparities in the Youth Justice System
Public Safety Committee; August 22, 2023 - CV: 9-0
Ways and Means Committee; August 22, 2023 - CV: 11-0

11. 23-0262

Smith and Delehanty

Accepting Grant from New York State Division of Homeland Security and Emergency Services for FY2020 Cyber Security Grant Program

Ways and Means Committee; August 22, 2023 - CV: 11-0

12. 23-0263

Johns and McCabe

Classification of Action and Determination of Significance Pursuant to State Environmental Quality Review Act for Designation to Serve as Lead Agency, Sale of County Owned Property Located Along Crittenden Road in Town of Brighton, State of New York

Environment and Public Works Committee; August 21, 2023 - CV: 7-0

13. 23-0264

Smith and Delehanty

Authorizing Sale of County Owned Property Located Along Crittenden Road in Town of Brighton, State of New York

Ways and Means Committee; August 22, 2023 - CV: 11-0

14. 23-0265

Johns and Smith

Accepting Municipal Waste Reduction and Recycling Grant-In-Aid from New York State Department of Environmental Conservation for Municipal Waste Reduction and/or Recycling Project

Environment and Public Works Committee; August 21, 2023 - CV: 7-0 Ways and Means Committee; August 22, 2023 - CV: 11-0

15. 23-0266

Johns and Smith

Accepting Two Grants from New York State Department of Environmental Conservation for Climate Smart Communities for Climate Vulnerability Assessment and Climate Adaptation Plan

Environment and Public Works Committee; August 21, 2023 - CV: 7-0 Ways and Means Committee; August 22, 2023 - CV: 11-0

16. 23-0267

Dondorfer and Smith

Extending Provisions of Section 89-p of New York State Retirement and Social Security Law to Members Employed as Deputy Sheriff-Civil in County of Monroe

Public Safety Committee; August 22, 2023 - CV: 9-0 Ways and Means Committee; August 22, 2023 - CV: 11-0

17. 23-0268 Dondorfer, Johns and Smith

Amending 2023-2028 Capital Improvement Program to Add Project Entitled "CDC Annex - Mod B Renovation"

Public Safety Committee; August 22, 2023 - CV: 9-0

Environment and Public Works Committee; August 21, 2023 - CV: 7-0

Ways and Means Committee; August 22, 2023 - CV: 11-0

18. 23-0268.br

Dondorfer, Johns and Smith

Resolution Authorizing the Issuance of \$1,000,000 Bonds of the County of Monroe, New York, to Finance the Cost of the CDC Annex - Mod B Renovation, in and for Said County, at an Estimated Maximum Cost of \$1,000,000

19. 23-0269

Smith and Delehanty

Authorizing Various Budget Appropriations Transfers Related to the 2023 Operating Budget

Ways and Means Committee; August 22, 2023 - CV: 9-2

20. 23-0271

Smith and Delehanty

Remove 5 Flint Street and 15 Flint Street from In Rem Action 147 (Index No. E2023003207)

Ways and Means Committee; August 22, 2023 - CV: 11-0

Matters of Urgency

21. 23-0273

Smith and Delehanty

Authorizing Contract with Nexstar Media Inc. for Annual Digital Advertising Package for Recruitment and Community Engagement Matter of Urgency

M. Unfinished Business

N. Adjournment

The next meeting of the Monroe County Legislature is Tuesday, October 10, 2023 at 6:00 P.M.



ATTACHMENTS:

Description

August 8, 2023

File Name 8.8.23_Draft_Journal.pdf Type Backup Material

TUESDAY	, AUGUST	8, 2023

EIGHTH DAY

Legislature met pursuant to adjournment.

President LaMar in the Chair.

ROLL CALL

Present – Legislators Allkofer, Barnhart, Baynes, Blankley, Brew, Burgess, Colby, Delehanty, Delvecchio Hoffman, DiFlorio, Dondorfer, Frazier, Hasman, Hebert, Hughes-Smith, Johns, Keller, LaMar, Long, Maffucci, McCabe, Milne, Morris*, Roman, Smith, Taylor, Vazquez Simmons, Yudelson – 28

Absent - Vecchio - 1

(Note: Legislator Vecchio entered the chambers at 6:15PM and was present for the remainder of the meeting)

* Legislator Participated in the Meeting via Teleconference.

MOMENT OF PRAYER

The meeting formally opened. Pastor Don Boldt, Senior Pastor of Henrietta Christian Fellowship led a moment of Prayer at the Invitation of Legislator Carolyn Delvecchio Hoffman. Legislator William Burgess led the Pledge of Allegiance to the Flag

APPROVAL OF MINUTES

Without objection, the Journal of Day 7, July 11, 2023 was approved as submitted.

PETITIONS AND COMMUNICATIONS

None

PROCLAMATION

By the President of the Legislature - Sabrina LaMar

Recognized by President Sabrina LaMar, Legislator Tracy DiFlorio, Honored Michael Slattery for his "Michael's Charity Ride" to help not just our Community but many around the Country Advocating and raising money for Veterans and Underprivileged Children

Read and Filed

(Note: Legislator Vecchio entered the chambers at 6:15PM and was present for the remainder of the meeting)

RECESS

A recess was declared by President LaMar to allow for a series of Public Hearings.

""Amending Local Law No. 4 of 2010, Entitled 'Enacting a Local Law Authorizing an Amendment to Lease by Negotiation from Gallina Development Corp. to Use and Occupy Space at 2330 Union Street, Town of Ogden, New York""

""Amending Local Law No. 3 of 2016, Entitled 'Authorizing a Lease with Gallina Development Corp. to Use and Occupy Space at Panorama Landing, Town of Pittsford, New York""

No speakers addressed the Legislature and the Public Hearings concluded at 6:17 p.m.

RECONVENING THE LEGISLATURE

President LaMar reconvened the recessed meeting of August 8, 2023 and proceeded under the Usual Order of Business.

FORMAL COMMITTEE REPORTS

None

PRESENTATION

Hillary Olson, President and CEO - Rochester Museum and Science Center

PUBLIC FORUM

An Open Forum was conducted to allow speakers to address the Legislature. There were 8 speakers and the Open Forum concluded at 6:46 P.M.

RECESS

A recess was declared by President LaMar to allow for a meeting of the Northwest Quadrant Pure Waters Administrative Board before the Legislature.

RECONVENING THE LEGISLATURE

President LaMar adjourned the Northwest Quadrant Pure Waters Administrative Board and reconvened the recessed meeting of August 8, 2023 and proceeded under the Usual Order of Business.

CONSIDERATION OF LOCAL LAWS

1. Johns & Smith Intro. 301 M. 57 29-0	23-0181.LL	Providing that Local Law (Intro No. 203 of 2023), Entitled "Monroe County Fair Chance Employment Act", Be Lifted from the Table
2. Johns & Smith Intro. 302 M. 58	23-0181.LL	Providing that Local Law (Intro. No. 301 of 2023) Entitled "Monroe County Fair Chance Employment Act" Be Adopted
20-9		(Legislators Brew, Allkofer, Colby, DiFlorio, Hebert, McCabe, Morris, Smith and Taylor Voted in the Negative.)
Intro. 203 LL #TBA		Main Motion
20-9		(Legislators Brew, Allkofer, Colby, DiFlorio, Hebert, McCabe, Morris, Smith and Taylor Voted in the Negative.)
Brew & Roman Into. 303 M. 59 29-0		Motion to Move Remaining Agenda Items as a Whole Except Item Nos. 7, 8, 9, 10, 27, 36, 37 and 38-43
3. Johns & Brew Intro. 304 M. 60 29-0	23-0210.LL	Providing Local Law (Intro. No. 255 of 2023), Entitled "Amending Local Law No. 4 of 2010, Entitled Enacting a Local Law Authorizing an Amendment to Lease by Negotiation from Gallina Development Corp. to Use and Occupy Space at 2330 Union Street, Town of Ogden, New York", be Lifted from the Table
4. Johns & Brew Intro. 305 M. 61 29-0	23-0210.LL	Providing that Local Law (Intro. No. 255 of 2023) Entitled "Amending Local Law No. 4 of 2010, Entitled 'Enacting A Local Law Authorizing an Amendment to Lease by Negotiation from Gallina Development Corp. to Use and Occupy Space at 2330 Union Street, Town of Ogden, New York", be Adopted
Intro. 255 LL #TBA 29-0		Main Motion
5. Johns & Brew Intro. 306 M. 62 29-0	23-0211.LL	Providing that Local Law (Intro. No. 258 of 2023) Entitled "Amending Local Law No. 3 of 2016, Entitled 'Authorizing a Lease with Gallina Development Corp. to Use and Occupy Space at Panorama Landing, Town of Pittsford, New York", be Lifted from the Table
6. Johns & Brew Intro. 307 M. 63 29-0	23-0211.LL	Providing that Local Law (Intro. No. 258 of 2023) Entitled "Amending Local Law No. 3 of 2016, Entitled "Authorizing a Lease with Gallina Development Corp. to Use and Occupy Space at Panorama Landing, Town of Pittsford, New York", be Adopted
Intro. 258 LL #TBA 29-0		Main Motion

MOTIONS, RESOLUTIONS AND NOTICES

		MOTIONO, RESOLUTIONO IN DINOTICES
11. Hebert & Smith Dondorfer Intro. 308 Res. 237 29-0	23-0224	Authorizing Intermunicipal Agreement with Monroe #1 Board of Cooperative Educational Services for Monroe County Sheriff's Office School Resource Program Intergovernmental Relations Committee; July 24, 2023 – CV: 5-0 Public Safety Committee; July 25, 2023 – CV: 9-0 Ways and Means Committee; July 25, 2023 – CV: 11-0 (Legislator Vecchio Declared Her Interest Prior to the Vote.)
12. Keller & Smith Intro. 309 Res. 238 29-0	23-0225	Authorizing Contract with Cornell University to Provide Renovation, Repair, and Painting Training for Monroe County Childhood Lead Poisoning Prevention Program Human Services Committee; July 25, 2023 – CV: 9-0 Ways and Means Committee; July 25, 2023 – CV: 11-0
13. Dondorfer & Smith Into. 310 Res. 239 29-0	23-0226	Approving Collective Bargaining Agreement Among Monroe County Executive, Monroe County Sheriff's Office and Monroe County Law Enforcement Association Public Safety Committee; July 25, 2023 – CV: 9-0 Ways and Means Committee; July 25, 2023 – CV: 11-0 (Legislator Vecchio Declared Her Interest Prior to the Vote.)
14. McCabe & Johns Into. 311 Res. 240 29-0	23-0227	Classification of Action and Determination of Significance Pursuant to State Environmental Quality Review Act for Acquisition of Easements for Jefferson Avenue Improvement Project in Town of Perinton Environment and Public Works Committee; July 24, 2023 – CV: 6-0
15. Smith & Delehanty Intro. 312 Res. 241 29-0	23-0228	Authorizing Acquisition of Easements for Jefferson Avenue Improvement Project in Town of Perinton Ways and Means Committee; July 25, 2023 – CV: 11-0
16. McCabe & Johns Intro. 313 Res. 242 29-0	23-0229	Classification of Action and Determination of Significance Pursuant to State Environmental Quality Review Act for Acquisition of Easements for North Goodman Street Traffic Signal at 786 North Goodman Street in City of Rochester Environment and Public Works Committee; July 24, 2023 – CV: 6-0
17. Smith & Delehanty Intro. 314 Res. 243 29-0	23-0230	Authorizing Acquisition of Easements for North Goodman Street Traffic Signal at 786 North Goodman Street in City of Rochester Ways and Means Committee; July 25, 2023 – CV: 11-0
18. McCabe & Johns Intro. 315 Res. 244 29-0	23-0231	Classification of Action and Determination of Significance Pursuant to State Environmental Quality Review Act for Acquisition of Easements for Brick Schoolhouse Culvert Project in Town of Hamlin Environment and Public Works Committee; July 24, 2023 – CV: 6-0
19. Smith & Delehanty Intro. 316 Res. 245 29-0	23-0232	Authorizing Acquisition of Easements for Brick Schoolhouse Road Culvert Project in Town of Hamlin Ways and Means Committee; July 25, 2023 – CV: 11-0
20. McCabe & Johns	23-0233	Classification of Action and Determination of Significance Pursuant to State Environmental Quality Review Act for Acquisition of Property Located at 650

r uge 3		
Intro. 317 Res. 246 29-0		Beahan Road in Town of Chili Environment and Public Works Committee; July 24, 2023 – CV: 6-0
21. Smith & Delehanty Intro. 318	23-0234	Authorizing Acquisition of Property Located at 650 Beahan Road in Town of Chili and Amending Resolution 437 of 1989 Amending Lease and Operating Agreement with Monroe County Airport Authority Ways and Means Committee; July 25, 2023 – CV: 11-0 (For Introductory Purposes Only)
22. Smith & Delehanty Intro. 319 M. 64 29-0	23-0234	Providing that Resolution (Intro. No. 318 of 2023), Entitled "Authorizing Acquisition of Property Located at 650 Beahan Road in Town of Chili and Amending Resolution 437 of 1989 Amending Lease and Operating Agreement with Monroe County Airport Authority," be Tabled
23. Smith & Delehanty Intro. 320 Res. 247 29-0	23-0234	Fixing a Public Hearing on Resolution (Intro. No. 318 of 2023), Entitled "Authorizing Acquisition of Property Located at 650 Beahan Road in Town of Chili and Amending Resolution 437 of 1989 Amending Lease and Operating Agreement with Monroe County Airport Authority (Public Hearing is Scheduled for Tuesday, September 12, 2023 at 6:15 P.M.)
24. McCabe & Johns Intro. 321 Res. 248 29-0	23-0235	Classification of Action and Determination of Significance Pursuant to State Environmental Review Quality Review Act for Conveyance of Permanent Easement on County Owned Property to Monroe County Water Authority for Utility Purposes at 637 Flynn Road in Town of Greece Environment and Public Works Committee; July 24, 2023 – CV: 6-0
25. Smith & Delehanty Intro. 322 Res. 249 29-0	23-0236	Authorizing Conveyance of Permanent Easement to Monroe County Water Authority for Utility Purposes at 637 Flynn Road in Town of Greece Ways and Means Committee; July 25, 2023 – CV: 11-0
26. McCabe & Johns Intro. 323 Res. 250 29-0	23-0238	Classification of Action and Determination of Significance Pursuant to State Environmental Quality Review Act for Monroe County Food Scraps Collection Pilot Program Environment and Public Works Committee; July 24, 2023 – CV: 6-0
28. Hebert & Dondorfer Smith Intro. 324 Res. 251 29-0	23-0240	Accepting Grant from New York State Division of Criminal Justice Services for Ignition Interlock Device Non-Installer Enforcement Program and Authorizing Intermunicipal Agreement with City of Rochester Intergovernmental Relations Committee; July 24, 2023 – CV: 5-0 Public Safety Committee; July 25, 2023 – CV: 9-0 Ways and Means Committee; July 25, 2023 – CV: 11-0 (Legislator Vecchio Declared Her Interest Prior to the Vote.)
29. Hebert & Smith Dondorfer Intro. 325 Res. 252 29-0	23-0241	Accepting Grant from New York State Division of Criminal Justice Services for Raise the Age Legislation and Authorizing Intermunicipal Agreement with Rochester City School District for Administrative and Education Liaison Provider for Raise the Age Youth Intergovernmental Relations Committee; July 24, 2023 – CV: 5-0 Public Safety Committee; July 25, 2023 – CV: 9-0 Ways and Means Committee; July 25, 2023 – CV: 11-0
30. Keller & Smith Intro. 326 Res. 253	23-0242	Authorizing Contract with Catholic Diocese of Rochester to Provide Religious Services for Residents of Monroe Community Hospital Human Services Committee; July 25, 2023 – CV: 9-0 Ways and Means Committee; July 25, 2023 – CV: 11-0

20	0
7.9	'-()

31. Keller & Smith Intro. 327 Res. 254 29-0	23-0243	Accepting Grant from New York State Office of Children and Family Services for Domestic Violence Advocate Program Human Services Committee; July 25, 2023 – CV: 9-0 Ways and Means Committee; July 25, 2023 – CV: 11-0
32. Allkofer & Smith Intro. 328 Res. 255 29-0	23-0244	Accepting Gift from Wegmans Food Markets; Amending 2023 Capital Budget; and Authorizing Interfund Transfer for Monroe County Parks System-Wide Facilities Renovations Project Recreation and Education Committee; July 24, 2023 – 4-0 Ways and Means Committee; July 25, 2023 – CV: 11-0 (Legislator Smith Declared Her Interest Prior to the Vote.)
33. Keller & Smith Intro. 329 Res. 256 29-0	23-0245	Accepting Two Grants from the New York Department of Health for Statewide Health Care Facility Transformation Program III and Amending 2023-2028 Capital Improvement Program to Add Project Entitled "Wound Care Equipment" Human Services Committee; July 25, 2023 – CV: 9-0 Ways and Means Committee; July 25, 2023 – CV: 11-0
34. Keller & Smith Intro. 330 Res. 257 29-0	23-0245.br	Resolution Authorizing the Issuance of \$460,500 Bonds of the County of Monroe, New York, to Finance the Cost of Wound Care Equipment at Monroe Community Hospital, in and for Said County, at an Estimated Maximum Cost of \$460,500 Human Services Committee; July 25, 2023 – CV: 9-0 Ways and Means Committee; July 25, 2023 – CV: 11-0
35. Dondorfer & Smith Intro. 331 Res. 258 29-0	23-0246	Authorizing Contract with Benchmark Analytics, LLC for Continued Maintenance of Tracking Software Public Safety Committee; July 25, 2023 – CV: 9-0 Ways and Means Committee; July 25, 2023 – CV: 11-0 (Legislator Vecchio Declared Her Interest Prior to the Vote.)
7. DiFlorio & Allkofer Intro. 332 M. 65 29-0	23-0190	Providing that Resolution (Intro. No. 289 of 2023), Entitled "Authorizing Additions to Monroe County Western and Eastern Agricultural Districts," be Lifted from the Table
8. DiFlorio & Allkofer Intro. 333 M. 66	23-0190	Providing that Resolution (Intro. No. 289 of 2023), Entitled "Authorizing Additions to Monroe County Western and Eastern Agricultural Districts," be Adopted
Intro. 334 M. 64 29-0		Colby & Milne (Amendment) Motion to Amend Intro. No. 289 of 2023 as follows:

WHEREAS, pursuant to Article 25-AA, Section 303-b of the Agriculture and Markets Law, the Monroe County Agricultural and Farmland Protection Board has submitted a report recommending the proposed additions of seventeen (17) parcels to the following Monroe County Western and Eastern Agricultural Districts:

Western Agricultural District #5:

• 880 Hamlin Center Rd, Town of Hamlin, consisting of approximately 57.10 acres, tax account number 021.04-1-22.22, owned by Bonnie & Mark Beardsley

Eastern Agricultural District #6:

- 10 Bluhm Rd, Town of Perinton, consisting of approximately 16.77 acres, tax account number 180.04-1-10, owned by Mathew & Linda Bezek
- 135 Pannell Rd, Town of Perinton, consisting of approximately 5.12 acres, tax account number 181.01-1-35.3, owned by Joshua Grosser
- 2334 Turk Hill Rd, Town of Perinton, consisting of approximately 61.5 acres, tax account number 180.03-1-13, owned by Holmes Hollow Farm LLC
- 270 Wilkinson Rd, Town of Perinton, consisting of approximately 33.3 acres, tax account number 181.03-1-30.1, owned by Floris A. Lent
- 2160 Turk Hill Rd, Town of Perinton, consisting of approximately 11 acres, tax account number 180.03-1-7.2, owned by Iginio & Karen Masci
- 485 Loud Rd, Town of Perinton, consisting of approximately 27.62 acres, tax account number 180.04-1-51.111, owned by Howard I. & Janet Sharp
- 420 Pannell Rd, Town of Perinton, consisting of approximately 9.95 acres, tax account number 181.03-1-22, owned by Arlene & Thomas Sheridan
- Wilkinson Rd, Town of Perinton, consisting of approximately 90 acres, tax account number 181.04-1-3, owned by Arlene & Thomas Sheridan
- 230 Pannell Rd, Town of Perinton, consisting of approximately 32.94 acres, tax account number 181.04-1-2.1, owned by Leonard J. Sorbello
- 8201 Pittsford Palmyra Rd, Town of Perinton, consisting of approximately 5 acres, tax account number 181.02-1-7, owned by Leonard J. Sorbello
- 2518 Huber Rd, Town of Perinton, consisting of approximately 6 acres, tax account number 140.04-1-14, owned by Clinton & Barbara George
- Furman Rd, Town of Perinton, consisting of approximately 28.2 acres, tax account number 140.04-1-15.111, owned by Clinton & Barbara George
- 663 Furman Rd, Town of Perinton, consisting of approximately 8.9 acres, tax account number 141.03-1-17.1, owned by Carrie & Timothy Brown
- Furman Rd, Town of Perinton, consisting of approximately 21.96 acres, tax account number 141.03-1-16.2, owned by Carrie & Timothy Brown
- 235 Basket Rd, Town of Webster, consisting of approximately 8.5 acres, tax account number 051.01-1-44, owned by Michael & Lindsey Short
- 833 Lake Rd, Town of Webster, consisting of approximately 62.2 acres, tax account number 049.03-1-17.1, owned by Cinquefoil Corporation

NOW, THEREFORE, BE IT RESOLVED BY THE LEGISLATURE OF THE COUNTY OF MONROE, as follows:

Section 1. The Legislature hereby approves and adopts the proposed addition

of seventeen (17) parcels to the Monroe County Western and Eastern Districts, as described above and as recommended by the Monroe County Agricultural and Farmland Protection Board.

Section 2. This resolution shall take effect in accordance with Section C2-7 of the Monroe County Charter.

Intro. 333 M. 66 29-0		Providing that Resolution (Intro. No. 289 of 2023), Entitled "Authorizing Additions to Monroe County Western and Eastern Agricultural Districts," be Adopted as Amended
Intro. 289 Res. 259 29-0		Main Motion as Amended by Motion 67 of 2023
9. Allkofer & Smith Intro. 335 M. 68 29-0	23-0222	Providing that Resolution (Intro. No. 298 of 2023), Entitled "Approving Monroe Community College's 2023-2024 Operating Budget," be Lifted from the Table
10. Allkofer & Smith Roman Intro. 336 M. 69 29-0	23-0222	Providing that Resolution (Intro. No. 298 of 2023), Entitled "Approving Monroe Community College's 2023-2024 Operating Budget," be Adopted
Intro. 298 Res. 260 29-0		Main Motion
27. Hebert & McCabe Smith Intro. 337 Res. 261 28-1	23-0239	Authorizing Intermunicipal Agreement with Town of Pittsford for Collection of Residential Food Scraps as Part of Monroe County Food Scraps Collection Pilot Program Intergovernmental Relations Committee; July 24, 2023 – CV: 5-0 Environment and Public Works Committee; July 24, 2023 – CV: 6-0 Ways and Means Committee; July 25, 2023 – CV: 11-0 (Legislator McCabe Voted in the Negative.)
36. Smith & Delehanty Intro. 338 Res. 262 29-0	23-0247	Establishing Fund Balance Policy Ways and Means Committee; July 25, 2023 – CV: 11-0
37. Dondorfer & Milne Intro. 339 Res. 263 29-0	23-0248	Confirming Appointment of Conflict Defender Public Safety Committee; July 25, 2023 – CV: 9-0
38. McCabe & Johns	23-0249	Confirming Appointments to Monroe County Soil and Water Conservation Board Matter of Urgency

Intro. 340 Res. 264 29-0

r age	7		
39. N	Johns Intro. 341 Res. 265 29-0	23-0250	Confirming Appointments and Reappointments to Monroe County Recycling Advisory Committee Matter of Urgency
40. S	mith & Delehanty Intro. 342 Res. 266 29-0	23-0251	Authorizing Contract with Benefit Resource, LLC for Third-Party Administration of Monroe County's Flexible Spending Account Benefit, Qualified Pre-Tax Parking Program and Health Reimbursement Accounts Matter of Urgency
41. N	Johns Intro. 343 Res. 267 29-0	23-0252	Confirming Appointments and Reappointments to Monroe County Recycling Advisory Committee Matter of Urgency
42. S	mith & Delehanty Intro. 344 Res. 268 29-0	23-0253	Extension of Additional One Percent Tax on Sales and Uses of Tangible Personal Property and of Certain Services. And on Occupancy of Hotel Rooms and Amusement Charges, Pursuant to Article 29 of the Tax Law of the State of New York; Amending Resolution No. 265 of 1965, as Last Amended by Resolution 37 of 2023 <i>Matter of Urgency</i>
43. S	mith & Delehanty Intro. 345 Res. 269 29-0	23-0254	Authorizing Acceptance and Payment of Health Care and Mental Hygiene Worker Bonuses to Monroe County Employees and Amending Contracts to Pay Health Care and Mental Hygiene Worker Bonuses to County Contractors <i>Matter of Urgency</i>
43. S	Intro. 344 Res. 268 29-0 mith & Delehanty Intro. 345 Res. 269	23-0254	Charges, Pursuant to Article 29 of the Tax Law of the State of New York; Amending Resolution No. 265 of 1965, as Last Amended by Resolution 37 of 2023 <i>Matter of Urgency</i> Authorizing Acceptance and Payment of Health Care and Mental Hygiene Worker Bonuses to Monroe County Employees and Amending Contracts to Pay Health Care and Mental Hygiene Worker Bonuses to County Contractors

UNFINISHED BUSINESS

None

Upon Motion by Legislator Brew, the Legislature Adjourned at 7:40 P.M. until Tuesday, September 12, 2023 at 6:00 P.M.

David GrantClerk of the Legislature



ATTACHMENTS:

Description File Name Type

New Referral Packet new_referrals_23-0274_- Referral Letter



YVERSHA M. ROMAN

Monroe County Legislature

Democratic Minority Leader

YVERSHA M. ROMAN LEGISLATOR - DISTRICT 26 55 PARKWOOD ROAD ROCHESTER, NEW YORK 14615 OFFICE: (585) 753-1940

E-MAIL: yversha.roman@gmail.com

To The Honorable Monroe County Legislature 39 West Main Street

Rochester, NY 14614

Office of the September 11, 2023 Legislature Of

OFFICIAL FILE COPY Not to be removed from the Monroe County Committee Assignment Memorializing Referral -L

RE: Memorializing the United States Congress to Pass the Obtain and Direct the Placement in the Capitol or on the Capitol Grounds of a Statue to Honor American Humanitarian and Star Athlete Roberto Clemente of Puerto Rico

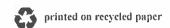
Honorable Legislators:

Roberto Clemente was a remarkable baseball player amassing four batting crowns, twelve Gold Glove Awards, and the 1966 National League Most Valuable Player Award. He was also the first player from Latin America to collect 3,000 hits, which he achieved in the final regular season at-bat of his career. Although Clemente also helped lead the Pittsburgh Pirates to two World Series championships during his career, his efforts off the field are equally as impressive, as he fought for economic and social justice.

Born in Carolina, Puerto Rico in 1934, Clemente signed his first big-league contract as a teenager. Once on the mainland United States, however, he encountered the horrors of Jim Crow segregation. Clemente endured being forced to stay in a rooming house instead of the team hotel during spring training, prevented from eating in the same restaurants as his teammates, prohibited from playing in team golf tournaments, excluded from a welcome luncheon hosted by a local boosters club, and removed from an exhibition game in Birmingham, Alabama.

After being subjected to such discrimination by both the public and by the team itself, Clemente, in an attempt to protect his fellow Black and Latino teammates, insisted that the general manager of the team take action to address the situation. Clemente's vocalization of issues facing his teammates and the nation, as well as his activism were inspired, in part, by one of his heroes, Martin Luther King Jr.

Along with his fight against Jim Crow, Clemente also sought to use his position to help young people, since he "saw baseball as a means for bettering the lives of Puerto Rico's children



- just as the sport had done for him." He held baseball clinics all across the island, teaching thousands of children, especially those from poorer households, how to play the game and, in his own words, about the "importance of being a good citizen."

Clemente's efforts, however, extended beyond Puerto Rico, as he and his wife, Vera, traveled to Nicaragua, where he managed a team in the world amateur baseball championships. While there, Clemente and his wife fell in love with the place and the people. When a massive earthquake struck the capital city of Managua, Clemente organized a massive relief effort, raising over \$150,000 in donations and collecting over 26 tons of food, clothes, and medicine. Wanting to ensure that the supplies were safely delivered and actually reached those in need, Clemente planned to fly with the items to the disaster zone. But, unbeknownst to him, the plane had been damaged and was also overweight. One of the engines failed on takeoff and the plane crashed just off the coast of Puerto Rico, killing all five people onboard, including Clemente.

The baseball writers dispensed with the usual five-year waiting period in inducting Clemente into the Hall of Fame posthumously in 1973. Upon induction, he became the first Latin-American and the first Caribbean to enter into the halls of Cooperstown. Clemente arguably remains the most prominent figure and a hero to all generations of Puerto Ricans.

H.R. 4065: To Obtain and Direct the Placement in the Capitol or on the Capitol Grounds of a Statue to Honor American Humanitarian and Star Athlete Roberto Clemente of Puerto Rico will ensure the remembrance of a renowned baseball player and a remarkable humanitarian.

We encourage the members of the United States House of Representatives and the United States Senate to pass this legislation honoring Roberto Clemente and his lifetime of work. We also urge President Biden to follow suit and sign this into law.

Respectfully submitted,

3

Yversha M. Roman Democratic Minority Leader Mercedes Vazquez Simmons Assistant Minority Leader

Linda Hasman

Assistant Minority Leader

Susan Hughes-Smith Legislator – District 14 Dave Long Legislator – District 16 Maric Stec

Maria Vecchio Legislator – District 17 Kachel Sawhart

Rachel Barnhart Legislator – District 21 Albert Blankley Legislator – District 24

Ricky Frazier Legislator – District 28

Kicky Frazin

William Burgess Legislator – District 29



Monroe County Legislature

Albert Blankley

Legislator - District 24

ALBERT BLANKLEY

LEGISLATOR - DISTRICT 24 COUNTY OFFICE BUILDING, ROOM 408 39 WEST MAIN STREET

ROCHESTER, NEW YORK 14614

PHONE: (585) 270-1433

E-MAIL: ALBERT.A.BLANKLEY@GMAIL.COM

To The Honorable Monroe County Legislature 39 West Main Street Rochester, NY 14614 September 11, 2023

OFF	SIAL FILE COPY
No.	236275
	be removed from the Oline of the
	Legislature Of — Honroe County
	omittee Assignment
Memor	alizing Referral

RE: Memorializing the United States Congress to pass the Bridging the SNAP Gap Act of 2023, the Enabling Farmers to Benefit from Processing Nutrition Programs Act of 2023, and the Food Secure Strikers Act of 2023.

Honorable Legislators:

No American should have to worry about how they will afford their next meal. We encourage the United States Congress and the President to enact the following package of legislation to expand the Supplemental Nutritional Assistance Program (SNAP):

Bridging the SNAP Gap Act of 2023 (S. 2432/H.R. 4815): Will increase families' likelihood of qualifying for SNAP by expanding the medical expense deduction and limiting age exclusions from income.

Enabling Farmers to Benefit from Processing Nutrition Programs Act of 2023 (S. 2504): Will support the community by ensuring SNAP recipients have direct access to farmfresh products and increasing the customer-pool for local farmers.

Food Secure Strikers Act of 2023 (S. 2553/H.R. 4845): Will support our union workers by ensuring eligible members of striking workforces continue to receive SNAP benefits throughout the duration of work stoppages and strike days.

Every month, families across America are forced to choose between buying groceries or spending their funds on other basic needs, such as housing and health care. In 2022 alone, approximately 21.6 million households relied on monthly SNAP benefits to provide for their families. Data shows that not only does SNAP lift people out of poverty, boost children's health, and help senior citizens continue to live independently, but generates economic activity benefiting local and regional workforces as well.

Each piece of legislation in this packet aims to improve SNAP benefits by amending the Food and Nutrition Act of 2008. The Bridging the SNAP Gap Act of 2023 proposes raising the



maximum age for which the income of an individual currently enrolled in elementary or secondary school can be excluded from the total household income, for purposes of SNAP benefits, from 17 to 21. Further, the bill seeks to expand the medical expense deduction to include households without an elderly or disabled member.

The Enabling Farmers to Benefit from Processing Nutrition Programs Act of 2023 focuses primarily on streamlining the application process for farmers to become vendors under certain nutrition programs, including SNAP. Streamlining this process would greatly increase the ease of which farmers are able to sell their products directly to SNAP recipients; thus allowing SNAP recipients greater access to fresh produce and other farm products, and increasing potential sales for our farmers. Additionally, this bill will support the community by ensuring electronic benefit transfer point-of-sale equipment and systems, provided by state agencies, are suitable to the entity the equipment/systems are being dispensed to.

Following a 52% increase in strikes from 2021 to 2022, the Food Secure Strikes Act of 2023 seeks to amend the Food and Nutrition Act of 2008 so that workers may continue to receive their SNAP benefits while on strike. Furthermore, the act will eliminate the condition that an individual must provide the state with information to determine said individual's employment status or job availability in order to receive SNAP benefits.

This package of legislation will help to lift Americans out of poverty and ensure our citizens are able to secure nutritional food for their families. We encourage the members of the Senate and the House of Representatives to pass this package of legislation to expand SNAP benefits. We also urge President Biden to follow suit and sign this into law.

Respectfully submitted,

Albert Blankley

Legislator - District 24

Yversha M. Roman

Democratic Minority Leader

Susan Hughes-Smith Legislator – District 14

Linda Hasman Assistant Minority Leader

Dave Long Legislator – District 16 Mercedes Vazquez Simmons Assistant Minority Leader

Maria Vecchio Legislator – District 17 Kach Bawhart

Rachel Barnhart Legislator – District 21 Carolyn Delvecchio Hoffman Legislator – District 25 Ricky Frazier Legislator – District 28

William Burgess Legislator – District 29



Monroe County Legislature

Susan Hughes-Smith

Legislator - District 14

SUSAN HUGHES-SMITH

LEGISLATOR - DISTRICT 14 COUNTY OFFICE BUILDING, ROOM 408 39 WEST MAIN STREET ROCHESTER, NEW YORK 14614

PHONE: (585) 789-1501

E-MAIL: SUEHSLD14@gmail.com

To The Honorable Monroe County Legislature 39 West Main Street Rochester, NY 14614 September 11, 2023

OFFI	CIAL FILE COPY
No.	239278
Not to	he removed from the
	Office of the
= 1	Legislature Of
Ī:	Aonroe County
Com	mittee Assignment
Memori	alizing Referral .L
Williams,	

RE: Memorializing the United States Congress to Pass the Maternal Health for Veterans Act.

Honorable Legislators:

Maternal morbidity is a grievous problem currently affecting families throughout our nation. Between 2018 and 2021, the number of yearly maternal deaths in the United States increased by 83%. Amongst veterans and women of color, these numbers are even greater; in fact, new research from the U.S. Department of Veteran Affairs' Center for Health Equity Research and Promotion suggests maternal mortality rates amongst veterans are nearly double that of civilian mothers in the United States.

This bill, S.2026, introduced by Senator Tammy Duckworth, aims to collect data on and support maternal health coordination within the Department of Veteran Affairs. Through this bill, the Secretary of Veteran Affairs will submit an annual report to Congress, providing a compendium of the department's maternal health care activates, programs, and resources, along with data on the maternal health outcomes of veterans and recommendations on how to improve such outcomes. Additionally, this bill seeks to authorize the annual appropriation of \$15,000,000 to the Secretary of Veteran Affairs through 2028 to support the coordination of maternal health care for pregnant veterans.

S.2026: The Maternal Health for Veterans Act will provide up-to-date information, targeted recommendations, and an influx of capital to the Department of Veteran Affairs, thus helping to ensure the improved maternal health of our nation's heroes.

We encourage the members of the Senate and the House of Representatives to pass this legislation to support maternal health care coordination within the Department of Veterans Affairs. We also urge President Biden to follow suit and sign this into law.



Respectfully submitted,

Susan Hughes-Smith Legislator – District 14

Yversha. Romain

Yversha M. Roman Democratic Minority Leader Linda Hasman Assistant Minority Leader Mercedes Vazquez Simmons Assistant Minority Leader

Dave Long Legislator – District 16

Carolyn Delvecchio Hoffman Legislator – District 25 Maria Vecchio Legislator – District 17

Albert Blankley Legislator – District 28 Rachel Barnhart Legislator – District 21

Ricky Frazier Legislator – District 28

William Burgess Legislator – District 29



Monroe County Legislature

YVERSHA M. ROMAN

Democratic Minority Leader

September 11, 2023

Not to be rame Office of Legislat Monroe Committee A	f the
Monroe Comminee A	ise Of
	ssigament
Memorializing R	eferral -L

YVERSHA M. ROMAN LEGISLATOR - DISTRICT 26 55 PARKWOOD ROAD ROCHESTER, NEW YORK 14615 OFFICE: (585) 753-1940

E-MAIL: yversha.roman@gmail.com

To The Honorable Monroe County Legislature 39 West Main Street Rochester, NY 14614

RE: Memorializing the United States Congress to Pass the Paycheck Fairness Act.

Honorable Legislators:

Women fill critical roles in our society, but are still subject to lower wages. In 2020, women made 83 cents for every dollar earned by men, according to the U.S. Census Bureau. It would take roughly 40 additional days of work for women to earn a comparable wage. Those numbers are even more staggering when you look at racial disparities. For example, according to The U.S. Department of Labor, in 2020, Black women were paid 64% and Hispanic women 57% of what White non-Hispanic men were paid.

This bill, S.728, introduced by Senator Patty Murray, seeks to address wage discrimination on the basis of sex through an enhancement of non-retaliation protections and an increase in civil penalties for violations of equal pay measures. An employer, through this bill, would also be unable to require an employee sign a contract preventing them from disclosing wage information and would be limited to using job-related factors as defense in wage discrimination claims.

Education on the issue of wage discrimination and raising awareness on how it can present itself in the workplace is another key component of this bill. Thus, the Equal Employment Opportunity Commission (EEOC) and the Office of Federal Contract Compliance Programs would be required by this legislation to train EEOC employees and other impacted parties on wage discrimination. Furthermore, the Department of Labor would be directed to conduct studies on the issue of and how to eliminate pay disparities, make information on wage discrimination available to the public, and establish a grant program for negotiation skills training for women.

S.728: The Paycheck Fairness Act will issue regulations for the workplace, thus helping to ensure that pay discrimination is eradicated.

We encourage the members of the Senate and the House of Representatives to pass this legislation to create equality in pay regardless of gender in the United States. We also urge President Biden to follow suit and sign this into law.

Respectfully Submitted,

Yversha Roman

Yversha Roman Minority Leader

Linda Hasman Assistant Minority Leader Mercedes Vazquez Simmons Assistant Minority Leader

Susan Hughes-Smith Legislator – District 14 Dave Long Legislator – District 16 Maria Vecchio Legislator – District 17

Rachel Barnhart Legislator – District 21 Albert Blankley Legislator – District 24 Carolyn Delvecchio Hoffman Legislator – District 25

Ricky Frazier Legislator – District 28 William Burgess Legislator – District 29



Office of the County Executive

Monroe County, New York

Adam J. Bello County Executive

OFFICIAL FILE COPY 230278

Not to be removed from the Office of the

Legislature Of Monroe County

Committee Assignment

ENV. & PUB. WORKS ...

September 8, 2023

To The Honorable Monroe County Legislature 407 County Office Building Rochester, New York 14614

Subject:

Classification of Action and Determination of Significance Pursuant to the State

Environmental Quality Review Act for the Acquisition of Easements for the Parrish

Road Drainage Improvement Project in the Town of Mendon

Honorable Legislators:

I recommend that Your Honorable Body determine whether the acquisition of the following easements for the Parrish Road Drainage Improvement Project in the Town of Mendon may have a significant adverse impact on the environment pursuant to the State Environmental Quality Review Act ("SEQRA"):

Parcel	Owner	Amount
Map 3	Charles F. Gruschow	
Parcel 1 PE 486 sf	Glory Ann Gruschow	\$700
Parcel 2 TE 9,942 sf	63 Parrish Road	\$800
T.A. # 230.01-1-25	Honeoye Falls, NY 14472	
Town of Mendon	4	

The acquisition of easements for the Parrish Road Drainage Improvement Project in the Town of Mendon, New York has been preliminarily classified as an Unlisted action. The SEORA regulations found at 6 NYCRR Part 617 requires that no agency shall carry out or approve an Action until it has complied with the requirements of SEQRA.

The specific legislative actions required are:

Determine that the acquisition of easements for the Parrish Road Drainage 1. Improvement Project in the Town of Mendon is an Unlisted Action.

- 2. Make a determination of significance regarding the acquisition of easements for the Parrish Road Drainage Improvement Project in the Town of Mendon pursuant to 6 NYCRR § 617.7.
- 3. Authorize the County Executive, or his designee, to take such actions to comply with the requirements of the State Environmental Quality Review Act, including without limitation, the execution of documents and the filing, distribution and publication of the documents required under the State Environmental Quality Review Act, and any other actions to implement the intent of this resolution.

This designation will have no impact on the revenues or expenditures of the current Monroe County budget.

I recommend that this matter be referred to the appropriate committee(s) for favorable action by Your Honorable Body.

Adam J. Bello

Monroe County Executive

AJB:db

Short Environmental Assessment Form Part 1 - Project Information

Instructions for Completing

Part 1 – Project Information. The applicant or project sponsor is responsible for the completion of Part 1. Responses become part of the application for approval or funding, are subject to public review, and may be subject to further verification. Complete Part 1 based on information currently available. If additional research or investigation would be needed to fully respond to any item, please answer as thoroughly as possible based on current information.

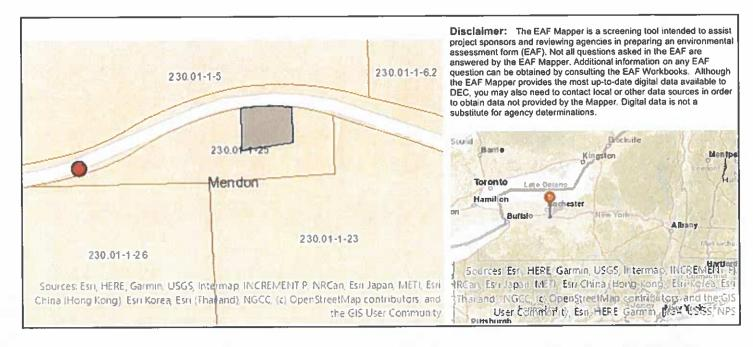
Complete all items in Part 1. You may also provide any additional information which you believe will be needed by or useful to the lead agency; attach additional pages as necessary to supplement any item.

Name of Action or Project:					
Parrish Road Easements related to drainage Improvements					
Project Location (describe, and attach a location map):					
63 Parrish Road					
Brief Description of Proposed Action:					
Acquisition of two easements related to the Parrish Road Drainage Improvements Project. Two easements totaling 10,428 square feet are proposed as part of road maintenance that includes raising deck height and modifying drainage under the culvert carrying Parrish Road.					
Name of Applicant or Sponsor: Telephone: 585-753-2032					
Patrick T. Gooch					
Address:					
39 W Main Street					
City/PO: State: Zip Code NY 14614					
	VO YES				
administrative rule, or regulation? If Yes, attach a narrative description of the intent of the proposed action and the environmental resources that may be affected in the municipality and proceed to Part 2. If no, continue to question 2.					
	NO YES				
If Vec list agency(s) name and permit or approval:					
3. a. Total acreage of the site of the proposed action? b. Total acreage to be physically disturbed? c. Total acreage (project site and any contiguous properties) owned or controlled by the applicant or project sponsor? 0.239 acres 0.239 acres					
4. Check all land uses that occur on, are adjoining or near the proposed action:					
5. Urban Rural (non-agriculture) Industrial Commercial Residential (suburban)					
Forest Agriculture Aquatic Other(Specify):					
☐ Parkland					

			,	
5.	Is the proposed action,	NO	YES	N/A
	a. A permitted use under the zoning regulations?			✓
	b. Consistent with the adopted comprehensive plan?			V
	Is the proposed action consistent with the predominant character of the existing built or natural landscape?		NO	YES
6.	15 the proposed action consistent with the predominant character of the existing built of hatural randscape.		✓	
7.	Is the site of the proposed action located in, or does it adjoin, a state listed Critical Environmental Area?		NO	YES
If `	Yes, identify:			
			NO	YES
8.	a. Will the proposed action result in a substantial increase in traffic above present levels?			
	b. Are public transportation services available at or near the site of the proposed action?			H
	c. Are any pedestrian accommodations or bicycle routes available on or near the site of the proposed action?		V	
9.	Does the proposed action meet or exceed the state energy code requirements?		NO	YES
Ift	the proposed action will exceed requirements, describe design features and technologies:			
_				
_			—	—
10	. Will the proposed action connect to an existing public/private water supply?		NO	YES
	If No, describe method for providing potable water:		-	
	If No, describe method for providing potable water.		V	
11	. Will the proposed action connect to existing wastewater utilities?		ИО	YES
	If No, describe method for providing wastewater treatment:			
_				
12	. a. Does the project site contain, or is it substantially contiguous to, a building, archaeological site, or distri	ct	NO	YES
wł	nich is listed on the National or State Register of Historic Places, or that has been determined by the			
	ommissioner of the NYS Office of Parks, Recreation and Historic Preservation to be eligible for listing on the ate Register of Historic Places?	2		
"				
are	b. Is the project site, or any portion of it, located in or adjacent to an area designated as sensitive for chaeological sites on the NY State Historic Preservation Office (SHPO) archaeological site inventory?		V	
13	a. Does any portion of the site of the proposed action, or lands adjoining the proposed action, contain		NO	YES
	wetlands or other waterbodies regulated by a federal, state or local agency?			V
	b. Would the proposed action physically alter, or encroach into, any existing wetland or waterbody?			V
	Yes, identify the wetland or waterbody and extent of alterations in square feet or acres:			
tha	posed work includes alteration of unnamed stream (NHD:846-136) which is classified as a class "C" Stream. Alteration is l n_011 acres_All disturbance and alteration will be in accordance with NYSDEC Guidelines for work in and around streams eambanks.	ess _and		
-				

14. Identify the typical habitat types that occur on, or are likely to be found on the project site. Check all that apply:		
Shoreline Forest Agricultural/grasslands Early mid-successional		
✓ Wetland Urban ✓ Suburban		
15. Does the site of the proposed action contain any species of animal, or associated habitats, listed by the State or	NO	YES
Federal government as threatened or endangered?	✓	
16. Is the project site located in the 100-year flood plan?	NO	YES
	$ \checkmark $	
17. Will the proposed action create storm water discharge, either from point or non-point sources?	NO	YES
If Yes,	$ \checkmark $	
a. Will storm water discharges flow to adjacent properties?	√	
 b. Will storm water discharges be directed to established conveyance systems (runoff and storm drains)? If Yes, briefly describe: 	V	
Tres, oneny describe.	SI II	
18. Does the proposed action include construction or other activities that would result in the impoundment of water	NO	YES
or other liquids (e.g., retention pond, waste lagoon, dam)? If Yes, explain the purpose and size of the impoundment:		
If Tes, explain the purpose and size of the impoundment.	V	
19. Has the site of the proposed action or an adjoining property been the location of an active or closed solid waste	NO	YES
management facility? If Yes, describe:		
The control of the co		
20.Has the site of the proposed action or an adjoining property been the subject of remediation (ongoing or	NO	YES
completed) for hazardous waste? If Yes, describe:		
If it's, describe.	V	
A CERTIFICATION AT THE INFORMATION PROVIDED A POWE IS TRUE AND ACCURATE TO THE D	EST OF	7
I CERTIFY THAT THE INFORMATION PROVIDED ABOVE IS TRUE AND ACCURATE TO THE B MY KNOWLEDGE		r
Applicant/sponsor/name: Amy Grande Date: 2023.09.	05	
Signature: Title: Director of Real Property		

EAF Mapper Summary Report



Part 1 / Question 7 [Critical Environmental Area]	No
Part 1 / Question 12a [National or State Register of Historic Places or State Eligible Sites]	No
Part 1 / Question 12b [Archeological Sites]	No
Part 1 / Question 13a [Wetlands or Other Regulated Waterbodies]	Yes - Digital mapping information on local and federal wetlands and waterbodies is known to be incomplete. Refer to EAF Workbook.
Part 1 / Question 15 [Threatened or Endangered Animal]	No
Part 1 / Question 16 [100 Year Flood Plain]	No
Part 1 / Question 20 [Remediation Site]	No

Agency Use Uniy [11 applicable]				
Project:	Parrish Rd.			
Date:	2023.07.31			

Short Environmental Assessment Form Part 2 - Impact Assessment

Part 2 is to be completed by the Lead Agency.

Answer all of the following questions in Part 2 using the information contained in Part 1 and other materials submitted by the project sponsor or otherwise available to the reviewer. When answering the questions the reviewer should be guided by the concept "Have my responses been reasonable considering the scale and context of the proposed action?"

		No, or small impact may occur	Moderate to large impact may occur
1.	Will the proposed action create a material conflict with an adopted land use plan or zoning regulations?	V	
2.	Will the proposed action result in a change in the use or intensity of use of land?	✓	
3.	Will the proposed action impair the character or quality of the existing community?	✓	
4.	Will the proposed action have an impact on the environmental characteristics that caused the establishment of a Critical Environmental Area (CEA)?	V	
5.	Will the proposed action result in an adverse change in the existing level of traffic or affect existing infrastructure for mass transit, biking or walkway?	V	
6.	Will the proposed action cause an increase in the use of energy and it fails to incorporate reasonably available energy conservation or renewable energy opportunities?	✓	
7.	Will the proposed action impact existing: a. public / private water supplies?	✓	
	b. public / private wastewater treatment utilities?	✓	
8.	Will the proposed action impair the character or quality of important historic, archaeological, architectural or aesthetic resources?	V	
9.	Will the proposed action result in an adverse change to natural resources (e.g., wetlands, waterbodies, groundwater, air quality, flora and fauna)?	V	
10.	Will the proposed action result in an increase in the potential for erosion, flooding or drainage problems?	V	
11.	Will the proposed action create a hazard to environmental resources or human health?	✓	

Q.	1		4.4	
Project:	Parris	h Rd		
Date:	2023.0	07.31		

Short Environmental Assessment Form Part 3 Determination of Significance

For every question in Part 2 that was answered "moderate to large impact may occur", or if there is a need to explain why a particular element of the proposed action may or will not result in a significant adverse environmental impact, please complete Part 3. Part 3 should, in sufficient detail, identify the impact, including any measures or design elements that have been included by the project sponsor to avoid or reduce impacts. Part 3 should also explain how the lead agency determined that the impact may or will not be significant. Each potential impact should be assessed considering its setting, probability of occurring, duration, irreversibility, geographic scope and magnitude. Also consider the potential for short-term, long-term and cumulative impacts.

The only impacts determined on Part 1 of the EAF indicates that the site is on or near wetlands. The proposed action includes work in or on the banks of the unnamed stream (NHD:846-136) which is classified as a class "C" Stream, no other wetlands are present on site. Although, a class C stream is not classified as a protected stream under the Protection of Water Program, Monroe County has started a consultation with the NYS DEC to determine appropriate regulations and work to be performed and will work within all necessary regulations. Accordingly, no or small impacts will occur as all work will be within permitted regulations. No other impacts have been identified.

Accordingly, this proposed action will not result in any significant adverse environmental impacts.

Check this box if you have determined, based on the information and analysis above, and any supporting documentation, that the proposed action may result in one or more potentially large or significant adverse impacts and an environmental impact statement is required.					
Check this box if you have determined, based on the information and analysis above, and any supporting documentation that the proposed action will not result in any significant adverse environmental impacts.					
Monroe County					
Name of Lead Agency	Date				
Adam J. Bello	County Executive				
Print or Type Name of Responsible Officer in Lead Agency	Title of Responsible Officer				
Signature of Responsible Officer in Lead Agency	Signature of Preparer (if different from Responsible Officer)				



Office of the County Executive

Monroe County, New York

Adam J. Bello
County Executive

OFFICIAL FILE COPY

No. 239279

Not to be removed from the Office of the Legislature Of Monroe County

-1

Committee Assignment

WAYS & MEANS

To The Honorable Monroe County Legislature 407 County Office Building

Rochester, New York 14614

Subject:

Authorize the Acquisition of Easements in Real Property for the Parrish Road Drainage

September 8, 2023

Improvement Project in the Town of Mendon

Honorable Legislators:

I recommend that Your Honorable Body authorize the acquisition of easements for the Parrish Road Drainage Improvement Project in the Town of Mendon from the property owners described as follows:

Parcel	<u>Owner</u>	Amount
Map 3	Charles F. Gruschow	
Parcel 1 PE 486 sf	Glory Ann Gruschow	\$700
Parcel 2 TE 9,942 sf	63 Parrish Road	\$800
T.A. # 230.01-1-25	Honeoye Falls, NY 14472	
Town of Mendon	•	

The specific legislative action required is to authorize the County Executive, or his designee, to acquire the referenced easements and execute all documents necessary for the Parrish Road Drainage Improvement Project at the tax identification numbers identified above, in the Town of Mendon by contract and/or the Eminent Domain Procedure Law, along with any amendments for unanticipated damages, within the total capital fund(s) appropriation.

The provisions of the New York State Environmental Quality Review Act shall be complied with prior to Your Honorable Body undertaking, funding, or approving the action requested in this referral.

Funding for this acquisition, consistent with authorized uses, is included in capital fund 1909 and any other capital fund(s) created for the same intended purpose. No additional net County support is required in the current Monroe County budget.

The records in the Office of the Monroe County Treasury have indicated that the individual property owner(s) listed above do not owe any delinquent Monroe County property taxes.

I recommend that this matter be referred to the appropriate committee(s) for favorable action by Your Honorable Body.

Adam I Bello

Monroe County Executive



Office of the County Executive

Monroe County, New York

Adam J. Bello County Executive

OFFICIAL FILE COPY

Not to be removed from the Office of the Legislature Of Monroe County

Committee Assignment

ENV. & PUB. WORKS L

September 8, 2023

To The Honorable Monroe County Legislature 407 County Office Building Rochester, New York 14614

Subject:

Classification of Action and Determination of Significance Pursuant to the State Environmental Quality Review Act for the Acquisition of Permanent Easements for the Calkins Road Traffic Signal at Calkins Road and 745 Calkins Road in the Town of Henrietta

Honorable Legislators:

I recommend that Your Honorable Body determine whether the acquisition of the following permanent easements for the Calkins Road Traffic Signal at Calkins Road and 745 Calkins Road in the Town of Henrietta may have a significant adverse impact on the environment pursuant to the State Environmental Quality Review Act ("SEQRA"):

Parcel	<u>Owner</u>	Amount
Map 53 Parcel 1 PE 848 SF T.A. #176.05-1-59.22 Town of Henrietta	2695 Commercial LLC 7 Van Auker St Rochester, NY 14608	\$1
Map 54 Parcel 1 PE 437 SF T.A. # 176.06-1-75.001 Town of Henrietta	Wegmans Food Markets Inc PO Box 24470 Rochester, NY 14624	\$1

Acquisition of permanent easements for the Calkins Road Traffic Signal at Calkins Road & 745 Calkins Road in the Town of Henrietta has been preliminarily classified as an Unlisted action. The SEQRA regulations found at 6 NYCRR Part 617 requires that no agency shall carry out or approve an Action until it has complied with the requirements of SEQRA.

The specific legislative actions required are:

- Determine that the acquisition of permanent easements for the Calkins Road Traffic Signal at Calkins Road and 745 Calkins Road in the Town of Henrietta is an Unlisted Action.
- 2. Make a determination of significance regarding the acquisition of permanent easements for the Calkins Road Traffic Signal at Calkins Road and 745 Calkins Road in the Town of Henrietta pursuant to 6 NYCRR § 617.7.
- 3. Authorize the County Executive, or his designee, to take such actions to comply with the requirements of the State Environmental Quality Review Act, including without limitation, the execution of documents and the filing, distribution and publication of the documents required under the State Environmental Quality Review Act, and any other actions to implement the intent of this resolution

This designation will have no impact on the revenues or expenditures of the current Monroe County budget.

I recommend that this matter be referred to the appropriate committee(s) for favorable action by Your Honorable Body.

Adam J. Bello

Monroe County Executive

AJB:db

Short Environmental Assessment Form Part 1 - Project Information

Instructions for Completing

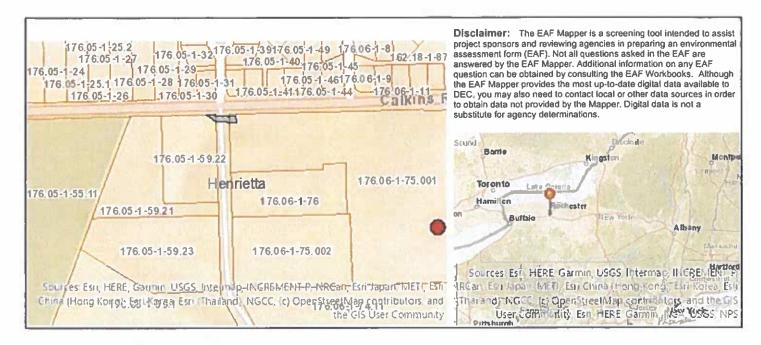
Part 1 – Project Information. The applicant or project sponsor is responsible for the completion of Part 1. Responses become part of the application for approval or funding, are subject to public review, and may be subject to further verification. Complete Part 1 based on information currently available. If additional research or investigation would be needed to fully respond to any item, please answer as thoroughly as possible based on current information.

Complete all items in Part 1. You may also provide any additional information which you believe will be needed by or useful to the lead agency; attach additional pages as necessary to supplement any item.

Part 1 – Project and Sponsor Information			
Name of Action or Project:			
Traffic Signai #225 Permanent Easements			
Project Location (describe, and attach a location map):			
745 Calkins Road and Fair Street			
Brief Description of Proposed Action:	<u> </u>		
Authorize the acquisition of Permanent Easements for the Calkins Road Traffic Signal at 745	Calkins Road in the Town of h	denrietta.	
Name of Applicant or Sponsor:	Telephone: 585-753-2023	3	
Monroe County	Monroe County E-Mail: PatrickGooch@monroecounty.gov		
Address:			
39 West Main Street			
City/PO: Rochester	State: NY	Zip Code: 14614	
1. Does the proposed action only involve the legislative adoption of a plan, loc	al law, ordinance,	NO YES	
administrative rule, or regulation? If Yes, attach a narrative description of the intent of the proposed action and the may be affected in the municipality and proceed to Part 2. If no, continue to que		at 🗸 🗌	
2. Does the proposed action require a permit, approval or funding from any oth		NO YES	
If Yes, list agency(s) name and permit or approval:		V	
a. Total acreage of the site of the proposed action? b. Total acreage to be physically disturbed? c. Total acreage (project site and any contiguous properties) owned or controlled by the applicant or project sponsor?	23.56 acres 0.029 acres 23.56 acres		
4. Check all land uses that occur on, are adjoining or near the proposed action:			
5. Urban Rural (non-agriculture) Industrial V Commerc	ial 🔽 Residential (subu	rban)	
Forest Agriculture Aquatic Other(Sp.	ecify):		
Parkland			

5.	Is the proposed action,	NO	YES	N/A
	a. A permitted use under the zoning regulations?			V
	b. Consistent with the adopted comprehensive plan?			√
6	Is the proposed action consistent with the predominant character of the existing built or natural landscape?	,	NO	YES
0.	is the proposed denon consistent with the prodominant statutes. Of the street, of the street, or		\checkmark	
7.	Is the site of the proposed action located in, or does it adjoin, a state listed Critical Environmental Area?		NO	YES
IfY	es, identify:		\checkmark	
8.	Will the proposed action result in a substantial increase in traffic above present levels?		NO	YES
			\checkmark	
	b. Are public transportation services available at or near the site of the proposed action?		V	
	c. Are any pedestrian accommodations or bicycle routes available on or near the site of the proposed action?		\checkmark	
9.	Does the proposed action meet or exceed the state energy code requirements?		NO	YES
If th	e proposed action will exceed requirements, describe design features and technologies:			
0703.2			\checkmark	
10.	Will the proposed action connect to an existing public/private water supply?		NO	YES
	If No, describe method for providing potable water:			
			V	
11.	Will the proposed action connect to existing wastewater utilities?	•	NO	YES
	If No, describe method for providing wastewater treatment:			_
			V	
12.	a. Does the project site contain, or is it substantially contiguous to, a building, archaeological site, or distri	ct	NO	YES
whi	ch is listed on the National or State Register of Historic Places, or that has been determined by the nmissioner of the NYS Office of Parks, Recreation and Historic Preservation to be eligible for listing on the		V	\sqcap
	e Register of Historic Places?			 _
arch	b. Is the project site, or any portion of it, located in or adjacent to an area designated as sensitive for naeological sites on the NY State Historic Preservation Office (SHPO) archaeological site inventory?			
13.	a. Does any portion of the site of the proposed action, or lands adjoining the proposed action, contain wetlands or other waterbodies regulated by a federal, state or local agency?		NO	YES
	b. Would the proposed action physically alter, or encroach into, any existing wetland or waterbody?			
101				
111 X	es, identify the wetland or waterbody and extent of alterations in square feet or acres:			
—				

14. Identify the typical habitat types that occur on, or are likely to be found on the project site. Check all that apply:		
Shoreline Forest Agricultural/grasslands Early mid-successional		
☐ Wetland ☐ Urban ☑ Suburban		
15. Does the site of the proposed action contain any species of animal, or associated habitats, listed by the State or	NO	YES
Federal government as threatened or endangered?	V	
16. Is the project site located in the 100-year flood plan?	NO	YES
	V	
17. Will the proposed action create storm water discharge, either from point or non-point sources?	NO	YES
If Yes,	$ \mathbf{V} $	
a. Will storm water discharges flow to adjacent properties?	V	
b. Will storm water discharges be directed to established conveyance systems (runoff and storm drains)? If Yes, briefly describe:	V	
It les, blichy describe.		
18. Does the proposed action include construction or other activities that would result in the impoundment of water	NO	YES
or other liquids (e.g., retention pond, waste lagoon, dam)? If Yes, explain the purpose and size of the impoundment:		
If 1 cs, explain the purpose and size of the impoundment.		
19. Has the site of the proposed action or an adjoining property been the location of an active or closed solid waste management facility?	NO	YES
If Yes, describe:		
		_
20. Has the site of the proposed action or an adjoining property been the subject of remediation (ongoing or	NO	YES
completed) for hazardous waste? If Yes, describe:		
ACI2		
I CERTIFY THAT THE INFORMATION PROVIDED ABOVE IS TRUE AND ACCURATE TO THE B MY KNOWLEDGE	EST OF	r
Applicant/sponsor/name: Monroe County Date: 2023.09.0	5	
Signature:	s	



Part 1 / Question 7 [Critical Environmental Area]	No
Part 1 / Question 12a [National or State Register of Historic Places or State Eligible Sites]	No
Part 1 / Question 12b [Archeological Sites]	Yes
Part 1 / Question 13a [Wetlands or Other Regulated Waterbodies]	No
Part 1 / Question 15 [Threatened or Endangered Animal]	No
Part 1 / Question 16 [100 Year Flood Plain]	No
Part 1 / Question 20 [Remediation Site]	No

Agency Us	e Only	IIf ap	plicable
-----------	--------	--------	----------

Project:	Traffic Signal #225	
Date:	2023.07.24	

Short Environmental Assessment Form Part 2 - Impact Assessment

Part 2 is to be completed by the Lead Agency.

Answer all of the following questions in Part 2 using the information contained in Part 1 and other materials submitted by the project sponsor or otherwise available to the reviewer. When answering the questions the reviewer should be guided by the concept "Have my responses been reasonable considering the scale and context of the proposed action?"

		No, or small impact may occur	Moderate to large impact may occur
1.	Will the proposed action create a material conflict with an adopted land use plan or zoning regulations?	✓	
2.	Will the proposed action result in a change in the use or intensity of use of land?	✓	
3.	Will the proposed action impair the character or quality of the existing community?	V	
4.	Will the proposed action have an impact on the environmental characteristics that caused the establishment of a Critical Environmental Area (CEA)?	V	
5.	Will the proposed action result in an adverse change in the existing level of traffic or affect existing infrastructure for mass transit, biking or walkway?	\	
6.	Will the proposed action cause an increase in the use of energy and it fails to incorporate reasonably available energy conservation or renewable energy opportunities?	✓	
7.	Will the proposed action impact existing: a. public / private water supplies?	V	
	b. public / private wastewater treatment utilities?	√	
8.	Will the proposed action impair the character or quality of important historic, archaeological, architectural or aesthetic resources?	V	
9.	Will the proposed action result in an adverse change to natural resources (e.g., wetlands, waterbodies, groundwater, air quality, flora and fauna)?	V	
10.	Will the proposed action result in an increase in the potential for erosion, flooding or drainage problems?	V	
11.	Will the proposed action create a hazard to environmental resources or human health?	√	

Agen	су	Use	0	nly	[If	ap	plic	abl	e]
oiect:									

Date: 2023.07.24

Short Environmental Assessment Form Part 3 Determination of Significance

For every question in Part 2 that was answered "moderate to large impact may occur", or if there is a need to explain why a particular element of the proposed action may or will not result in a significant adverse environmental impact, please complete Part 3. Part 3 should, in sufficient detail, identify the impact, including any measures or design elements that have been included by the project sponsor to avoid or reduce impacts. Part 3 should also explain how the lead agency determined that the impact may or will not be significant. Each potential impact should be assessed considering its setting, probability of occurring, duration, irreversibility, geographic scope and magnitude. Also consider the potential for short-term, long-term and cumulative impacts.

The environmental mapper indicates the site is located in or adjacent to an area designated as sensitive for archaeological sites on the State Historic Preservation Office (SHPO) archaeological site inventory. Upon review of the NYS Culturally Resource Information System (CRIS) for archaeologically sensitive areas within the project area it appears archaeologically sensitive areas are adjacent to and not within the permanent easement being acquired. Additionally, the permanent easement is adjacent to the right-of-way of the road and existing commercial development, both of which are previously disturbed areas.

Accordingly, the acquisition of a permanent easement along Calkins Road for traffic signal #225 will not result in any significant adverse environmental impacts.

that the proposed action may result in one or more pote environmental impact statement is required.			
Check this box if you have determined, based on the information and analysis above, and any supporting documentation that the proposed action will not result in any significant adverse environmental impacts.			
Monroe County	8		
Name of Lead Agency	Date		
Adam J. Bello	County Executive		
Print or Type Name of Responsible Officer in Lead Agency	Title of Responsible Officer		
Signature of Responsible Officer in Lead Agency	Signature of Preparer (if different from Responsible Officer)		

PRINT FORM



Monroe County, New York

Adam J. Bello County Executive

OFFICIAL FILE COPY

No. 239231

Not to be removed from the Office of the Legislature Of Monroe County

Committee Assignment

WAYS & MEANS

To The Honorable Monroe County Legislature 407 County Office Building Rochester, New York 14614

Subject:

Authorize the Acquisition of Permanent Easements for the Calkins Road Traffic Signal at

September 8, 2023

Calkins Road and 745 Calkins Road in the Town of Henrietta

Honorable Legislators:

I recommend that Your Honorable Body authorize the acquisition of permanent easements for the Calkins Road Traffic Light at Calkins Road and 745 Calkins Road in the Town of Henrietta from the property owners described as follows:

Parcel	Owner	Amount
Map 53		
Parcel 1 PE 848 SF	2695 Commercial LLC	\$1
T.A. #176.05-1-59.22	7 Van Auker St	
Town of Henrietta	Rochester, NY 14608	
Map 54	Wegmans Food Markets Inc	
Parcel 1 PE 437 SF	PO Box 24470	\$1
T.A. # 176.06-1-75.001	Rochester, NY 14624	
Town of Henrietta		

The specific legislative action required is to authorize the County Executive, or his designee, to acquire the referenced easements and execute all documents necessary for the permanent easements to be acquired at the tax identification numbers identified above, in the Town of Henrietta by contract and/or the Eminent Domain Procedure Law, along with any amendments for unanticipated damages, within the total capital fund(s) appropriation.

The provisions of the New York State Environmental Quality Review Act shall be complied with prior to Your Honorable Body undertaking, funding, or approving the action requested in this referral.

Funding for this acquisition is included in the 2023 operating budget of the Department of Transportation, road fund 9002, funds center 8004030000, Signal Maintenance & Operations. No additional net County support is required in the current Monroe County budget.

Monroe County Legislature September 8, 2023 Page 2

The records in the Office of the Monroe County Treasury have indicated that the individual property owner(s) listed above do not owe any delinquent Monroe County property taxes.

I recommend that this matter be referred to the appropriate committee(s) for favorable action by Your Honorable Body.

incerely

Adam J. Bello



Monroe County, New York

September 8, 2023

Adam J. Bello
County Executive

OFFICIAL FILE COPY No. 230202

Not to be ressoved from the Office of the Legislature Of Monroe County

Committee Assignment

ENV. & PUB. WORKS.L

To The Honorable Monroe County Legislature 407 County Office Building

Rochester, New York 14614

Subject:

Classification of Action and Determination of Significance Pursuant to the State Environmental Quality Review Act for the Acquisition of Easements and Abandonment and Transfer of Surplus North Hamlin Road Right-of-Way for the North Hamlin Road Bridge Project in the Town of Hamlin

Honorable Legislators:

I recommend that Your Honorable Body determine whether the acquisition of easements and abandonment and transfer of surplus North Hamlin Road right-of-way for the North Hamlin Road Bridge Project in the Town of Hamlin may have a significant adverse impact on the environment pursuant to the State Environmental Quality Review Act ("SEQRA"). This action includes the acquisition of easements and abandonment and transfer of approximately 0.1090 acre of surplus North Hamlin Road right-of-way and the acceptance of 0.290 acre permanent easement and 0.113 temporary easement for highway purposes, described as follows:

Parcel	Offeror	Amount
Map 1 Parcel 1 PE 0.072 Acres Parcel 2 TE 0.013 Acres 2160 North Hamlin Road T.A. # 006.03-2-12.1 Town of Hamlin	James L. Metcalf and Joanne M. Metcalf 2160 North Hamlin Road Hamlin, NY 14464	\$900 \$100
Map 2 Parcel 1 PE 0.218 Acres Parcel 2 TE 0.100 Acres 2274 North Hamlin Road T.A. # 006.03-2-14.11 Town of Hamlin	Christopher T. Sturm and Tracy L. Sturm 2274 North Hamlin Road Hamlin, NY 14464	\$2,600 \$200
Parcel	Grantee	Amount
Abandonment Map 3 Parcel 1 Fee 0.055 Acres 2160 North Hamlin Road T.A. # 006.03-2-12.1 Town of Hamlin	James L. Metcalf and Joanne M. Metcalf 2160 North Hamlin Road Hamlin, NY 14464	\$1

Abandonment Map 4 Parcel 1 PE 0.540 Acres T.A. # 006.03-2-14.11 Town of Hamlin Christopher T. Sturm and Tracy L. Sturm 2274 North Hamlin Road Hamlin, New York 14464 \$1

The acquisition of easements and abandonment and transfer of surplus North Hamlin Road right-of-way located at the addresses identified above in the Town of Hamlin have been preliminarily classified as an Unlisted Action. The SEQRA regulations found at 6 NYCRR Part 617 requires that no agency shall carry out or approve an Action until it has complied with the requirements of SEQRA.

The specific legislative actions required are:

- 1. Determine that the acquisition of easements and abandonment and transfer of surplus North Hamlin Road right-of-way located at the above listed addresses in the Town of Hamlin is an Unlisted action.
- 2. Make a determination of significance regarding the acquisition of easements and abandonment and transfer of surplus North Hamlin Road right-of-way identified above in the Town of Hamlin pursuant to 6 NYCRR 617.7.
- 3. Authorize the County Executive, or his designee, to take such actions to comply with the requirements of the State Environmental Quality Review Act, including without limitation, the execution of documents and the filing, distribution and publication of the documents required under the State Environmental Quality Review Act, and any other actions to implement the intent of this resolution.

This designation will have no impact on the revenues or expenditures of the current Monroe County budget.

I recommend that this matter be referred to the appropriate committee(s) for favorable action by Your Honorable Body.

Adam J. Bello

Short Environmental Assessment Form Part 1 - Project Information

Instructions for Completing

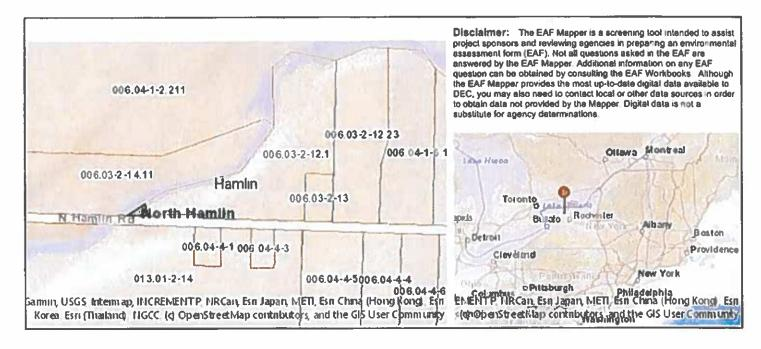
Part 1 – Project Information. The applicant or project sponsor is responsible for the completion of Part 1. Responses become part of the application for approval or funding, are subject to public review, and may be subject to further verification. Complete Part 1 based on information currently available. If additional research or investigation would be needed to fully respond to any item, please answer as thoroughly as possible based on current information.

Complete all items in Part 1. You may also provide any additional information which you believe will be needed by or useful to the lead agency; attach additional pages as necessary to supplement any item.

Part 1 – Project and Sponsor Information		
Name of Action or Project:		
North Hamlin Road Bridge Project		
Project Location (describe, and attach a location map):		
North Hamlin Road In th Town of Hamlin		
Brief Description of Proposed Action:		
Acquisition of interests in real property related to the North Hamlin Road Bridge Project in the T will be acquired for 2160 North Hamlin Road and 2274 North Hamlin Road. These easements a necessary for construction and maintenance.	own of Hamlin. Temporary a are part of a bridge improven	and permanent easements ment project and are
Name of Applicant or Sponsor:	Telephone: 585-753-1233	
	Telephone, 505-755-1255	·
Monroe County	E-Mail: amygrande@mon	roecounty.gov
Address:		
39 West Main St		
City/PO:	State: NY	Zip Code: 14614
1. Does the proposed action only involve the legislative adoption of a plan, local	law, ordinance,	NO YES
administrative rule, or regulation? If Yes, attach a narrative description of the intent of the proposed action and the en may be affected in the municipality and proceed to Part 2. If no, continue to quest		at 🗸
2. Does the proposed action require a permit, approval or funding from any other		NO YES
If Yes, list agency(s) name and permit or approval:		
a. Total acreage of the site of the proposed action? b. Total acreage to be physically disturbed? c. Total acreage (project site and any contiguous properties) owned or controlled by the applicant or project sponsor?	0.0938 acres 0 acres	
4. Check all land uses that occur on, are adjoining or near the proposed action:		
5. Urban Rural (non-agriculture) Industrial Commercia	Residential (subu	rban)
Forest Agriculture Aquatic Other(Spec	ify):	
Parkland		

5.	Is the proposed action,	NO	YES	N/A
	a. A permitted use under the zoning regulations?			V
	b. Consistent with the adopted comprehensive plan?			V
6.	Is the proposed action consistent with the predominant character of the existing built or natural landscape?		NO	YES
7.	Is the site of the proposed action located in, or does it adjoin, a state listed Critical Environmental Area?		NO	YES
163	es, identify:			
			V	Ш
8.	a. Will the proposed action result in a substantial increase in traffic above present levels?		NO	YES
	b. Are public transportation services available at or near the site of the proposed action?			片
	c. Are any pedestrian accommodations or bicycle routes available on or near the site of the proposed action?		V	
9.			NO	YES
Ift	he proposed action will exceed requirements, describe design features and technologies:			
			V	
10.	Will the proposed action connect to an existing public/private water supply?		NO	YES
_	If No, describe method for providing potable water:		V	
11.	Will the proposed action connect to existing wastewater utilities?	_	NO	YES
	If No, describe method for providing wastewater treatment:			
_			M	
	a. Does the project site contain, or is it substantially contiguous to, a building, archaeological site, or distri	ct	NO	YES
	ich is listed on the National or State Register of Historic Places, or that has been determined by the mmissioner of the NYS Office of Parks, Recreation and Historic Preservation to be eligible for listing on the	e	V	
	te Register of Historic Places?	~		-
arc	b. Is the project site, or any portion of it, located in or adjacent to an area designated as sensitive for haeological sites on the NY State Historic Preservation Office (SHPO) archaeological site inventory?		V	
13	a. Does any portion of the site of the proposed action, or lands adjoining the proposed action, contain wetlands or other waterbodies regulated by a federal, state or local agency?		NO	YES
	b. Would the proposed action physically alter, or encroach into, any existing wetland or waterbody?			H
If.	Yes, identify the wetland or waterbody and extent of alterations in square feet or acres:		No.	
_				
			181.50	Se 6.75

LA The Control of the second between the terror of the first and the majorite its Charles II that control		
14. Identify the typical habitat types that occur on, or are likely to be found on the project site. Check all that apply:		
Shoreline Forest Agricultural/grasslands Early mid-successional		
☐ Wetland ☐ Urban ☐ Suburban		
15. Does the site of the proposed action contain any species of animal, or associated habitats, listed by the State or	NO	YES
Federal government as threatened or endangered?	V	
16. Is the project site located in the 100-year flood plan?	NO	YES
		V
17. Will the proposed action create storm water discharge, either from point or non-point sources?	NO	YES
If Yes,	\checkmark	
a. Will storm water discharges flow to adjacent properties?	V	
	=	
b. Will storm water discharges be directed to established conveyance systems (runoff and storm drains)? If Yes, briefly describe:	V	Ш
it is, other, describe.		1
18. Does the proposed action include construction or other activities that would result in the impoundment of water	NO	YES
or other liquids (e.g., retention pond, waste lagoon, dam)? If Yes, explain the purpose and size of the impoundment:		
a vod oukrem ma kerkopa ene or ma unkasmamam		
19. Has the site of the proposed action or an adjoining property been the location of an active or closed solid waste	NO	YES
management facility?		
If Yes, describe:		
	النا	الاا
20. Has the site of the proposed action or an adjoining property been the subject of remediation (ongoing or	NO	YES
completed) for hazardous waste?	· · · ·	
If Yes, describe:		
A CORDIGIOU MILLER MADE IN MODELLA MADELLA DE LA COMPANIO DEL COMPANIO DE LA COMPANIO DE LA COMPANIO DEL COMPANIO DE LA COMPANIO DEL COMPANIO DE LA COMPANIO DE LA COMPANIO DE LA COMPANIO DEL COMPANIO DE LA COMPANIO DEL	CT OF	
I CERTIFY THAT THE INFORMATION PROVIDED ABOVE IS TRUE AND ACCURATE TO THE BE MY KNOWLEDGE	oi Ur	
1012	12	`
Applicant/sponsor/pame: Monroe County Date: Date:	2-	
Signature: Title: Director		



Part 1 / Question 7 [Critical Environmental Area]	No
Part 1 / Question 12a [National or State Register of Historic Places or State Eligible Sites]	No
Part 1 / Question 12b [Archeological Sites]	No
Part 1 / Question 13a [Wetlands or Other Regulated Waterbodies]	Yes - Digital mapping information on local and federal wetlands and waterbodies is known to be incomplete. Refer to EAF Workbook.
Part 1 / Question 15 [Threatened or Endangered Animal]	No
Part 1 / Question 16 [100 Year Flood Plain]	Yes
Part 1 / Question 20 [Remediation Site]	No

Agency Use Only [If applicable]

Project:	North Hamlin Road Bridge Project
Date:	2023.09.05

Short Environmental Assessment Form Part 2 - Impact Assessment

Part 2 is to be completed by the Lead Agency.

Answer all of the following questions in Part 2 using the information contained in Part 1 and other materials submitted by the project sponsor or otherwise available to the reviewer. When answering the questions the reviewer should be guided by the concept "Have my responses been reasonable considering the scale and context of the proposed action?"

		No, or small impact may occur	Moderate to large impact may occur
1.	Will the proposed action create a material conflict with an adopted land use plan or zoning regulations?	V	
2.	Will the proposed action result in a change in the use or intensity of use of land?	✓	
3.	Will the proposed action impair the character or quality of the existing community?	✓	
4.	Will the proposed action have an impact on the environmental characteristics that caused the establishment of a Critical Environmental Area (CEA)?	V	
5.	Will the proposed action result in an adverse change in the existing level of traffic or affect existing infrastructure for mass transit, biking or walkway?	V	
6.	Will the proposed action cause an increase in the use of energy and it fails to incorporate reasonably available energy conservation or renewable energy opportunities?	✓	
7.	Will the proposed action impact existing: a. public / private water supplies?	✓	
	b. public / private wastewater treatment utilities?	✓	
8.	Will the proposed action impair the character or quality of important historic, archaeological, architectural or aesthetic resources?	V	
9.	Will the proposed action result in an adverse change to natural resources (e.g., wetlands, waterbodies, groundwater, air quality, flora and fauna)?	V	
10.	Will the proposed action result in an increase in the potential for erosion, flooding or drainage problems?	V	
11.	Will the proposed action create a hazard to environmental resources or human health?	V	

		16 1		
Project:	North	Hamlin	Road	Bric
Date:	2023.	09.05		in a second

Short Environmental Assessment Form Part 3 Determination of Significance

For every question in Part 2 that was answered "moderate to large impact may occur", or if there is a need to explain why a particular element of the proposed action may or will not result in a significant adverse environmental impact, please complete Part 3. Part 3 should, in sufficient detail, identify the impact, including any measures or design elements that have been included by the project sponsor to avoid or reduce impacts. Part 3 should also explain how the lead agency determined that the impact may or will not be significant. Each potential impact should be assessed considering its setting, probability of occurring, duration, irreversibility, geographic scope and magnitude. Also consider the potential for short-term, long-term and cumulative impacts.

Part 1 of the EAF indicates the site contains or is near a 100 Year Flood Plan and Wetlands. The culvert that is the subject of this action runs over Sandy Creek, which is classified as a wetland. No other wetlands are indicated by the EAF Mapper or State and Federal Records.

The action is for the acquisition of easements, rehabilitation or reconstruction of existing culverts. Replacement, rehabilitation, and reconstruction of existing structures are generally Type II Actions that have no significant adverse impacts on the environment. The acquisition of interests is limited to easements, temporary and permanent, for bridge improvements and future maintenance. This action is generally a Type II action and all changes or disturbance will be temporary or subject to permitting authorities such as the NYS Department of Environmental Conservation. Any bridge improvement work will be subject to all permit regulations and limitations as applicable for this site. Acquisition of easements are limited to bridge improvements and maintenance and will not result in any significant adverse environmental impacts.

that the proposed action may result in one or more pote environmental impact statement is required.	rmation and analysis above, and any supporting documentation, entially large or significant adverse impacts and an rmation and analysis above, and any supporting documentation, adverse environmental impacts.
Monroe County	
Name of Lead Agency	Date
Adam J. Bello	County Executive
Print or Type Name of Responsible Officer in Lead Agency	Title of Responsible Officer
Signature of Responsible Officer in Lead Agency	Signature of Preparer (if different from Responsible Officer)



Monroe County, New York

Adam J. Bello
County Executive

September 8, 2023

No. 230283

Not to be removed from the Office of the Legislature Of Monroe County

Committee Assignment

WAYS & MEANS -L

To The Honorable Monroe County Legislature 407 County Office Building Rochester, New York 14614

Subject:

Authorize the Acquisition of Easements and Abandonment and Transfer of Surplus North Hamlin Road Right-of-Way for the North Hamlin Road Bridge Project in the Town of Hamlin

Honorable Legislators:

I recommend that Your Honorable Body authorize the acquisition of easements and abandonment and transfer of approximately 0.1090 acre of surplus North Hamlin Road right-of-way pursuant to Section 118-a of the New York State Highway Law and the acceptance of 0.290 acre permanent easement and 0.113 temporary easement for highway purposes, described as follows:

Parcel	Offeror	Amount
Map 1 Parcel 1 PE 0.072 Acres Parcel 2 TE 0.013 Acres 2160 North Hamlin Road T.A. # 006.03-2-12.1 Town of Hamlin	James L. Metcalf and Joanne M. Metcalf 2160 North Hamlin Road Hamlin, NY 14464	\$900 \$100
Map 2 Parcel 1 PE 0.218 Acres Parcel 2 TE 0.100 Acres 2274 North Hamlin Road T.A. # 006.03-2-14.11 Town of Hamlin	Christopher T. Sturm and Tracy L. Sturm 2274 North Hamlin Road Hamlin, NY 14464	\$2,600 \$200
Parcel	Grantee	Amount
Abandonment Map 3 Parcel 1 Fee 0.055 Acres 2160 North Hamlin Road T.A. # 006.03-2-12.1 Town of Hamlin	James L. Metcalf and Joanne M. Metcalf 2160 North Hamlin Road Hamlin, NY 14464	\$1

Abandonment Map 4 Parcel 1 PE 0.540 Acres T.A. # 006.03-2-14.11 Town of Hamlin Christopher T. Sturm and Tracy L. Sturm 2274 North Hamlin Road Hamlin, New York 14464 \$1

The specific legislative action required is to authorize the County Executive, or his designee, to authorize the abandonment and transfer of approximately 0.1090 acre of surplus North Hamlin Road right-of-way pursuant to Section 118-a of the New York State Highway Law, the acceptance of 0.153 acre permanent easement and temporary easement for highway purposes at 2160 North Hamlin Road and 2274 North Hamlin Road, at the tax identification numbers identified above, in the Town of Hamlin and to execute all documents necessary for the conveyances.

The provisions of the New York State Environmental Quality Review Act shall be complied with prior to Your Honorable Body undertaking, funding, or approving the action requested in this referral.

Funding for this project, consistent with authorized uses, is included in capital fund 2022 and any other capital fund(s) created for the same intended purpose. No additional net County support is required in the current Monroe County budget.

The records in the Office of the Monroe County Treasury have indicated that the individual property owners listed above do not owe any delinquent Monroe County property taxes.

I recommend that this matter be referred to the appropriate committee(s) for favorable action by Your Honorable Body.

wither



Monroe County, New York

Adam J. Bello
County Executive

September 8, 2023

No. 230204

Not to be reserved from the Office of the Legislature Of Monroe County

Committee Assignment

PLAN & EC DEV -L WAYS & MEANS

To The Honorable Monroe County Legislature 407 County Office Building Rochester, New York 14614

Subject: Amend Resolution 155 of 2021 to Extend the Time Period of the Contract with the County of Monroe Industrial Development Agency and Authorize a Contract with LaBella Associates, D.P.C. for Professional Services for the Monroe County Agricultural and Farmland Protection Plan

Honorable Legislators:

I recommend that Your Honorable Body amend Resolution 155 of 2021 to extend the time period of the contract with the County of Monroe Industrial Development Agency through October 31, 2026 and authorize a contract with LaBella Associates, D.P.C. in the amount of \$60,000 for professional consulting services for the Monroe County Agricultural and Farmland Protection Plan for the period of November 1, 2023 through October 31, 2024, with the option to extend for two (2) additional one (1) year terms at no additional cost.

Monroe County's last Agricultural and Farmland Protection Plan was adopted over 20 years ago. An updated Agricultural and Farmland Protection Plan will be a blueprint that guides decision-making for the County, municipalities, landowners, farmers, farm support agencies and organizations, and business owners to ensure that farming continues as a way of life for Monroe County residents and that county residents can enjoy the benefits that come from having valuable, highly productive farmland within Monroe County. The Plan will focus on updating the County's 1999 Agriculture and Farmland Protection Plan as well as developing a soil-to-table system approach to agriculture and farmland protection.

A Request for Proposals was issued for this contract and LaBella Associates, D.P.C. was the successful respondent.

The specific legislative actions required are:

- 1. Amend Resolution 155 of 2021 to extend the time period of the contract with the County of Monroe Industrial Development Agency through October 31, 2026.
- 2. Authorize the County Executive, or his designee, to execute a contract, and any amendments thereto, with LaBella Associates, D.P.C., 300 State Street, Suite 201, Rochester, NY 14614, in the amount of \$60,000 for professional consulting services for the Monroe County Agricultural and Farmland Protection Plan for the period of November 1, 2023 through October 31, 2024, with the option to extend for two (2) additional one (1) year terms at no additional cost.

Monroe County Legislature September 8, 2023 Page 2

Preparing the Plan is a Type II Actions pursuant to 6 NYCRR § 617.5(c)(24) ("information collection including basic data collection and research, water quality and pollution studies, traffic counts, engineering studies, surveys, subsurface investigations and soils studies that do not commit the agency to undertake, fund or approve any Type I or Unlisted action") and (27) ("conducting concurrent environmental, engineering, economic, feasibility and other studies and preliminary planning and budgetary processes necessary to the formulation of a proposal for action, provided those activities do not commit the agency to commence, engage in or approve such action") and is not subject to further review under the State Environmental Quality Review Act.

Funding for this contract is included in the 2023 operating budget of the Department of Planning & Development, general funds 9001 and 9300, Planning Services. No additional net County support is required in the current Monroe County budget.

The records in the Office of the Monroe County Treasury have indicated that LaBella Associates, D.P.C., nor any of its principal officers, owe any delinquent Monroe County property taxes. The principal officers of the firms are:

Steven Metzger, Chief Executive Officer Jeffrey Roloson, President Robert Pepe, Chief Financial Officer Michael Winderl, Chief Operating Office

I recommend that this matter be referred to the appropriate committee(s) for favorable action by Your Honorable Body.

Adam J. Bello



Monroe County, New York

Adam J. Bello
County Executive

September 8, 2023

OFFICIAL FILE COPY

No. 230205

Not to be received from the Office of the Legislature Of Monroe County

Committee Assignment

INTEGOVAL -L
HUMAN SERVICES

WAYS & MEANS

To The Honorable Monroe County Legislature 407 County Office Building Rochester, New York 14614

Subject: Acceptance of a Grant from the New York State Department of Health and Authorize Intermunicipal Agreements for the Tobacco Enforcement Program (f/k/a Adolescent Tobacco

Use Prevention Program)

Honorable Legislators:

I recommend that Your Honorable Body accept a grant from the New York State Department of Health in the amount of \$158,792 and authorize intermunicipal agreements with those listed below in a total amount not to exceed \$60,440 for the Tobacco Enforcement Program (f/k/a Adolescent Tobacco Use Prevention Program) for the period of April 1, 2023 through March 31, 2024.

The purpose of this grant is to prevent the sale of tobacco and vapor products to children under the age of 21. This project involves the participation of the Monroe County Sheriff's Office, the Rochester City Police Department, and the Towns of Brighton, Gates, Greece, Irondequoit, and Webster, and includes compliance investigation, public information, education, and enforcement components. This will be the twenty-eighth year the County has received this grant. This year's funding level is the same amount as the previous twelve month period.

The specific legislative actions required are:

- 1. Authorize the County Executive, or his designee, to accept a \$158,792 grant from, and to execute a contract and any amendments thereto with, the New York State Department of Health for the Tobacco Enforcement Program for the period of April 1, 2023 through March 31, 2024.
- 2. Amend the 2023 operating budget of the Department of Public Health by appropriating the sum of \$158,792 into general fund 9300, funds center 5806010000, Environmental Health Administration.
- 3. Authorize the County Executive, or his designee, to execute intermunicipal agreements, and any amendments thereto, with the City of Rochester, the Towns of Brighton, Gates, Greece, Irondequoit, and Webster, and other subcontractors as necessary for the Tobacco Enforcement Program in a total amount not to exceed \$60,440 for the period of April 1, 2023 through March 31, 2024.

- 4. Authorize the County Executive to appropriate any subsequent years of the grant award in accordance with the grant terms, to reappropriate any unencumbered balances during the grant period according to the grantor requirements, and to make any necessary funding modifications within grant guidelines to meet contractual commitments.
- 5. Should funding of this program be modified or terminated for any reason, the County Executive is hereby authorized to terminate or modify the program and, where applicable, to terminate or abolish some or all positions funded under such program. Any termination or abolishment of positions shall be in accordance with New York State Civil Service Law and, when applicable, the terms of any labor agreement affecting such positions.

This action is a Type II Action pursuant to 6 NYCRR § 617.5(c)(26) ("routine or continuing agency administration and management, not including new programs or major reordering of priorities that may affect the environment") and is not subject to further review under the State Environmental Quality Review Act.

This grant is 100% funded by the New York State Department of Health. No net County support is required in the current Monroe County budget.

I recommend that this matter be referred to the appropriate committee(s) for favorable action by Your Honorable Body.

Adam J. Bello

Monroe County Executive

AJB:db



Monroe County, New York

Adam J. Bello
County Executive

No. 230286

Not to be received from the Office of the Legislature 61 Monroe County

Committee Assignment

HUMAN SERVICES

WAYS & MEANS

September 8, 2023

To The Honorable Monroe County Legislature 407 County Office Building Rochester, New York 14614

Subject:

Acceptance of a Grant from the New York State Office for the Aging and Authorize a

Contract with Lifespan of Greater Rochester, Inc. for the New York State Elder

Abuse Education and Outreach Program

Honorable Legislators:

I recommend that Your Honorable Body accept a grant from the New York State Office for the Aging in the amount of \$745,000 and authorize a contract with Lifespan of Greater Rochester, Inc. in an amount not to exceed \$707,750 to administer the New York State Elder Abuse Education and Outreach Program for the period of October 1, 2023 through September 30, 2024, together with up to four (4) one-year renewals in an amount not to exceed \$707,750 per year.

The purpose of this program is to provide education on how to recognize and intervene in cases of suspected elder abuse, neglect, and financial exploitation; and to support the New York State Coalition on Elder Abuse. Training, which will be provided in an 11-county region (including Cayuga, Genesee, Livingston, Monroe, Ontario, Orleans, Schuyler, Seneca, Wayne, Wyoming, and Yates) and New York City to individuals from professional organizations, including law enforcement, social services, and professionals who work with older adults and their caregivers. This is the eleventh year the County has received this grant. This year's funding represents the same amount as last year.

The New York State Office for the Aging has directed Monroe County to contract with Lifespan of Greater Rochester, Inc. for these services. Please refer to the attached Purchase of Services Information Form for disclosure of information required pursuant to Resolution 223 of 2007, as amended by Resolution 11 of 2008.

The specific legislative actions required are:

1. Authorize the County Executive, or his designee, to accept a \$745,000 grant from, and to execute a contract and any amendments thereto with, the New York State Office for the Aging for the New York State Elder Abuse Education and Outreach Program for the period of October 1, 2023 through September 30, 2024.

- 2. Authorize the County Executive, or his designee, to execute contracts, applications, and any amendments thereto, with Lifespan of Greater Rochester, Inc., 1900 S. Clinton Avenue, Rochester, New York 14618, to provide elder abuse education, outreach, and intervention in an amount not to exceed \$707,750 for the period of October 1, 2023 through September 30, 2024, together with up to four (4) one-year renewals in an amount not to exceed \$707,750 per year.
- 3. Authorize the County Executive to appropriate any subsequent years of the grant award in accordance with the grant terms, to reappropriate any unencumbered balances during the grant period according to the grantor requirements, and to make any necessary funding modifications within the grant guidelines to meet contractual commitments.
- 4. Should funding of this program be modified or terminated for any reason, the County Executive is hereby authorized to terminate or modify the program and where applicable, to terminate or abolish some or all positions funded under such program. Any termination or abolishment of positions shall be in accordance with New York State Civil Service Law and when applicable, the terms of any labor agreement affecting such positions.

This action is a Type II Action pursuant to 6 NYCRR § 617.5(c)(26) ("routine or continuing agency administration and management, not including new programs or major reordering of priorities that may affect the environment") and is not subject to further review under the State Environmental Ouality Review Act.

Funding for this contract is included in the 2023 operating budget of the Monroe County Department of Human Services, Office for the Aging, general fund 9001, funds center 5501010000, Administration and Program Management and funds center 5501050000, Education, Training and Wellness Contracts. No additional net County support is required in the current Monroe County budget.

Lifespan of Greater Rochester, Inc. is a not-for-profit agency, and the records in the Office of the Monroe County Treasury have indicated that it does not owe any delinquent Monroe County property taxes.

I recommend that this matter be referred to the appropriate committee(s) for favorable action by Your Honorable Body.

Adam J. Bello

PURCHASE OF SERVICES INFORMATION FORM Per Resolution 223 of 2007 as amended by Resolution 11 of 2008

Re: Acceptance of a Grant from the New York State Office for the Aging and Authorize a Contract with Lifespan of Greater Rochester, Inc. for the New York State Elder Abuse Education and Outreach Program

Total Served 2021 -2022: Proposed \$ Amt. 2023-2024: 3,427 \$707,750

SECTION I

PROGRAM:

Elder Abuse Education and Outreach Program

CONTRACTOR:

Lifespan of Greater Rochester, Inc., Ann Marie Cook, President/CEO

PROGRAM DESCRIPTION:

This is an eleven county New York State initiative to provide elder abuse education and outreach to the general public, elderly persons, their families and caregivers. The program works to identify and prevent elder abuse, neglect and financial exploitation.

PRIMARY OBJECTIVE(S)/ DELIVERABLES: Identification and prevention of elder abuse through public education and outreach.

PRIMARY PERFORMANCE MEASURE/INDICATOR:

To conduct training to professionals for skill development in recognizing and appropriately intervening in suspected abuse, neglect and exploitation of older adults. Lifespan will conduct professional training in the 11-county Finger Lakes/Western New York area (Cayuga, Genesee, Livingston, Monroe, Ontario, Orleans, Schuyler, Seneca, Wayne, Wyoming and Yates) and throughout New York State, to increase recognition and reporting of elder abuse, neglect and financial exploitation. Lifespan will coordinate and conduct multidisciplinary regional training's throughout the State for Area Agency on Aging (AAA) staff members, their subcontractors, and other government personnel including social services and law enforcement, and other professionals who work with older adults. Lifespan will conduct community presentations to provide public information on elder abuse, neglect and exploitation of older adults in and around Monroe County and throughout New York State.

	Previous Year	Previous Year	Current Year	Current Year Actual
	Projection	Actual	Projection	
Program Year	10/1/21-9/30/22	10/1/21-9/30/22	10/1/22-9/30/23	10/1/22-9/30/23
Total # of	3200	3427	3200	TBD
Participants				
# Successful	3200	3427	3200	TBD
% Successful	100%	100%	100%	

OUTCOME ASSESSMENT METHODOLOGY:

The New York State Office for the Aging collects and monitors data via MCOFA.

BOARD MEMBERS:

Mark McDermott, Vicki Hines, Jane Shukitis, Ralph J. Code, III, Esq., LaRon Rowe, Lucia Acosta-Castillejo, Michael Burke, Jim Condello, Will Carroll, Tere Dominas, Beverly Fair-Brooks, Jarrett Felton, Bob Hartman, Dr. Brian Heppard, Lori Jansen, Michael Kaufman, Cindy Lovetro, John Lynch, Jr., Chris Martusewicz, Dr. Robert McCann, Pennie McNulty, Susan Powell Byrd, Lisa Powers, Dr. Stephen Ryan, Jaime Soley, Yvette Tehan, Roberta Van Winkle, Liz Vega

SECTION II

SOURCE MATERIAL:

Annual Evaluation is on file with the Clerk of the Monroe County Legislature.



Monroe County, New York

Adam J. Bello
County Executive

OFFICIAL FILE COPY

Not to be reserved from the

Office of the Legislature Cf Monroe County

Committee Assignment

HUMAN SERVICES
WAYS & MEANS

September 8, 2023

To The Honorable Monroe County Legislature 407 County Office Building Rochester, New York 14614

Subject:

Acceptance of Funding from the New York State Office of Mental Health and Amend Resolution 393 of 2022, as Amended by Resolution 142 of 2023 and Resolution 225 of 2023, Authorizing Contracts for the Provision of Mental Health, Developmental Disability, and Alcoholism and Substance Abuse Services in 2023 for the Monroe County Office of Mental Health

Honorable Legislators:

I recommend that Your Honorable Body accept funding from the New York State Office of Mental Health ("NYSOMH") in the amount of \$375,000 and amend Resolution 393 of 2022, as amended by Resolution 142 of 2023 and Resolution 225 of 2023, for the provision of Mental Health, Developmental Disability, and Alcoholism and Substance Abuse Services in 2023 from an amount not to exceed \$45,786,225 to an amount not to exceed \$46,161,225 for the period of January 1, 2023, through December 31, 2023.

This previously unallocated NYSOMH funding will be used to increase existing contracted peer support services for the period of January 1, 2023 through December 31, 2023.

Please refer to the attached Purchase of Services Information Form for disclosure of information required pursuant to Resolution 223 of 2007, as amended by Resolution 11 of 2008.

The specific legislative actions required are:

- 1. Authorize the County Executive, or his designee, to accept \$375,000 from, and to execute a contract and any amendments thereto with, the New York State Office of Mental Health for the period of January 1, 2023 through December 31, 2023.
- 2. Amend the 2023 operating budget of the Department of Human Services, Office of Mental Health, by appropriating the sum of \$375,000 into general fund 9001, funds center 5702010000, Mental Health Services.

Amend Resolution 393 of 2022 as amended by Resolution 142 of 2023 and Resolution 225 of 2023 authorizing contracts for the provision of Mental Health, Developmental Disability, and Alcoholism and Substance Abuse Services in 2023 from an amount not to exceed \$45,786,225 to an amount not to exceed \$46,161,225 for the period of January 1, 2023 through December 31, 2023.

This action is a Type II Action pursuant to 6 NYCRR § 617.5(c)(26) ("routine or continuing agency administration and management, not including new programs or major reordering of priorities that may affect the environment") and is not subject to further review under the State Environmental Quality Review Act.

This grant is 100% funded by the New York State Office of Mental Health. No net County support is required in the current Monroe County budget.

I recommend that this matter be referred to the appropriate committee(s) for favorable action by Your Honorable Body.

Adam J. Bello

Monroe County Executive

AJB:db

thachment A - 2019	VENOOR	SOUNCE	2001 COC	
	TOTAL	TOTAL	ADGRAM DESCRIPTION	
(GU-Local Geogrammed Unit Services - TOTAL	+	102.213	and automotic managers to comment expected back Committee (1904)	
(GU Purchitus COORDINATIO CAR, SERVICES, INC.		1	State and revenues received to managing statement and districted in the commentaries of the commentaries o	
La col Georgiament Unit Ferrefunts	37,427	W 3	Staff to support Single Polat of Access (SPON) programs. Anakond Outpatient Tremment Lann Terminists Management (TMS, Royal of equipment Defency (RES) and Founds:	
COGRIDINATED CARE STRANGES, INC. LGG Palgelly Services	\$23/CZ1	8	beevouchen Team (FTT) angrannt.	
151			A STATE OF THE PRODUCTION OF T	
Assertive Community Treatment Treatment Prostruct HOSPITAL OF MODRESTER ADDRESS COMMUNITY HOSPITAL OF MODRESTER ADDRESS COMMUNITY HOSPITAL OF MODRESTER ADDRESS COMMUNITY HOSPITAL OF MODRESS COMMUNITY HOSPITAL OF MODR	75,624	4 4 9	desidents, two fecus is on the depresented at a support to great, the fact of the fecus of the f	
University of Accountry Trainness - Strong They Act and Project Act	213,450	250,674		
CAY CONTRACTOR		- ST	it hadding services are design of 10 work with delation and their families to implement	
COMPTER NOWSTER INC.	SLIM	· <u>· =</u> ·	insprendices gradient to the plan is each peasare for or climinate heachest deficies and	
PATIFICAS, INC.	154,563	p	STREETING AND WAS COLOR OF THE PROPERTY OF THE	
RECOVERY OF HOME EASY	212.00	377.518		
Format Arthurship Program UNIVERSITY OF BOOKSTER		_ , ,	The forestic fellowable frequent, as part of the Office of Nemtal Notifit's Socie-Lagal Center, provides caset artiseted compretency ensulabilisms, montal health evaluations, and computations the criminal lastice involved individuals age 16 and other.	
Percent Collourity Aypt -m	R	204.300		
Act Adds Comment Propert				
COMPTER MODELSTIFF, INC.	929'506			
EAST HOUSE CON-COATION	22,54			
CAR INCLUSIONERS OF THE AREIGNALY M.L. INC. CAWAN MAMI INCONCITER	197341			
Advisory Services GODDWILL OF THE FRIGHT LAKES, IMC.				
2-1-1/Alfe Line RECOMER OFFICIAL MADE EAST	177		manamenty based services to support adults with paperty less the sith transport and their contracts of the sith transport adults with paperty less than the site of the site o	1111-
Pour Bridger CONDITION RECEIPT (MODIFIED MENTAL WEALTH CENTER)	204,710		devices industry, pret support, stormore very first we write synam.	
Prev Advectory Team for Nabilitation The supersy Manage Accounting 66 Eddings TRAAGHTOR COUNTY, INC.	ECT (BIT			10
Community and Personal Services	OLCOK STARTS			
Creative Walners Opportunities	100.00			
SAFEMEN STORY IN CONTACT THE UNITY HOSPITAL OF MOONISTED				
And Devention Drop-Off Conter-	34C7/2030			
VILLA OF HOPE	27.64	1		
Prochetik Emeriency Department Olverson Process	727	TO THE PARTY OF		
MR CAY Community Support CALOREN'S RESTRUTE, INC.	200 200			
Phinasty Praject COASPEER ROCHESTER, 945.			Community based services to support youth with mental health leaves and their families.	
Family Support Services HB1505 CHRORENS CENTER			Services include sendy instarrendismagnic eventual and installed by	
Vasida Menderi - Vasida Menderi - Carlos de la vasida de la companio del companio de la companio de la companio del companio de la companio del la companio de la companio del la companio de la compan	al al			
ACCUPATION OF THE SAMPLE SAMPL	7	1,233,616		
Verit Atlanta				
ARM CARE, Missogramment DEPAILS, INC. DEPAILS, COMMUNETY SERVICES, INC.	17,019		Core coordination and property for individuals with mental leadth forms provided by	
NOCHESTE REGISMAN MAIN (ROCHESTER MENTAL HEALTH CHAFF)	622,229		appearing in the service, repair is the man area. The service commission service that are a service introduce.	
AGENTATION TO AND THE UNITY HOSPITAL OF MOCHETATION ACCOUNTS THE UNITY HOSPITAL OF MOCHETATION AND ACCOUNTS THE ACCOUNTS THE UNITY HOSPITAL OF MOCHETATION AND ACCOUNTS THE ACCOUNTS THE UNITY HOSPITAL OF MOCHETATION AND ACCOUNTS THE ACCOUNTS	281620		performing up-site ordis lakevention and state theoring weste states we was a second or many manifolds and if the recipient is eightle, we think to second to eightle, we think to be second to the contract of the contract o	
Add Cre Management Uppressry of nochester			gest of subsequent Neethh Hense convoluents.	
Asket Care Management		_		

N / Erry bidangerenne - Dilithers and Youth	MOCONSTRUCTOR GENERAL MOSPITAL) 25,703 MOCONSTRUCTOR GENERAL MOSPITAL) 23,003 23,003 20,003	MOCHETER DINAM CATHOLIC FAMILY CENTER 13 3.12 60,532 255,540 77,500	SORESTER D/FL/A/ CATRICULE PARAITY CFINTER STRUCES 63,106	25.2 105.253	1,280,814 1,280,814 1,280,503 1,000,618 1,000,618 1,000,618 1,000,618	173,286 143,524 445,524	A halp-ream accepancy Community Recidence - Carriage Sector 1,472,553 section when residents and accepancy residence which provides they require to the accessfully in a section when residence - Carriage Sector 1,472,553 section 2,434,517 the community Recidence - Experts 1,444,517 the	Notes Services - 1900A. 13,486 min Activities alreed at limiting the client to the service system and at coordinating in evertees services in order to achieve a sectorability outcome. 23,236 services in order to achieve a sectorability outcome. 23,236 services in order to achieve a sectorability outcome.	5
Care Coordination / Care Management - Children and Youth	NOT CARL SEVENCES, INC. The relational Living - Code Inserting The relational Living - Code Inserting Finally Code September Sevences ROCHESTE REGIONAL IN MALTH (THE ROCHESTER GENERAL INOSPITAL) Child Inservences ROCHESTER RECORDER IN MALTH (THE UNITY INOSPITAL OF ROCHESTER) Number Served Child Instrumentalism LONG-ESTER POR CODE/CSTER To considerate In the Code Instrumentalism Number Served Child Instrum	School Based Mercel Mouth Service (2023) CAYBOLIC CONNETTS OF THE ODCISE OF MONEST School Based Mell Support Services (2004) The CONNESS, Mc. School Based Mell Support Services (2004) Based Mell Services (2004) Based	ANY OUVESTS OF THE INDUSES OF INCORST ER DESIGNATION OF THE INDUSES OF INCORST ER DESIGNATION OF THE INDUSES OF INCORSO OF INCORPOR	And Ann Annaha Sovietz EAST HOUSE CORPORATION Peer law Near the Develor	HEY Supperfor Housing DEJAUL COMMUNITY SERVICES, INC. MARKET VERBAR Supperfore Newther LAST HOUSE CONFORMATION MARKET HEATH Supperfore Newther BEFORE CONFORMATION MARKET HEATH Supperfore Newther BEFORE WITCHES MADE EAST MARKET HEATH Supperfore Newther SPECTRUM FINALLY NA MAY MARKET SPECTR MARKET HEATH SUPPERFORMATION SERVICES SPECTRUM HEATH AND WARRANT SERVICES SPECTRUM HEATH AND WARRANT SERVICES SPECTRUM HEATH AND WARRANT SERVICES SPECTRUM HEATH SUPPERFORMATION HOUSING SPECTRUM HEATH SERVICES SPECTRUM SPECTRUM HEATH SERVICES SPECTRUM SPECTRUM HEATH SERVICES SPECTRUM SPECTRUM HEATH SERVICES SPECTRUM SERVICES SPECTRUM SPECTRUM HEATH SERVICES SPECTRUM SERVICES SPECTRUM SPECTRUM HEATH SERVICES SPECTRUM SERVICES SPECTRUM SPECTRUM SERVICES SPECT	Personalized Accessory Orbentra Services (PNDS) RECESTER RESIDENCE HEALTH (THE RECESTER OF HE HEAL MOSPITAL) RECESTER RESIDENCE OF CONTROL OF HEALTH (PROS) RECESTER RESIDENCE OF CONTROL OF HEACHT (HOSPITAL) RECESTER RECENTRATION CONTROL (PROS) ROCHESTER REPRODUCE ACCESTER (HEACHT (PROS) RECESTER REPRODUCE ACCESTER (HEACHT (PROS) RECENTED REPRODUCE ACCESTER (HEACHT (HEAC	SPD Community Academics PSPAIR, COMMUNITY SERVICES, INC. SITE READ DESPRICE COMMUNITY Relation SITE RAND DESPRICE Community Relation SAFE RAND RESIDER RESIDER RESIDER COMMUNITY Assistances.	ASA - Alephy I and Substitution Allows Services - 1924. CO Case Management EAST 1997 CORPORATION EAST 1997S CORPORATION Chemical Dependence case Management PROMISE IN ENUMER OR PROJECTION OF THE PROPERTY CORPORATION	Cose Management

	Assistants \$375,000 one this event to Utburity Resources the FIT Prest.	OA 2022 payment of 5371,700 was processed on 5/12/23 . This amount will be included in the 2020 CFA.	> \$	pee This is a suspectary fit within GC intensities a capital project to regime the centre MAL system. This building houses the authoritest, accounted the first fee fi				
Strychers reclaiming environment for individuals who are concurrently arraded in an arrays are safe ASD inclosures service which provides addition consisting. Total Stanges are safe ASD inclosurable were \$10,731.00 - 360.00 -\$21,433.04/300.0.1 - \$110,431.00/3000.02-\$21,431.09/3000.09-\$74,431.00.	New-Reserved survices designed to support chests with chemical dependence trates and their bendlen. Services are often post-ind and are previously in Landouslay petitize and can be othered concurrent with prevention and bendunces effects or as damé-view SETMEN.	There licenses is programme spaint instituted who suffer those chemical stome or dependence and short tensive receipt as subject algorithms deeper should group and landshoot connecting subscript as level, unitabilities the, and opportunity for participation has been connected as a subscript as level, to the subscript and additional management, supporting a country like young states in an additional solution of subscript and subscript apparation or country like and ethics of promoving the disperse, describes, fifth an additional country of the subscript and family beginned. Calcium additional one time removed of \$500,000 mishes \$2.7,700 mms received in 2022, and \$51,700 mms received in 2022, and \$51,700 mms.	Preventigen service appearaches include educación, verde minental 1971.1g fr., contremidy capacity building, peribles alteriológies and información discensivitén. Olter 9 jeres trión este estados appearaches funded by OsiGSS instede Preventian Countaling and Early inserveniden.	Rejulposida verviera see 24/P strutturnd tretiment/recovery vervides to petroess recovering been submismere use discriber. Services correspond to retimental in the exaltement/recovery perces and one distinguished by the configuration of services, degree or approximate of the individual served in auth setting, and publish readiness to transition to a less sestimishe program or chosent of wealinguish correct.	Assispations assessment programs which provides arches (seatment to additional to additional in meed of choosings) to employ a country and disciplinary seatm.	A chemical depondence reddomital program derigned to promose indejs redom thing in a engervische dering is manifestative between committee counts of traininent, and en maries of the trainistien to backgroundest thing, and whose event for strike about a Additional \$555,534.00 onto time to improve \$400 program services enverted to be VWCA.	Versional schoolitation is a process that property prospect for employment by he shink that choose a vectobast rele and function that is consistent with their abilities, authorizing the shinker, authorizing the shinker.	Assellably superviewd velabelismal sprekars provided in an impeliant are veridential serting vening the supervision and elevation of a floatedy physiolan for persons undergring moderate velabelisms or who are at rich all medicate velluteruni, as well as persons experies velabelisms are the are at rich all medicates velluteruni, as well as persons experies velabelisms who are at rich an expeditable complications mandamed with their chemital it spend note.
		200		1,505,222	441,902		267,796	2,495,299
151,234 151,285 151,285 144,590 222,633 512,013	200,005	tangar.	215,516 824,216 824,216 821,286 820,717 820,417 114,270	126,554	441.902	26,34	267,796	200779
CATOLIC TOWNITES OF THE DOUGEST OF CHOOLIST OF CHARLY CATOLIC FAMILY CONTENT Caming Department of Community Backlerock (Managed) Caming Department Community Backlerock (Barthgrad) Caming Department Community Backlerock (Barthgrad) Caming Opportunities Community Backlerock (Barthgrad) Caming Opportunities Community Backlerock (Cafr) Caming Opportunities Community Backlerock (Cafr) Caming Department Community Backlerock (Cafr)	Chemical Deprendence Commonity Neutricus (Finny Cooks) CD Community Support CD CONTRACTOR CONTRACTOR ALTERNATIVES, INC. Reporty Contra Reporty Contra Reporty Contra Reporty Contra Report National Support Neutricus Report National Support Neutricus	Pres Advector Ordination CATHOLIC CONTINUES SO THE DIOCESE OF ADCHESTER BYILIA/ CATHOLIC FAMILY CENTER Oursield Depondence Outputtent Oursield Expondence Outputtent ACTHESE OUTPUT ME.	Chromical Depondence Compatient CATOLIC CAUGHTS OF THE DOCETE OF INCOLESTER DANA CATHOLIC MANITY CATER CATOLIC CAUGHTS OF THE DOCETE OF INCOLESTER DANA CATHOLIC MANITY CATER CANADAGONE ALACTIC STRATE, INC. Chemical Depondence Prevention CONTROL COMMINIST STRATES WILL CHARLE COMMINIST STRATES WILL NICADO Preven in Resente to Cate of HICADO PREVEN IN A LABOR TO THE CATE OF HICADO PREVENTION TO CATE OF THE CATE OF HICADO PREVENTION TO CATE OF THE CATE OF HICADO PREVENTION TO CATE OF THE CATE OF HICADO PROCESSER IN RESENTANT OF THE CATE OF HICADO PROCESSER IN HICADO P	VILLA OF MANY CO Activabilish and Statistical Precedition CO Activabilish and Statistical Activation of the DOCHETTE OF ACTIVATE STATISTIC STATISTIC STATISTIC STATISTIC STATISTIC STATISTICS STATIS	O Residential Retrobalisation - Vowth VILLA OF 1999	D Supported the banks of the DOCEST OF ROCHESTER D/R/A/ CATHOUG FAMILY CHI'LL CATHOUG CHARRESTER D/R/A/ CATHOUG FAMILY CHI'LL CATHOUG CHARRESTER D/R/A/ CATHOUG FAMILY CHI'LL CATHOUG CHARRESTER SUSPERTIVE Uving Character Charles Cathour Chiral Projection Vincil Chiral Projection Chi	Overnien i Dependence Ampainter Univi	CO MIChademud Scrivites VILLA OF HOTE NAMECLE Michaeles and Medically Supervised Developments Services HELTO HELALTH, INC.

77.513	CHARTER SHEARING WAYP GERANGINES AND BELL FIRM IN A SECRET RESOURCE AND LESSONERS	eveliable in the community and expires them in accessing those services. Also includes	public education to increase avarences and change etitizades by engaging audiences in	57,211 learnethe weightes short desiden.
_	_			2,012
L	-			-
and managed Devolute Services - TOTAL		maritan & Bellevini	TARBOACK SENACK MC	Defermation & Referred

PURCHASE OF SERVICES INFORMATION FORM

Per Resolution No. 11 of 2008

DISABILITY:

MH

PROGRAM:

FIT Peer Integration Program

CONTRACTOR:

LIBERTY RESOURCES, INC.

CONTRACT AMOUNT:

\$375,000.00

PROGRAM DESCRIPTION/

The New York State Office of Mental Health funded a one time allocation of \$375,000 to integrate New York State Certified Peer Specialist into the FIT crisis intervention services and

PRIMARY OBJECTIVE(S):

post-crisis support.

1. PRIMARY PERFORMANCE

MEASUREMENT/INDICATOR:

Not applicable

Program Year	2020 Actual	2021 Actual	2022 Annualized	2023 Projected
Capacity:	n/a	n/a	n/a	n/a
Individuals Served:	n/a	n/a	n/a	r√a
Units of Service:	n/a	11/8	n/a	n/a

2. SELECTED OUTCOME INDICATOR:

Not applicable

	Program Year	2020 Actual	2021 Actual	2022 Annualized	2023 Projected
Ì	Indicator Value:	n/a	n/a	n/a	n/a

OUTCOME ASSESSMENT METHODOLOGY: Indicator reviewed quarterly by Monroe County Office of Mental Health

SOURCE MATERIAL:

Not applicable



Monroe County, New York

Adam J. Bello County Executive

No. 230288

Not to be removed from the

Office of the Legislature Of Monroe County

Committee Assignment

TRANSPORTATION
WAYS & MEANS

September 8, 2023

To The Honorable Monroe County Legislature 407 County Office Building Rochester, New York 14614

Subject: Acceptance of Federal and State Aid for the Operation and Maintenance of the Regional

Traffic Operations Center

Honorable Legislators:

I recommend that Your Honorable Body accept Federal and State Aid for the operation and maintenance of the Regional Traffic Operations Center ("RTOC") and authorize a contract with the New York State Department of Transportation for reimbursement of all eligible expenses for the operation of the RTOC in the amount of \$1,275,000 for the period July 1, 2023 through June 30, 2024.

For many years Monroe County has received federal and state aid to fund the operation of the RTOC. The RTOC was recently awarded funding to continue to provide for congestion management at local signalized intersections by a central computer that maintains and improves acceptable levels of service to reduce congestion as well as for eligible RTOC facility expenses. The RTOC provides efficient traffic operations and congestion management at local signalized intersections through the Intelligent Transportation System, which is a combination of a centralized traffic signal system and a network of closed circuit traffic monitoring cameras. This system allows the RTOC to provide reliable and consistent traffic signal operation, continuously monitor traffic conditions, and make real time adjustments to the traffic signal operation to accommodate changes in traffic flow and in response to traffic incidents.

The breakdown of the funding is as follows:

 Federal Aid
 \$1,020,000.00

 State Aid
 31,237.50

 Local Share
 223,762.50

 Total
 \$1,275,000.00

The specific legislative action required is to authorize the County Executive, or his designee, to accept Federal and State Aid from, and to execute a contract with, the New York State Department of Transportation for reimbursement of all eligible expenses for the operation of the Regional Traffic Operations Center in the amount of \$1,275,000 for the period July 1, 2023 through June 30, 2024, along with any amendments necessary to complete the project, within the annual operating budget appropriations.

Monroe County Legislature September 8, 2023 Page 2

This action is a Type II Action pursuant to 6 NYCRR § 617.5(c)(26) ("routine or continuing agency administration and management, not including new programs or major reordering of priorities that may affect the environment") and is not subject to further review under the State Environmental Quality Review Act.

This contract is revenue generating and no net County support is required in the current Monroe County budget.

I recommend that this matter be referred to the appropriate committee(s) for favorable action by Your Honorable Body.

Adam I Bello



Monroe County, New York

September 8, 2023

Adam J. Bello County Executive OFFICIAL FILE COPY

Not to be removed from the Office of the Legislature Of Monree County

Committee Assignment

-

TRANSPORTATION

WAYS & MEANS.

To The Honorable Monroe County Legislature 407 County Office Building Rochester, New York 14614

Subject: Authorize a Contract with the New York State Department of Transportation for Maintenance of State Traffic Signal Equipment

Honorable Legislators:

I recommend that Your Honorable Body authorize a contract with the New York State Department of Transportation wherein Monroe County will provide maintenance of New York State traffic signal equipment at selected locations and will be reimbursed for all eligible expenses for the performance of these services, in an amount not to exceed \$190,000 for the period October 1, 2023 through September 30, 2025.

In 1986, Monroe County entered into an agreement with the State of New York in which Monroe County agreed to undertake the maintenance of selected traffic signal equipment as part of the computerized signal system for the New York State Department of Transportation. A new agreement is requested pursuant to which the County will continue to maintain and operate New York State owned traffic signal hardware at selected locations that are included within the Rochester/Monroe County Traffic Control System. New York State will provide appropriate compensation to Monroe County for the performance of these services.

The specific legislative action required is to authorize the County Executive, or his designee, to execute a contract with the New York State Department of Transportation, wherein Monroe County will provide maintenance of New York State traffic signal equipment at selected locations and will be reimbursed for all eligible expenses for the performance of these services in an amount not to exceed \$190,000 for the period October 1, 2023 through September 30, 2025, along with any amendments necessary to complete the project within the annual operating budget appropriations.

This action is a Type II Action pursuant to 6 NYCRR § 617.5(c)(26) ("routine or continuing agency administration and management, not including new programs or major reordering of priorities that may affect the environment") and is not subject to further review under the State Environmental Quality Review Act.

This contract is revenue generating and no net County support is required in the current Monroe County budget.

I recommend that this matter be referred to the appropriate committee(s) for favorable action by Your Honorable Body.



Monroe County, New York

Adam J. Bello
County Executive

September 8, 2023

No. 230290

Not to be removed from the Office of the Legislature Of Monroe County

Committee Assignment

-L

TRANSPORTATION

WAYS & MEANS

To The Honorable Monroe County Legislature 407 County Office Building Rochester, New York 14614

Subject:

Authorize the Director of Transportation to Concur with the City of Rochester's Award of a Construction Contract Relating to the North Goodman Street Project; and Authorize the County Executive to Enter into Agreements, Amendments or other Documents with the City of Rochester Necessary to Implement the County Share of the Project

Honorable Legislators:

I recommend that Your Honorable Body authorize the Director of Transportation to concur with the City of Rochester's award of a construction contract relating to the North Goodman Street Project; and authorize the County Executive to enter into agreements, amendments, or other documents with the City of Rochester necessary to implement the County share of the Project.

Portions of this Project are being financed by the County in accordance with Section 131-k of the State Highway Law and an existing agreement between the County and the City of Rochester. The Project, which is to be administered by the City of Rochester, will provide improved pavement surface, improved storm sewers, water mains, sidewalks, traffic control features and landscaping. A County share of \$2,300,000 was programmed previously in the 2022 Capital Budget.

Design plans are being prepared and are being reviewed by County Department of Transportation staff. In accordance with Section 131-k of the State Highway Law and the existing agreement between the County and the City, upon completion of final plans, specifications and estimates, the County Department of Transportation will review and approve them. At the time of the bid opening, the Department of Transportation will review the bid information supplied by the City of Rochester to confirm the low bidder.

The City's anticipated schedule for this Project is as follows:

Advertisement of bids

Bid Opening

Start Construction

Complete Construction

October 2023

November 2023

April 2024

November 2024

The specific legislative actions required are:

- 1. Authorize the Director of Transportation to concur with the City of Rochester's award of a contract for construction related to the North Goodman Street Project in the City of Rochester, to the lowest responsible bidder.
- Authorize the County Executive, or his designee, to execute agreements, amendments, or
 other documents with the City of Rochester necessary to implement the County share of
 the North Goodman Street Project.

This action is a Type II Action pursuant to 6 NYCRR § 617.5(c)(2) ("replacement, rehabilitation or reconstruction of a structure or facility, in kind, on the same site") and is not subject to further review under the State Environmental Quality Review Act.

Funding for these services, consistent with authorized uses, is included in capital fund 2020 and any capital fund(s) created for the same intended purpose. No additional net County support is required in the current Monroe County budget.

I recommend that this matter be referred to the appropriate committee(s) for favorable action by Your Honorable Body.

Adam J. Bello



Monroe County, New York

Adam J. Bello County Executive

September 8, 2023

OFFICIAL FILE COPY

Not to be removed from the Office of the Legislature Of Monroe County

Committee Assignment

PUBLIC SAFETY -L **WAYS & MEANS**

To The Honorable Monroe County Legislature 407 County Office Building Rochester, New York 14614

Subject: Amend Resolution 361 of 2022, as Amended by Resolution186 of 2023, to Accept Additional Funding from the New York State STOP-DWI Foundation, Inc. for DWI High Visibility Engagement Campaign Enforcement and Amend and Increase the Agreements with One State Entity and Five Municipalities

I recommend that Your Honorable Body amend Resolution 361 of 2022, as amended by Resolution 186 of 2023, to accept additional funding from the New York State STOP-DWI Foundation, Inc. in the amount of \$12,000 for DWI High Visibility Engagement Campaign Enforcement for the Department of Public Safety and the Office of the Sheriff, and to amend and increase agreements with one state entity and five local municipalities with police departments for the period of October 1, 2022 through September 30, 2023.

The purpose of this grant is to reimburse local law enforcement agencies for overtime incurred during High Visibility Engagement Campaigns. The High Visibility Engagement Campaigns will be concerted efforts among the different police agencies to deploy extra patrols during specified holiday weekends in order to minimize the number of impaired driving crashes. Funding is in the amount of \$10,500 for the Department of Public Safety and in the amount of \$1,500 for the Sheriff's Office. This will be the 12th year the County has received this grant.

The specific legislative actions required are:

- Amend Resolution 361 of 2022, as amended by Resolution 186 of 2023, to accept an 1. additional \$12,000 from, and to authorize the County Executive, or his designee, to execute a contract and any amendments thereto with, the New York State STOP-DWI Foundation, Inc. for DWI High Visibility Engagement Campaign Enforcement, bringing the total award to \$63,000 for the period of October 1, 2022 through September 30, 2023.
- Amend the 2023 operating budget of the Department of Public Safety by appropriating the 2. sum of \$10,500 into general fund 9300, funds center 2405040000, STOP-DWI Enforcement Agency Support.
- Amend the 2023 operating budget of the Office of the Sheriff by appropriating the sum of 3. \$1,500 into general fund 9300, funds center 3803010000, Police Bureau Administration.

4. Amend Resolution 361 of 2022, as amended by Resolution 186 of 2023, to amend and increase the agreements with the governmental entities listed below by the following amounts for DWI High Visibility Engagement Campaign Enforcement in the amount of \$10,500 for the period of October 1, 2022 through September 30, 2023:

Governmental Entity	Contract Amount
Brighton	\$ 2,500
Greece	2,500
Irondequoit	750
NYS Park Police (Genesee Region)	500
Rochester	3,500
Webster	750
TOTAL	\$10,500

This action is a Type II Action pursuant to 6 NYCRR § 617.5(c)(26) ("routine or continuing agency administration and management, not including new programs or major reordering of priorities that may affect the environment") and is not subject to further review under the State Environmental Quality Review Act.

This grant is 100% funded by New York State STOP-DWI Foundation, Inc. No net County support is required in the current Monroe County budget.

I recommend that this matter be referred to the appropriate committee(s) for favorable action by Your Honorable Body.

Adam J. Bello

Monroe County Executive

AJB:db



Monroe County, New York

Adam J. Bello
County Executive

September 8, 2023

No. 230232

Not to be removed from the Office of the Legislature Of Monroe County

Committee Assignment

PUBLIC SAFETY -L

WAYS & MEANS

To The Honorable Monroe County Legislature 407 County Office Building Rochester, New York 14614

Subject:

Amend Resolution 74 of 2020 to Extend the Contract with the New York State Unified Court System for Provision of Court Security Services by the Monroe

County Sheriff's Office

Honorable Legislators:

This matter is being referred to Your Honorable Body at the request of Sheriff Todd K. Baxter.

I recommend that Your Honorable Body amend Resolution 74 of 2020 to extend the contract with the New York State Unified Court System for the Monroe County Sheriff's Office to provide court security services for the period of April 1, 2023 through March 31, 2024 in the amount of \$9,852,899, with the option to renew the contract for three additional one-year terms in an amount equal to or greater than \$9,852,899 for each renewal.

Pursuant to Resolution 74 of 2020, Your Honorable Body authorized an extension of the contract with the New York State Unified Court System for the provision of court security services by the Monroe County Sheriff's Office. At this time, the New York State Unified Court System and Monroe County wish to extend the agreement for the period of April 1, 2023 through March 31, 2024.

The specific legislative action required is to amend Resolution 74 of 2020 to extend the contract with the New York State Unified Court System for the Monroe County Sheriff's Office to provide court security services for the period of April 1, 2023 through March 31, 2024 in the amount of \$9,852,899, with the option to renew the contract for three additional one-year terms in an amount equal to or greater than \$9,852,899 for each renewal.

This is a Type II Action pursuant to 6 NYCRR §617.5(c)(26) ("routine or continuing agency administration and management, not including new programs or major reordering of priorities that may affect the environment") and is not subject to further review under the State Environmental Quality Review Act.

Monroe County Legislature September 8, 2023 Page 2

Funding for this contract is included in the 2023 operating budget of the Sheriff's Office, general fund 9001, funds center 3805019300, Court Security. No additional net County support is required in the current Monroe County budget.

I recommend that this matter be referred to the appropriate committee(s) for favorable action by Your Honorable Body.

Adam J. Bello



Monroe County, New York

Adam J. Bello
County Executive

September 8, 2023

OFFICIAL FILE COPY

No. 230293

Not to be reserved from the

Office of the

Legislature Of

Monroe County

Committee Assignment

PUBLIC SAFETY -L WAYS & MEANS

Subject:

Amending Resolution 397 of 2022 to Increase the Contract with PrimeCare Medical of New York, Inc. for the Jail Medication Assisted Treatment Program

Honorable Legislators:

To The Honorable

Monroe County Legislature 407 County Office Building Rochester, New York 14614

This matter is being referred to Your Honorable Body at the request of Sheriff Todd K. Baxter.

I recommend that Your Honorable Body increase the contract amount with PrimeCare Medical of New York, Inc. by \$275,000 from an amount not to exceed \$38,371,331.33 to an amount not to exceed \$38,646,331.33 (\$12,689,290.78 in the first year, \$12,786,719.49 in the second year, and \$13,170,321.06 in the third year, subject to annual appropriation) for the period of January 14, 2023 through January 13, 2026.

The funding will allow the Monroe County Sheriff's Office Jail Medication Assisted Treatment Program to offer Sublocade (once a month extended release buprenorphine injections) instead of Subutex (buprenorphine tablets) during an incarcerated person's stay. The Sheriff's Office's medical provider, PrimeCare Medical of New York, Inc., will oversee the administration of Sublocade.

The specific legislative action required is to amend Resolution 397 of 2022 to amend and increase the contract with PrimeCare Medical of New York, Inc. from an amount not to exceed \$38,371,331.33 to an amount not to exceed \$38,646,331.33 (\$12,689,290.78 in the first year, \$12,786,719.49 in the second year, and \$13,170,321.06 in the third year, subject to annual appropriation) for incarcerated persons' medical and mental health care for the period of January 14, 2023 through January 13, 2026.

This action is a Type II Action pursuant to 6 NYCRR § 617.5(c)(26) ("routine or continuing agency administration and management, not including new programs or major reordering of priorities that may affect the environment") and is not subject to further review under the State Environmental Quality Review Act

Funding for this contract is included in the 2023 operating budget of the Sheriff's Office, general fund 9001, funds center 3804090000, Jail Medical. No additional net County support is required in the current Monroe County budget.

I recommend that this matter be referred to the appropriate committee(s) for favorable action by Your Honorable Body.

Adam J. Bello



Monroe County, New York

Adam J. Bello
County Executive

OFFICIAL FILE COPY

No. 230294

Not to be removed from the Office of the Legislature Of Monroe County

Committee Assignment

PUBLIC SAFETY -L WAYS & MEANS

September 8, 2023

To The Honorable Monroe County Legislature 407 County Office Building Rochester, New York 14614

Subject:

Amend Resolution 118 of 2023 to Accept Additional Grant Funding from the United States Department of Justice, United States Marshals Service Western District of New York, for the United States Marshals Service NY/NJ Regional Fugitive Task Force-Rochester Division and to Extend the Time Period for Use of the Funding

Honorable Legislators:

This matter is being referred to Your Honorable Body at the request of Sheriff Todd K. Baxter.

I recommend that Your Honorable Body amend Resolution 118 of 2023 to accept additional grant funding from the United States Department of Justice, United States Marshals Service Western District of New York, in the amount of \$5,070 for the reimbursement of overtime for the United States Marshals Service NY/NJ Regional Fugitive Task Force-Rochester Division, and to extend the time for use of the such funding to include the period of October 1, 2023 through September 30, 2024.

This grant supports the collaborative task force with the United States Marshals Service to investigate, apprehend, and arrest violent felony fugitives. This additional funding will bring the grant total to \$45,070.

The specific legislative actions required are:

- 1. Amend Resolution 118 of 2023 to authorize the County Executive, or his designee, to accept additional grant funding in the amount of \$5,070 and to execute a contract and any amendments thereto with, the United States Department of Justice, United States Marshals Service Western District of New York, for the reimbursement of overtime for the NY/NJ Regional Fugitive Task Force-Rochester Division, and to extend the time period for use of such funding to include the period of October 1, 2023 through September 30, 2024.
- 2. Amend the 2023 operating budget of the Office of the Sheriff by appropriating the sum of \$5,070 into general fund 9300, funds center 3803010000, Police Bureau Administration.

This action is a Type II Action pursuant to 6 NYCRR § 617.5(c)(26) ("routine or continuing agency administration and management, not including new programs or major reordering of priorities that may affect the environment") and is not subject to further review under the State Environmental Quality Review Act.

Monroe County Legislature September 8, 2023 Page 2

This grant is 100% funded by the United States Department of Justice, United States Marshals Service Western District of New York. No additional net County support is required in the current Monroe County budget.

I recommend that this matter be referred to the appropriate committee(s) for favorable action by Your Honorable Body.

I h. R.

Adam J. Bello



Monroe County, New York

Adam J. Bello
County Executive

September 8, 2023

No. 230205

Not to be removed from the Office of the Legislature Of Monroe County

Committee Assignment

PUBLIC SAFETY - WAYS & MEANS

To The Honorable Monroe County Legislature 407 County Office Building Rochester, New York 14614

Subject:

Authorize a Contract with Trinity Services Group, Inc. for Professional Food Service Management to Provide Meals to Incarcerated Persons Under the Care and Custody of the Monroe County Sheriff at the Sheriff's Jail Facilities

Honorable Legislators:

This matter is being referred to Your Honorable Body at the request of Sheriff Todd K. Baxter.

I recommend that Your Honorable Body authorize a contract with Trinity Services Group, Inc. for professional food service management to provide meals to incarcerated persons under the care and custody of the Monroe County Sheriff at the Sheriff's jail facilities for the period of December 11, 2023 through December 31, 2023 in an amount not to exceed \$115,068, and for the period of January 1, 2024 through December 31, 2026 in an amount not to exceed \$2,000,000 in the first full contract year and to be adjusted annually in contract years two and three based on the prior year's Consumer Price Index - U.S. City Average CPI-U from the Bureau of Labor Statistics ("CPI-U"), with the option to renew the contract for two (2) additional one-year terms with price adjustments based on the prior year's CPI-U.

Under this contract, the contractor will provide professional food service management and meals to the incarcerated persons under the care and custody of the Monroe County Sheriff at the Sheriff's jail facilities.

A request for proposals was issued and Trinity Services Group, Inc. was selected as the most qualified to provide these services.

The specific legislative action required is to authorize the County Executive, or his designee, to execute a contract, and any amendments thereto, with Trinity Services Group, Inc., 477 Commerce Boulevard, Oldsmar, Florida 34677, for professional food service management and meals to incarcerated persons under the care and custody of the Monroe County Sheriff at the Sheriff's jail facilities for the period of December 11, 2023 through December 31, 2023 in an amount not to exceed \$115,068, and for the period of January 1, 2024 through December 31, 2026 in an amount not to exceed not to exceed \$2,000,000 in the first full contract year and to be adjusted annually in contract years two and three based on the prior year's Consumer Price Index - U.S. City Average CPI-U from the Bureau of Labor Statistics ("CPI-U"), with the option to renew the contract for two (2) additional one-year terms with price adjustments based on the prior year's CPI-U.

Monroe County Legislature September 8, 2023 Page 2

This is a Type II Action pursuant to 6 NYCRR §617.5(c)(26) ("routine or continuing agency administration and management, not including new programs or major reordering of priorities that may affect the environment") and is not subject to further review under the State Environmental Quality Review Act.

Funding for this contract is included in the 2023 operating budget of the Sheriff's Office, general fund 9001, funds center 3804080000, Jail Food Service and will be requested in future years budgets. No additional net County support is required in the current Monroe County budget.

The records in the Office of the Monroe County Treasury have indicated that neither Trinity Services Group, Inc., nor any of its principal officers, owe any delinquent Monroe County property taxes. The principal officer of the company is:

Thane Dykstra – President & CEO
Tina Fogarty – Chief Operating Officer
Bob Taylor – Chief Financial Officer

I recommend that this matter be referred to the appropriate committee(s) for favorable action by Your Honorable Body.

Adam J. Bello



Monroe County, New York

Adam J. Bello
County Executive

OFFICIAL FILE COPY

Not to be reserved from the Office of the Legislature Of Monroe County

Committee Assignment

WAYS & MEANS

September 8, 2023

To The Honorable Monroe County Legislature 407 County Office Building Rochester, New York 14614

Subject: Authorize a Contract with EFPR Group, CPAs, PLLC to Perform Professional

Auditing Services Specific to the American Rescue Plan Act of 2021

Honorable Legislators:

I recommend that Your Honorable Body authorize a contract with EFPR Group, CPAs, PLLC in an amount not to exceed \$120,000 for professional auditing services specific to the American Rescue Plan Act of 2021 for the period October 15, 2023 through December 31, 2026.

By Resolution 342 of 2022, Your Honorable Body authorized over \$71.6 million of American Rescue Plan Act ("ARPA") grant contracts to twenty-eight community agencies providing transformational programming and services in the areas of public safety, health and wellness, and economic development.

To fulfill our obligations as a pass-through entity of federal awards, Monroe County seeks to engage the services of an auditing firm to assess and monitor vendor compliance with contract terms, vendor compliance with federal ARPA requirements, vendor compliance with the uniform guidance and cost principles outlined in 2 CFR Part 200, and related consulting for the Monroe County Department of Finance.

A Request for Proposals was issued for this contract and EFPR Group, CPAs, PLLC was selected as the most qualified to provide this service.

The specific legislative action required is to authorize the County Executive, or his designee, to execute a contract, and any amendments thereto, with EFPR Group, CPAs, PLLC, 100 S. Clinton Ave Suite #1500, Rochester, New York 14604, for professional auditing services specific to the American Rescue Plan Act of 2021 in an amount not to exceed \$120,000 for the period October 15, 2023 through December 31, 2026.

Monroe County Legislature September 8, 2023 Page 2

This action is a Type II action pursuant to 6 NYCRR 617.5(c)(26) ("routine or continuing agency administration and management") and is not subject to further review under the State Environmental Quality Review Act.

Funding for this contract is included in Department of Finance-Unallocated, general fund 9301, funds center 1403930102, ARPA-General Government. No additional net County support is required in the current Monroe County budget.

The records in the Office of the Monroe County Treasury have indicated that neither EFPR Group, CPAs, PLLC, nor any of its principal officers, owe any delinquent Monroe County property taxes. The principal partners of the firm are:

James I. Marasco, Partner Douglas E. Zimmerman, Partner

I recommend that this matter be referred to the appropriate committee(s) for favorable action by Your Honorable Body.

Adam J. Bello

Monroe County Executive

AJB:db



Monroe County, New York

Adam J. Bello
County Executive

OFFICIAL FILE COPY

Not to be removed from the Office of the Legislature Of Monroe County

Committee Assignment

WAYS & MEANS

September 8, 2023

To The Honorable Monroe County Legislature 407 County Office Building Rochester, New York 14614

Subject: Erroneous Assessment - Refund

Honorable Legislators:

I recommend that Your Honorable Body approve the refund and levy of a change due to a clerical error. After a review by the Monroe County Water Authority and the Monroe County Department of Environmental Services it was determined the property had an incorrect meter installed. This resulted in an incorrect Pure Waters charge in the City of Rochester as per the attached list prepared by the Department of Finance, Real Property Tax Services.

The refund is requested because the incorrect Pure Waters value was charged to the property owner.

No additional net County support is required in the current Monroe County Budget.

I recommend that this matter be referred to the appropriate committee(s) for favorable action by Your Honorable Body.

Sincerely,

Adam J. Bello

Listed below is pertinent information from an application for the refund of property taxes. The Real Property Tax Service Agency has the original application and support material available for review if needed. I am recommending the correction and refund of these Monroe County taxes because the same is erroneous. Listed below is the applicant's name, address, property location, tax year(s), tax account number, refund amount and reason for correction.

City of Rochester: Tax Account No. 121.24-2-9.001, University of Rochester, Administration Bldg. 200, Rochester, NY 14627. Property Location: 30 Gibbs St. Tax Year: 2023 Amount of Taxes Currently Due: \$107,336.47. Amount of Corrected Taxes Due: \$3,185.11. Amount of Taxes to be Cancelled: \$104,151.36. Due to a clerical error, the property was charged incorrectly on the 2023 County/Town tax bill for Pure Water charges. After a review by the Monroe County Water Authority and Monroe County Department of Environmental Services it was determined that, the property had an incorrect meter installed. This incorrect meter resulted in an erroneous Pure Water charge.

The necessary procedure to be followed by the Monroe County Legislature regarding this refund is for that body, by resolution, to approve this application, to authorize and direct the Controller to draw an order on the Director of Finance payable from the Erroneous Assessment Account for the heretofore stated sums and to authorize and direct the County Director of Real Property Tax Services to mail a duplicate copy of the approved application to said taxpayer.

Intro. No.

RESOLUTION NO. ____ OF 2023

AUTHORIZING THE REFUND OF CERTAIN MONROE COUNTY TAXES LEVIED AND COLLECTED AGAINST PROPERTY IN CITY OF ROCHESTER.

BE IT RESOLVED BY THE LEGISLATURE OF THE COUNTY OF MONROE, as follows:

Section 1. A portion of the Monroe County taxes in the following amounts shall be refunded:

Year Amount City or Town Tax Acct. No. Refunded To:
2023 \$104,151.36 City of Rochester 121.24-2-9.001 University of Rochester.
Administration Bldg
Rochester, NY 14627

Section 2. The Controller is hereby authorized to draw an order on the Director of Finance - Chief Financial Officer payable from the Erroneous Assessment Account for the total sum of \$104,151.36 payable to the above named person(s) in the above listed amount.

Section 3. The following amount shall be levied against the following account:

Accounts PW O/M Gal Amounts \$104,151.36

\$104,151.36

Section 4. The Application for Refund of Real Property Taxes, and duplicate copies thereof, for the tax account number set forth in Section 1 hereof, are hereby marked approved, and the amount of the refund set forth in Section 1 hereof are hereby entered on each such application and duplicate copy thereof.

Section 5. The Director of Real Property Tax Services is hereby authorized to mail to the applicant the duplicate copy of each application that has been marked approved.

Section 6. This resolution shall take effect in accordance with Section C2-7 of the Monroe County Charter.

Ways and Means Committee; September 26, 2023 -CV: File No.

ADOPTION:	DATE:	VC	OTE:
	ACI	TION BY COUNTY EXECUTIVE	
APPROVED:		VETC	DED:
SIGNATURE:		DATE:	
EFFECTIVE I	DATE OF RESOLUTION:		



Monroe County, New York

Adam J. Bello
County Executive

OFFICIAL FILE COPY

Not to be removed from the Office of the Legislature Of Monroe County

Committee Assignment

-[

WAYS & MEANS

September 8, 2023

To The Honorable Monroe County Legislature 407 County Office Building Rochester, New York 14614

Subject: Erroneous Assessments - Corrections and Cancellations

Honorable Legislators:

I recommend that Your Honorable Body approve the corrections and cancellations of certain Monroe County taxes in the Town of Rush as per the attached list prepared by the Department of Finance, Real Property Tax Services.

The corrections and cancellations are requested because of clerical errors as described by statute.

The specific legislative action required is approval of the taxpayers' applications.

No additional net County support is required in the current Monroe County budget.

I recommend that this matter be referred to the appropriate committee(s) for favorable action by Your Honorable Body.

Sincerely

Adam J. Bello

Listed below is pertinent information from applications for corrected tax roll. Real Property Tax Service Agency has the original applications and support material available for review if needed. The Real Property Tax Director is recommending the correction and cancellation of certain Monroe County taxes because the same are erroneous.

The tax account hereinafter set forth lists the tax account number, applicant owner, property location, tax year(s), amount of taxes currently due, amount of corrected taxes, amount of taxes to be cancelled and the reason for their correction.

Town of Rush: Tax Account No. 211.02-2-1.TX, NYS OCFS – Corrections, 101 Ryder Hill Rd., Rush, NY 14543. Property Location: 375 Rush Scottsville Rd Tax Year: 2023 Amount of Taxes Currently Due: \$42,345.91. Amount of Corrected Taxes Due: \$38,968.23. Amount of Taxes to be Cancelled: \$3,377.68. This is a clerical error as the property is State owned and is exempt from Pure Water Capital Charges. This resulted in an incorrect 2023 Town/County tax bill.

By Legislators		RESOLUTI	Intro. No. ON NO OF 202	3	
AUTHORIZING COR IN THE TOWNS OF		ELLATIO	N AND LEVY OF C	ERTAIN MONRO	E COUNTY TAXES
BE IT RESOLVED	BY THE LEGISLAT	TURE OF T	THE COUNTY OF M	ONROE, as follows:	
Section 1. The I taxes as set forth and levi			•	authorized to cancel	certain Monroe County Amount of Taxes
Town/Village	Tax Account #	<u>Year</u>	Currently Due	Corrected Tax	To Be Cancelled
Town of Rush	211.02-2-1./TX	2023	\$42,345.91	\$38,968.23	\$3,377.68
Following are the ass Tax Account No			Name and Mailing Ado	dress	
211.02-2-1./TX			NYS OCFS 101 Ryder Hill Rd Rush, NY 14543		
Section 2. The C payable from the Erroneo	Controller is hereby au ous Assessment Accou	thorized to int for the s	draw an order on the lum of \$3,377.68.	Director of Finance -	Chief Financial Officer
Section 3. The life following accounts:	Director of Finance -	Chief Finar	ncial Officer is authoriz	zed to levy the follow	ving amount against the
	Pure Waters 5 Capi	ital Charges		\$3,37 \$3,37	

- Section 4. The Application for Corrected Real Property Tax, and duplicate copy thereof, for the tax account number set forth in Section 1 hereof is marked approved, and the correct extension of taxes in the amount set forth in Section 1 hereof is entered on each such application and duplicate copy thereof.
- Section 5. It is hereby ordered that the corrected taxes for said tax account number is in the amount set forth in Section 1 hereof, and the officer having jurisdiction of the tax roll shall correct such roll.
- Section 6. The Director of Real Property Tax Services is hereby authorized to transmit immediately to the officer having jurisdiction of the tax roll a certified copy of this resolution and the original of each application that has been marked approved, and also to mail to the applicants a notice of approval for each application that has been marked approved.
 - Section 7. This resolution shall take effect in accordance with Section C2-7 of the Monroe County Charter.

Ways and Means Committee; Septem File No.	nber 26, 2023 - CV:	
ADOPTION: DATE:		VOTE:
	ACTION BY THE COUNTY	Y EXECUTIVE:
APPROVED:	VETOED:	
SIGNATURE:	DATED:	EFFECTIVE DATE OF RESOLUTION



Monroe County, New York

Adam J. Bello
County Executive

OFFICIAL FILE COPY
No. 230209

Not to be reacted from the Office of the Logislature Of Monroe County

Committee Assignment

-1.

PUBLIC SAFETY
WAYS & MEANS

September 8, 2023

To The Honorable Monroe County Legislature 407 County Office Building Rochester, New York 14614

Subject: Acceptance of the Aid to Prosecution Grant from the New York State Division

of Criminal Justice Services for the Office of the District Attorney

Honorable Legislators:

This matter is being referred to Your Honorable Body at the request of District Attorney Sandra Doorley.

I recommend that Your Honorable Body accept a grant from the New York State Division of Criminal Justice Services in the amount of \$1,913,237 for the Aid to Prosecution ("ATP") Program for the Office of the District Attorney for the period of April 1, 2023 through March 31, 2024.

The ATP Grant program provides funding assistance to help offset the cost of prosecutorial services that the County has incurred and will incur during the award period. This will be the fortieth year the County has received this grant. This year's funding represents an increase of \$1,517,498 from last year.

The specific legislative actions required are:

- 1. Authorize the County Executive, or his designee, to accept a \$1,913,237 grant from, and to execute a contract and any amendments thereto with, the New York State Division of Criminal Justice Services for the Aid to Prosecution Program for the Office of the District Attorney for the period of April 1, 2023 through March 31, 2024.
- 2. Amend the 2023 operating budget of the District Attorney's Office by appropriating the sum of \$1,913,237 into general fund 9001, funds center 2501010000, Central Administration.

- 3. Authorize the County Executive to appropriate any subsequent years of the grant award in accordance with the grant terms, to reappropriate any unencumbered balances during the grant period according to the grantor requirements, and to make any necessary funding modifications within the grant guidelines to meet contractual commitments.
- 4. Should funding of this program be modified or terminated for any reason, the County Executive is hereby authorized to terminate or modify the program and, where applicable, to terminate or abolish some or all positions funded under such program. Any termination or abolishment of positions shall be in accordance with New York State Civil Service Law and, when applicable, the terms of any labor agreement affecting such positions.

This is a Type II Action pursuant to 6 NYCRR § 617.5(c)(26) ("routine or continuing agency administration and management, not including new programs or major reordering of priorities that may affect the environment") and is not subject to further review under the State Environmental Quality Review Act.

This grant is 100% funded by the New York State Division of Criminal Justice Services. No additional net County support is required in the current Monroe County budget.

I recommend that this matter be referred to the appropriate committee(s) for favorable action by Your Honorable Body.

Adam J. Bello

Monroe County Executive

AJB:db



ATTACHMENTS:

Description File Name Type

Read and Files 9.12.23_read_and_files.pdf Backup Material

MONROE COUNTY LEGISLATURE READ & FILE - September 12, 2023 - Day 9

Ref. No.	Subject Matter				
RF23-0087	Sabrina LaMar, President of the Legislature - Regarding Chaplain for the September 12, 2023 meeting, Reverend To Goddard, at the Invitation of Legislator Richard B. Milne - 8/31/23				
RF23-0088	Yixuan Lin, Senior Planner, Department of Planning & Development, Monroe County - Regarding 2023 Annual Additions to Monroe County Agricultural Districts - 8/31/23				
RF23-0089	Robert Franklin, Chief Financial Officer, Monroe County - Regarding Second Quarter Key Indicator Report for 2023 9/5/23				
RF23-0090	John P. Bringewatt, Monroe County Attorney - Regarding Monroe County, NY Local State of Emergency - 8/7/23				
RF23-0091	John P. Bringewatt, Monroe County Attorney - Regarding Monroe County, NY Local State of Emergency - 8/11/23				
RF23-0092	John P. Bringewatt, Monroe County Attorney - Regarding Monroe County, NY Local State of Emergency - 8/17/23				
RF23-0093	John P. Bringewatt, Monroe County Attorney - Regarding Monroe County, NY Local State of Emergency - 8/22/23				
RF23-0094	John P. Bringewatt, Monroe County Attorney - Regarding Monroe County, NY Local State of Emergency - 8/25/23				
RF23-0095	Adam J. Bello, Monroe County Executive - Regarding Summary Level Statements by Department for the Period Ending June 30, 2023 - 8/30/21				
RF23-0096	John P. Bringewatt, Monroe County Attorney - Regarding Monroe County, NY Local State of Emergency - 8/31/23				
RF23-0097	John P. Bringewatt, Monroe County Attorney - Regarding Monroe County, NY Local State of Emergency - 9/1/23				
RF23-0098	John P. Bringewatt, Monroe County Attorney - Regarding Monroe County, NY Local State of Emergency - 9/7/23				
RF23-0099	Amy A. Molinari, Director of Finance & Business Services, Monroe County Water Authority - Regarding Monroe County Water Authority's Annual Report for 2022 - 9/11/23				
RF23-0100	Malik Evans, Mayor, City of Rochester - Regarding Introductories Filed for the May 23, 2023 Regular City Council Meeting - 5/23/23				
RF23-0101	Susan Henshaw, Town Clerk, Town of Clarkson - Regarding Notice of Public Hearing for Local Law Entitled "A Local Law to Establish a Temporary Moratorium on Certain Land Development Applications that are Pending or M Subsequently be Filed with the Town of Clarkson" - 8/30/23				
RF23-0102	Jacquelyne A. Leach, Chief Financial Officer, Western Regional Off-Track Betting Corporation - Regarding June 2022 Retained Surcharge Revenue for Monroe County from the Western Regional Off-Track Betting Corporation - 8/4/23				



ATTACHMENTS:

Description File Name Type

Reports from REPORTS_FROM_ADMINISTRATION_9.12.23.pdf Backup Material

REPORTS FROM ADMINISTRATION

September 12, 2023

Requests for Information

Referral Nos. 23-0258; 23-0263; 23-0268; and 23-0269 Submitted by Jeffery L. McCann 9/11/23



ATTACHMENTS:

Description File Name Type

Approved Committee Minutes

9.12.23_approved_committee_minutes.pdf Backup Material

Summary of Minutes AGENDA/CHARTER COMMITTEE June 29, 2023 4:30 p.m.

Chairman Johns called the meeting to order at 4:30 p.m.

MEMBERS PRESENT: Mark Johns (Chair), Steve Brew (Vice Chair), Sean M. Delehanty, Rachel

Barnhart (RMM), Dave Long

OTHER MEMBERS PRESENT: George J. Hebert, Frank X. Allkofer, Richard B. Milne, Kirk Morris, Paul

Dondorfer, Robert J. Colby, Sean McCabe

ADMINISTRATION PRESENT: Jeff McCann (Deputy County Executive), John Bringewatt (County

Attorney), Robert Franklin (CFO), Laura Smith (Chief Deputy County Attorney), Adrienne Green (Staff Assistant), Sean Murphy (DES), Richard

Tantalo (Public Safety Director)

<u>PUBLIC FORUM</u>: There were no speakers.

APPROVAL OF MINUTES: The minutes of May 22, 2023 were approved as submitted.

NEW BUSINESS:

23-0210 - Enact a Local Law to Amend Local Law No. 4 of 2010, Entitled "Enacting a Local Law Authorizing an Amendment to Lease by Negotiation from Gallina Development Corp. to Use and Occupy Space at 2330 Union Street, Town Of Ogden, New York" — County Executive

Adam J. Bello

MOVED by Legislator Brew, SECONDED by Legislator Delehanty.

ADOPTED: 5-0

23-0211 - Enact a Local Law to Amend Local Law No. 3 of 2016, Entitled "Authorizing a Lease with Gallina Development Corp. to Use and Occupy Space at Panorama Landing, Town of

Pittsford, New York" - County Executive Adam J. Bello

MOVED by Legislator Delehanty, SECONDED by Legislator Brew.

ADOPTED: 5-0

23-0213 - Confirmation of Appointments and Reappointments to the Monroe County Recycling

Advisory Committee - County Executive Adam J. Bello

MOVED by Legislator Brew, SECONDED by Legislator Delehanty.

MOTION TO TABLE MOVED by Legislator Brew, SECONDED by Legislator

Delehanty.

ADOPTION: 5-0

OTHER MATTERS

ADJOURNMENT:

There being no other matters, Chairman Johns adjourned the meeting at 5:12 p.m.

The next Agenda/Charter Committee meeting is scheduled for Monday, July 24, 2023 at 5:00 p.m.

Respectfully Submitted,

Agenda Charter Committee Minutes

APPROVED

David Grant Clerk of the Legislature

Summary of Minutes

ENVIRONMENT & PUBLIC WORKS COMMITTEE

July 24, 2023

5:15 p.m.

Chairman McCabe called the meeting to order at 5:15 p.m.

Sean McCabe (Chair) Mark Johns (Vice-Chair), Tracy DiFlorio, George MEMBERS PRESENT:

Hebert, Susan Hughes-Smith (RMM), Howard Maffucci

MEMBERS ABSENT: Albert Blankley (Excused)

Frank X. Allkofer OTHER LEGISLATORS PRESENT:

Adrienne Green (Legislative Liaison), Michael Garland (Director, DES) ADMINISTRATION PRESENT:

Robert Franklin (CFO), John Bringewatt (County Attorney), Laura Smith

(Chief Deputy County Attorney)

There were no speakers. PUBLIC FORUM:

The minutes of June 29, 2023 were approved as submitted. APPROVAL OF MINUTES:

NEW BUSINESS:

Classification of Action and Determination of Significance Pursuant to the State 23-0227 -Environmental Quality Review Act for the Acquisition of Easements for the Jefferson

Avenue Improvement Project in the Town of Perinton - County Executive Adam J. Bello

MOVED by Legislator Johns, SECONDED by Legislator DiFlorio. ADOPTED: 6-0

23-0229 -Classification of Action and Determination of Significance Pursuant to the State

Environmental Quality Review Act for the Acquisition of Easements for the North Goodman Street Traffic Signal at 786 North Goodman Street in the City of Rochester -

County Executive Adam J. Bello

MOVED by Legislator DiFlorio, SECONDED by Legislator Hebert.

ADOPTED: 6-0

Classification of Action and Determination of Significance Pursuant to the State 23-0231 -

> Environmental Quality Review Act for the Acquisition of Easements for the Brick Schoolhouse Culvert Project in the Town of Hamlin - County Executive Adam J. Bello

MOVED by Legislator Hebert, SECONDED by Legislator Johns. ADOPTED: 6-0

Classification of Action and Determination of Significance Pursuant to the State 23-0233 -

Environmental Quality Review Act for the Acquisition of Property Located at 650 Beahan

Road in the Town of Chili - County Executive Adam J. Bello

MOVED by Legislator Johns, SECONDED by Legislator DiFlorio.

ADOPTED: 6-0

23-0235 - Classification of Action and Determination of Significance Pursuant to the State
Environmental Quality Review Act for the Conveyance of a Permanent Easement on
County Owned Property to the Monroe County Water Authority for Utility Purposes at
637 Flynn Road in the Town of Greece – County Executive Adam J. Bello

MOVED by Legislator DiFlorio, <u>SECONDED</u> by Legislator Hebert. <u>ADOPTED</u>: 6-0

23-0238 - Classification of Action and Determination of Significance Pursuant to the State
Environmental Quality Review Act for the Monroe County Food Scraps Collection Pilot
Program – County Executive Adam J. Bello

MOVED by Legislator Hebert, <u>SECONDED</u> by Legislator Johns. <u>ADOPTED</u>: 6-0

23-0239 - Authorize an Intermunicipal Agreement with the Town of Pittsford for the Collection of Residential Food Scraps as Part of the Monroe County Food Scraps Collection Pilot Program – County Executive Adam J. Bello

MOVED by Legislator Johns, <u>SECONDED</u> by Legislator DiFlorio. ADOPTED: 6-0

OTHER MATTERS

ADJOURNMENT:

There being no other matters, Chairman McCabe adjourned the meeting at 5:20 p.m.

The next meeting of the Environment and Public Works Committee will be Monday, August 21, 2023 at 5:15 P.M.

Respectfully Submitted, Frank Keophetlasy Deputy Clerk of the Legislature

Summary of Minutes

HUMAN SERVICES COMMITTEE

July 25, 2023

5:00 p.m.

Chairman Keller called the meeting to order at 5:01 p.m.

MEMBERS PRESENT: Blake Keller (Chair), Jackie Smith (Vice Chair), Paul Dondorfer, Steve Brew,

Kirk Morris, Michael Yudelson (RMM), Linda Hasman, Albert Blankley,

Carolyn Delvecchio Hoffman

OTHER LEGISLATORS PRESENT: Frank X. Allkofer, Richard B. Milne, Sean M. Delehanty, Howard Maffucci

ADMINISTRATION PRESENT: Adrienne Green (Legislative Liaison), Robert Franklin (CFO), Laura Smith

(Chief Deputy County Attorney), Richard Tantalo (Public Safety Director), Tim Henry (Public Safety Deputy Director), Starr O'Neil (DHS), Thalia

Wright (DHS Commissioner)

<u>PUBLIC FORUM</u>: There were no speakers.

APPROVAL OF MINUTES: The minutes of June 29, 2023 were approved as submitted.

NEW BUSINESS:

23-0225 - Authorize a Contract with Cornell University to Provide Renovation, Repair, and Painting

Training for the Monroe County Childhood Lead Poisoning Prevention Program - County

Executive Adam J. Bello

MOVED by Legislator Smith, SECONDED by Legislator Dondorfer.

ADOPTED: 9-0

23-0242 - Authorize a Contract with the Catholic Diocese of Rochester to Provide Religious Services for

Residents of Monroe Community Hospital - County Executive Adam J. Bello

MOVED by Legislator Dondorfer, SECONDED by Legislator Morris.

ADOPTED: 9-0

23-0243 - Acceptance of a Grant from the New York State Office of Children and Family Services for the

Domestic Violence Advocate Program - County Executive Adam J. Bello

MOVED by Legislator Morris, SECONDED by Legislator Brew.

ADOPTED: 9-0

23-0245 - Acceptance of Two Grants from the New York State Department of Health for the Statewide

Health Care Facility Transformation Program III; Amendment of the 2023-2028 Capital Improvement Program and 2023 Capital Budget to Add a Project Entitled "Wound Care

Equipment" and Authorize Financing - County Executive Adam J. Bello

MOVED by Legislator Brew, SECONDED by Legislator Smith.

ADOPTED: 9-0

Human Services Committee July 25, 2023 Page 2

OTHER MATTERS:

ADJOURNMENT:

There being no other matters, Chairman Keller adjourned the meeting at 5:08 p.m.

The next Human Services Committee meeting is scheduled for Tuesday, August 22, 2023 at 5:00 p.m.

Respectfully submitted, David Grant Clerk of the Legislature

Summary of Minutes PUBLIC SAFETY COMMITTEE July 25, 2023 5:30 p.m.

Chairman Dondorfer called the meeting to order at 5:30 p.m.

MEMBERS PRESENT: Paul Dondorfer (Chair), Sean M. Delehanty, Richard B. Milne

(Vice Chair), Robert Colby, Kirk Morris, Maria Vecchio (RMM), William Burgess, Susan Hughes-Smith, Carolyn

Delvecchio Hoffman

OTHER LEGISLATORS PRESENT: Jackie Smith, Steve Brew, Howard Maffucci, Yversha Roman,

Frank X. Allkofer, Michael Yudelson, Albert Blankley

ADMINISTRATION PRESENT: Adrienne Greene (Legislative Liaison), Robert Franklin (CFO),

Laura Smith (Chief Deputy County Attorney), Korey Brown (Undersheriff, MCSO). Kristine Durante (Probation Administrator), Kim Hinkley (MCSO), Andrea Guzzetta Zury

(Director, HR)

<u>PUBLIC FORUM</u>: There were no speakers.

APPROVAL OF MINUTES: The minutes of June 29, 2023 were approved as submitted.

NEW BUSINESS:

23-0224 - Authorize an Intermunicipal Agreement with Monroe #1 Board of Cooperative Educational Services for the Monroe County Sheriff's Office School Resource Program

- County Executive Adam J. Bello

MOVED by Legislator Milne, <u>SECONDED</u> by Legislator Colby. <u>ADOPTED</u>: 9-0 (Legislator Vecchio Declared Her Interest Prior to the Vote)

23-0226 - Approve the Collective Bargaining Agreement Among the Monroe County Executive,

Monroe County Sheriff's Office and the Monroe County Law Enforcement Association

- County Executive Adam J. Bello

MOVED by Legislator Colby, <u>SECONDED</u> by Legislator Morris. <u>ADOPTED</u>: 9-0 (Legislator Vecchio Declared Her Interest Prior to the Vote)

23-0240 - Acceptance of a Grant from the New York State Division of Criminal Justice Services for the Ignition Interlock Device Non-Installer Enforcement Program and Authorize an Intermunicipal Agreement with the City of Rochester - County Executive Adam J. Bello

MOVED by Legislator Morris, <u>SECONDED</u> by Legislator Delehanty. ADOPTED: 9-0 (Legislator Vecchio Declared Her Interest Prior to the Vote)

23-0241 - Acceptance of Grant from the New York State Division of Criminal Justice Services for the Raise the Age Legislation and Authorize an Intermunicipal Agreement with the

Rochester City School District for an Administrative and Education Liaison Provider for Raise the Age Youth - County Executive Adam J. Bello

MOVED by Legislator Delehanty, <u>SECONDED</u> by Legislator Milne. ADOPTED: 9-0

23-0246 - Authorize a Contract with Benchmark Analytics, LLC for Continued Maintenance of Tracking Software - County Executive Adam J. Bello

MOVED by Legislator Milne, <u>SECONDED</u> by Legislator Colby. <u>ADOPTED</u>: 9-0 (Legislator Vecchio Declared Her Interest Prior to the Vote)

23-0248 - <u>Confirmation of the Appointment of the Conflict Defender</u> - County Executive Adam J. Bello

MOVED by Legislator Colby, <u>SECONDED</u> by Legislator Morris. <u>ADOPTED</u>: 9-0

OTHER MATTERS:

ADJOURNMENT:

There being no other matters, Chairman Dondorfer adjourned the meeting at 5:43 p.m.

The next Public Safety Meeting will be held on Tuesday, August 22, 2023 at 5:30 p.m.

Respectfully submitted, Frank Keophetlasy Deputy Clerk of the Legislature

Summary of Minutes JOINT MEETING OF THE RECREATION & EDUCATION COMMITTEE AND WAYS & MEANS COMMITTEE

July 25, 2023 6:00 p.m.

Chairwoman Smith and Chairman Allkofer called the meeting to order at 6:04 p.m.

RECREATION AND EDUCATION

MEMBERS PRESENT: Frank X. Allkofer (Chair), George J. Hebert, John B. Baynes (RMM),

Mercedes Vazquez Simmons

RECREATION AND EDUCATION

MEMBERS ABSENT: Sean McCabe (Vice Chair) (Excused)

WAYS AND MEANS

MEMBERS PRESENT: Jackie Smith (Chair), Sean M. Delehanty (Vice Chair), Steve Brew,

Paul Dondorfer, Robert J. Colby, Richard B. Milne, Howard Maffucci (RMM), Rachel Barnhart, Yversha M. Roman, Mercedes

Vazquez Simmons, Michael Yudelson

OTHER LEGISLATORS PRESENT:

Albert Blankley

ADMINISTRATION PRESENT: Robert Franklin (Finance Director), Thalia Wright (DHS

Commissioner), Michael J. Garland, P.E. (DES Director), Laura Smith (Chief Deputy County Attorney), Sean Murphy (DES), Adrienne Green (Legislative Liaison), Robert Kiley (Parks), Patrick Meredith (Parks Director), Dr. Deanna Burt-Nanna (MCC President), Amy Grande (Real Property Director), Jennifer Cesario (Controller), Rich Tantalo (Public Safety Director), Tim Henry (Public Safety Deputy Director), Korey Brown (Undersheriff), Darrel Jacob Moore (MCC), Andrea Guzzetta Zury (HR Director),

Paul Ciminelli (Sheriff's Counsel)

OTHERS PRESENT: Patrick W. Pardyjak (Legislature Counsel)

PLEDGE OF ALLEGIANCE: Led by Legislator John B. Baynes

PRESENTATION: Monroe Community College's 2023-2024 Operating Budget

Dr. Deanna Burt-Nanna, President, Monroe Community College

PUBLIC HEARING: Approval of Monroe Community College's 2023-2024 Operating

Budget *There were no speakers.

<u>PUBLIC FORUM</u>: There were no speakers.

APPROVAL OF MINUTES: The minutes of the June 29, 2023 Recreation and Education

Committee Meetings were approved. The June 29, 2023 Ways and

Means Committee were approved.

Joint Recreation and Education and Ways and Means Committee Minutes

NEW BUSINESS:

*Referrals to be considered by both Recreation and Education and Ways and Means Committees.

* 23-0222 - Approval of Monroe Community College's 2023-2024 Annual Budget — County Executive Adam J. Bello

Recreation and Education Committee

MOVED by Legislator Hebert, SECONDED by Legislators Baynes and Vazquez Simmons.

ADOPTED: 4-0

Ways and Means Committee

MOVED by Legislator Delehanty, <u>SECONDED</u> by Legislators Brew, Colby, Dondorfer, Maffucci, Milne and Vazquez Simmons.

A DOPTED 44.0

<u>ADOPTED</u>: 11-0

* 23-0244 - Acceptance of a Gift from Wegmans Food Markets; Amend the 2023 Capital Budget; and Authorize an Interfund Transfer for the Monroe County Parks System-Wide Facilities Renovations Project - County Executive Adam J. Bello

Recreation and Education Committee

MOVED by Legislator Hebert, SECONDED by Legislator Baynes.

ADOPTED: 4-0

Ways and Means Committee

MOVED by Legislator Dondorfer, SECONDED by Legislators Delehanty and Roman.

ADOPTED: 11-0 (Chairwoman Smith Declared Her Interest Prior to the Vote.)

RECREATION AND EDUCATION COMMITTEE ONLY:

OTHER MATTERS

ADJOURNMENT:

There being no other matters, Chairman Allkofer adjourned the meeting at 7:00 p.m.

The next meeting of the Recreation and Education Committee is scheduled for Monday, August 21, 2023 at 6:00 p.m.

Note: Continuation of Ways and Means Committee Agenda Items.

WAYS AND MEANS COMMITTEE ONLY:

PRESENTATION:

Randy Shepard, Independent Auditor, Bonadio & Co.

NEW BUSINESS:

Legislator Brew Moved the remaining Agenda as a whole except for referral nos. 23-0228, 23-0230, 23-0232, 23-0234, 23-0236, 23-0239, 23-0241 and 23-0247 and Legislator Maffucci seconded the motion

ADOPTED: 11-0

23-0224 - Authorize an Intermunicipal Agreement with Monroe #1 Board of Cooperative Educational
Services for the Monroe County Sheriff's Office School Resource Program - County
Executive Adam J. Bello

Joint Recreation and Education and Ways and Means Committee Minutes

MOVED by Legislator Brew, SECONDED by Legislator Maffucci.

ADOPTED: 11-0

23-0225 - Authorize a Contract with Cornell University to Provide Renovation, Repair, and Painting
Training for the Monroe County Childhood Lead Poisoning Prevention Program - County
Executive Adam J. Bello

MOVED by Legislator Brew, SECONDED by Legislator Maffucci.

ADOPTED: 11-0

23-0226 - Approve the Collective Bargaining Agreement Among the Monroe County Executive,

Monroe County Sheriff's Office and the Monroe County Law Enforcement Association County Executive Adam J. Bello

MOVED by Legislator Brew, SECONDED by Legislator Maffucci.

ADOPTED: 11-0

23-0240 - Acceptance of a Grant from the New York State Division of Criminal Justice Services for the Ignition Interlock Device Non-Installer Enforcement Program and Authorize an Intermunicipal Agreement with the City of Rochester – County Executive Adam J. Bello

MOVED by Legislator Brew, SECONDED by Legislator Maffucci.

ADOPTED: 11-0

23-0242 - Authorize a Contract with the Catholic Diocese of Rochester to Provide Religious Services for Residents of Monroe Community Hospital – County Executive Adam J. Bello

MOVED by Legislator Brew, SECONDED by Legislator Maffucci.

ADOPTED: 11-0

23-0243 - Acceptance of a Grant from the New York State Office of Children and Family Services for the Domestic Violence Advocate Program – County Executive Adam J. Bello

MOVED by Legislator Brew, SECONDED by Legislator Maffucci.

ADOPTED: 11-0

23-0245 - Acceptance of Two Grants from the New York State Department of Health for the Statewide

Health Care Facility Transformation Program III; Amendment of the 2023-2028 Capital

Improvement Program and 2023 Capital Budget to Add a Project Entitled "Wound Care

Equipment" and Authorize Financing – County Executive Adam J. Bello

MOVED by Legislator Brew, SECONDED by Legislator Maffucci.

ADOPTED: 11-0

23-0246 - Authorize a Contract with Benchmark Analytics, LLC for Continued Maintenance of Tracking
Software – County Executive Adam J. Bello

MOVED by Legislator Brew, SECONDED by Legislator Maffucci.

ADOPΓED: 11-0

23-0228 - Authorize the Acquisition of Easements for the Jefferson Avenue Improvement Project in the Town of Perinton - County Executive Adam J. Bello

Joint Recreation and Education and Ways and Means Committee Minutes

MOVED by Legislator Delchanty, <u>SECONDED</u> by Legislator Brew. ADOPTED: 11-0

23-0230 - Authorize the Acquisition of Easements for the North Goodman Street Traffic Signal at 786
North Goodman Street in the City of Rochester - County Executive Adam J. Bello

MOVED by Legislator Brew, <u>SECONDED</u> by Legislator Dondorfer. ADOPTED: 11-0

23-0232 - <u>Authorize the Acquisition of Easements for the Brick Schoolhouse Road Culvert Project in the Town of Hamlin</u> - County Executive Adam J. Bello

MOVED by Legislator Dondorfer, <u>SECONDED</u> by Legislator Colby. ADOPTED: 11-0

23-0234 - Authorize the Acquisition of Property Located at 650 Beahan Road in the Town of Chili and Amend Resolution 437 of 1989 to Amend the Lease and Operating Agreement with the Monroe County Airport Authority - County Executive Adam J. Bello

MOVED by Legislator Colby, <u>SECONDED</u> by Legislator Milne. ADOPTED: 11-0

23-0236 - Authorize the Conveyance of a Permanent Easement to the Monroe County Water Authority

for Utility Purposes at 637 Flynn Road in the Town of Greece - County Executive Adam J.

Bello

MOVED by Legislator Milne, <u>SECONDED</u> by Legislator Delehanty. ADOPTED: 11-0

23-0239 - Authorize an Intermunicipal Agreement with the Town of Pittsford for the Collection of Residential Food Scraps as Part of the Monroe County Food Scraps Collection Pilot Program – County Executive Adam J. Bello

MOVED by Legislator Delehanty, <u>SECONDED</u> by Legislators Brew and Maffucci. ADOPTED: 11-0

23-0241 - Acceptance of a Grant from New York State Division of Criminal Justice Services for the Raise the Age Legislation and Authorize an Intermunicipal Agreement with the Rochester City School District for an Administrative and Education Liaison Provider for Raise the Age Youth - County Executive Adam J. Bello

MOVED by Legislator Brew, <u>SECONDED</u> by Legislator Dondorfer. <u>ADOPTED</u>: 11-0

23-0247 - Establishing a Fund Balance Policy - County Executive Adam J. Bello, President Sabrina LaMar, Majority Leader Steve Brew, Minority Leader Yversha Roman, County Legislators Blake Keller, Jackie Smith, Tracy DiFlorio, Frank X. Allkofer, Richard B. Milne, Sean McCabe, Kirk Morris, Mark Johns, Paul Dondorfer, Howard Maffucci, Sean M. Delehanty, Michael Yudelson, Susan Hughes-Smith, George Hebert, Dave Long, Maria Vecchio, John B. Baynes, Kathleen Taylor, Robert Colby, Mercedes Vazquez Simmons, Linda Hasman, Albert Blankley, Ricky Frazier, William Burgess

MOVED by Legislator Dondorfer, <u>SECONDED</u> by Legislators Colby and Maffucci. <u>ADOPTED</u>: 11-0

OTHER MATTERS:

ADJOURNMENT:

There being no other matters, Chairwoman Smith adjourned the meeting at 7:44 p.m.

The next meeting of the Ways and Means Committee will be Tuesday, August 22, 2023 at 6:00 p.m.

Respectfully Submitted, David Grant Clerk of the Legislature



ATTACHMENTS:

Description File Name Type

Proposed
Resolutions for
September 2023

9.12.23_proposed_resolutions.pdf Resolution

By Legis	lators	McCabe	and	Dondorfe
----------	--------	--------	-----	----------

Intro No	,
LOCAL LAW NO.	OF 2023

ENACTING A LOCAL LAW AMENDING CHAPTER 384, ENTITLED "PAWNBROKERS, SECONDHAND DEALERS AND JEWELRY AND COIN EXCHANGE DEALERS"

BE IT ENACTED BY THE LEGISLATURE OF THE COUNTY OF MONROE, as follows:

Section 1. The following provisions of Section 384-4 of the Monroe County Code are hereby amended as follows:

DEALERS

Pawnbrokers, secondhand dealers, and/or jewelry and coin exchange dealers licensed pursuant to this Chapter

JEWELRY AND COIN EXCHANGE DEALER

Persons or business establishments engaged in the business of sale, purchase, or exchange of precious metals and/or jewelry for other objects of precious metal, jewelry, United States currency, bank drafts, other negotiable instruments as defined in the Uniform Commercial Code or any other object or thing of value within Monroe County, including the sale, purchase, or exchange of such goods from Monroe County through Internet commerce sites.

NEW ITEMS

Any article or object that has not been previously purchased at retail and/or which has not been previously used and/or is in a new condition.

SECONDHAND DEALER

Any person or business establishment who deals in the purchase, sale, exchange or pledge as security for a sum of money of any secondhand article within Monroe County, including purchase, sale, exchange or pledge as security for a sum of money of any secondhand article from Monroe County through Internet commerce sites.

- **Section 2.** Section 384-5 of the Monroe County Code is hereby amended as follows:
 - A. It shall be unlawful for a pawnbroker, secondhand dealer or jewelry and coin exchange dealer to purchase any articles, jewelry or precious metals from any person whom such dealer knows to be or has reason to believe to be under the age of 18 years.
 - B. It shall be unlawful for any pawnbroker, secondhand dealer or jewelry and coin exchange dealer to sell, dispose of, destroy, alter or remove from such dealer's premises any articles, jewelry or precious metals until the expiration of 14 calendar days after the acquisition electronic reporting required pursuant to Section 384-9 by such dealer of any such articles, jewelry or precious metals.
 - C. When requested to do so by the appropriate local law enforcement agency in connection with a law enforcement investigation, it shall be unlawful for any pawnbroker, secondhand dealer or jewelry and coin exchange dealer to sell, dispose of, destroy, alter or remove from such dealer's premises any articles, jewelry or precious metals until the expiration of 30 calendar days from the date of the request. Upon the written request of the law enforcement agency, the property shall be held for up to two additional thirty-day periods.

- D. <u>Pawnbrokers, Ssecondhand dealers, and jewelry and coin exchange dealers</u> shall not employ any person who has been convicted within three years of any felony related to the operation of a business or who has had a secondhand-dealer's license revoked or denied within the past <u>five years</u>.
- E. No <u>pawnbrokers</u>, secondhand dealers, or <u>jewelry and coin exchange dealers</u> shall permit his or her place of business to remain open for the transaction of business any time except between the hours of 8:00 a.m. and 11:00 p.m.
- F. Dealers shall only purchase, sell or offer for sale new items which have been purchased from authorized retailers or wholesalers. This provision shall not apply to the purchase or sale of new items purchased from individuals who sell less than three of an identical or same type of goods within one calendar year.
- **Section 3.** The following provisions of Section 384-6 of the Monroe County Code are hereby amended as follows:
 - D(2). Where the owner is not directly involved with the day-to-day operation of said business, the operator must also be included on the application. If a partnership, corporation or other business entity is involved, the application must designate an operator who is involved in the day-to-day operation of the business. In this situation, the secondhand dealer's license shall be issued to the operator; the names, addresses and phone numbers of the partners, officers or principals shall also be listed on the application. All addresses of persons involved shall be home addresses listing street and number.
 - E. Before the issuance of a dealer's license, the Sheriff or his or her representative shall have the right to enter upon such premises during normal business hours for the purpose of making inspections. After a dealer's license has been issued, further inspections of the premises, to ensure compliance with the laws, ordinances and rules and regulations relating to secondhand business, may be made in areas open to the public or other areas with consent any area of the licensed premises.
 - I. No dealer's license shall be issued for a period of <u>onefive</u> years to any applicant that has been found guilty of operating a business without a secondhand dealer's license <u>when required under state</u> or local law.
 - K. The Monroe County Sheriff's office may deny, suspend, or revoke any license granted herein in the following situations:
 - (1) Where the <u>pawnbroker</u>, secondhand dealer, <u>or jewelry and coin exchange dealer</u> has made a false statement in connection with its application; or
 - (2) Where the <u>pawnbroker</u>, secondhand dealer, <u>or jewelry and coin exchange dealer</u> revokes the consent to examine such records and items or refuses to allow inspection of its premises; or
 - (3) Where the pawnbroker, secondhand dealer, or jewelry and coin exchange dealer has more than three violations in one inspection or two convictions of a violation in the calendar year; or
 - (4) Where the pawnbroker, secondhand dealer, or jewelry and coin exchange dealer has violated either federal, state, or local laws or rules and regulations; or
 - (5) Where the pawnbroker, secondhand dealer, or jewelry and coin exchange dealer has violated conditions placed on the dealer's license pursuant to Section 384-6(N); or
 - (6) Failure to pay civil penalties imposed pursuant to Section 384-11(C).

The Monroe County's Sheriff's Office may also deny a license if the applicant is in violation of applicable federal, state, or local laws or rules and regulations at the time of application.

- M. If an application for a license is denied, or an existing license is <u>suspended or</u> revoked, the applicant or holder of the <u>suspended or</u> revoked license <u>shallmay</u>, within 10 calendar days of notice of denial, <u>suspension</u>, or revocation, request reconsideration by the Monroe County Sheriff's office by providing that office with any additional, relevant information. The Monroe County Sheriff's office shall, within 10 calendar days of receipt of the reconsideration materials, issue a final notice of denial, <u>suspension</u>, or revocation setting forth the grounds upon which the license was either denied, <u>suspended</u>, or revoked. Such final notice shall be transmitted by certified or registered mail.
- N. The Monroe County's Sheriff's Office may reinstate a suspended license with conditions under which the dealer shall operate his or her business. Such reinstated license with conditions shall be be signed by the dealer and contain a provision which provides that any violation of the conditions license, as solely determined by the Sheriff, shall be grounds for revoking the license.
- **Section 4.** Section 384-7(A) of the Monroe County Code is hereby amended as follows:
 - A. Secondhand dDealers shall comply with all provisions of federal, state and local laws and ordinances relating to the conduct of businesses and occupation, use and maintenance of the premises and shall ensure that all of their employees and agents do also. Where the secondhand dealer is also a pawn dealer, the secondhand dealer shall comply with Article 5 of the New York State General Business Law entitled "Collateral Loan Brokers Law."
- Section 5. Section 384-9(A) of the Monroe County Code is hereby amended as follows:
 - A. Every pawnbroker, secondhand dealer and jewelry and coin exchange dealer shall furnish to the Monroe County Sheriff all information requested by such agency relative to all records required to be kept under this chapter no later than 48 hours after receipt of any item covered by this chapter (generally herein, a "reportable transaction"). If any items composed wholly or in part of articles, jewelry or precious metals shall be advertised in any newspaper printed in the County of Monroe as having been lost or stolen, and if any items matching such advertised description or any part thereof shall be in or come into possession of any pawnbroker, secondhand dealer or jewelry and coin exchange dealer upon receiving actual written or oral notice of the similarity of description of such articles, such pawnbroker, secondhand dealer or jewelry and coin exchange dealer shall immediately give information relating thereto to the appropriate local law enforcement agency. No disposition of such items shall be effected until authorization to do so is given to such dealer by the appropriate local law enforcement agency.
- **Section 6.** Section 384-9 of the Monroe County Code is hereby amended to include the following provision:
 - C. It shall further be the duty of every pawnbroker, secondhand dealer, or jewelry and coin exchange dealer to affix a tag to each article, jewelry or precious metal received or purchased by the dealer or otherwise in his or her possession. The tag will include the date and time of purchase of said article and will include a brief description of the article or a corresponding ticket number generated via the electronic reporting system required pursuant to this Section 384-9.

- Section 7. Section 384-10 of the Monroe County Code is hereby amended as follows:
 - A. A <u>pawnbroker</u>, secondhand dealer, <u>or jewelry and coin exchange dealer</u> shall release to the Monroe County Sheriff's office any item in the secondhand dealer's possession if:
 - (1) The item is established to be stolen;
 - (2) The owner of the item or the victim of the theft has positively identified the item and provided an affidavit of ownership and made a report of the theft to a law enforcement agency;
 - (3) The stolen property report describes the item by one or more of the following: date, initials, an insurance record, a photograph, a sales receipt, a serial number, specific damage, a statement of facts that show the item is one of a kind or a unique engraving; and
 - (4) The secondhand dealer is given a receipt for the item released.
- **Section 8.** Section 384-11 of the Monroe County Code is hereby amended as follows:

In addition to the ability to suspend or revoke a permit pursuant to Section 384-6(K), Aany violation of the provisions of this chapter shall constitute an offense and shall be punished as follows:

- A. <u>Criminal Penalties.</u> Any person, partnership, corporation or any other legal entity, violating the provisions of this chapter or knowingly failing to take action to prevent the violation of this chapter shall be guilty of a misdemeanor, and upon conviction thereof, shall be punished by a fine not to exceed \$200 for the first offense, \$1,000 for the second offense, and \$3,000 for each subsequent offense. Each such violation shall constitute a separate and distinct offense.
- B. Any local law enforcement agency having jurisdiction shall have the authority, pursuant to New York State Criminal Procedure Law, to issue an appearance ticket subscribed by him/her directing a designated person to appear in a designated local criminal court at a designated future time in connection with the alleged violation of this chapter or any order made hereunder.
- C. <u>Civil Penalties. Any person in violation of this Chapter shall be liable for a civil penalty of not more than \$100 for the first offense, \$400 for a second offense, and \$600 for a third offense. The Monroe County's Sheriff's Office is authorized to compromise any civil penalty. All civil penalties and all fines collected hereunder shall be retained by the County of Monroe.</u>
- D. In addition to the above-provided penalties and punishment, the Monroe County Attorney also may maintain an action or proceeding in the name of the County in a court of competent jurisdiction to compel compliance with the provisions of this chapter or to restrain by injunction any offense against this chapter.
- E. No remedy or penalty specified in this section shall be the exclusive remedy or penalty available to address the violation of the chapter, and each remedy or penalty specified in this section shall be in addition to, and not in substitution for or limitation of, the other remedies or penaltics allowed under other applicable law.
- **B**<u>F</u>. This chapter shall be enforced by any local law enforcement agency having jurisdiction.
- **Section 9**. If any clause, sentence, paragraph, section or article of this local law shall be adjudged by any court of competent jurisdiction to be invalid, such determination shall not affect, impair or invalidate the remainder

thereof, but shall be confined in its operation to the clause, sentence, paragraph, section or article thereof directly involved in the proceeding in which such adjudication shall have been rendered.

Section 10. This local law shall take effect upon filing with the Secretary of State pursuant to Section 27 of the New York Municipal Home Rule Law and the Monroe County Charter.

Agenda/Charter Committee; August 21, 2023 - CV: 4-0

Deleted language is stricken

By Legislators McCabo	and Dondorfer
	Intro. No
	MOTION NO OF 2023
	T LOCAL LAW (INTRO. NO OF 2023), AMENDING CHAPTER 384, NBROKERS, SECONDHAND DEALERS AND JEWELRY AND COIN. LERS", BE TABLED
BE IT MOV	ED, that Local Law (Intro. No of 2023) Amending Chapter 384, entitled
"Pawnbrokers, Second	lhand Dealers and Jewelry and Coin Exchange Dealers" be tabled.
File No. 23-0272.LL	
ADOPTION: Date:	Vote:

By Legislators McCabe and Delehanty
Intro. No
RESOLUTION NO OF 2023
FIXING A PUBLIC HEARING ON LOCAL LAW (INTRO. NO OF 2023) AMENDING CHAPTER 384, ENTITLED "PAWNBROKERS, SECONDHAND DEALERS AND JEWELRY AND COIN EXCHANGE DEALERS"
BE IT RESOLVED BY THE LEGISLATURE OF THE COUNTY OF MONROE, as follows:
Section 1. That there will be a public hearing at 6:15 P.M. on the 10 th day of October, 2023, in the Legislative Chambers in the County Office Building, Rochester, New York on Local Law (Intro. No of 2023) Amending Chapter 384, entitled "Pawnbrokers, Secondhand Dealers and Jewelry and Coin Exchange Dealers".
Section 2. The Clerk of the Legislature is directed to give notice of the time and place of thi public hearing, and a description of the proposed local law, to the news media within the County, and shall conspicuously post a copy of said notice in the office of the Clerk at least five days before said hearing. In addition, the Clerk shall cause said notice to be published once in the official newspapers of general circulation within the County at least five days before said hearing.
Section 3. This local law shall take effect in accordance with the provisions of the Municipal Home Rule Law and the Monroe County Charter.
File No. 23-0272.LL
ADOPTION, Datas Vinter

By	Legislators	Smith	and	Delchanty
----	-------------	-------	-----	-----------

Intro. No	
MOTION NO	OF 2023

PROVIDING THAT RESOLUTION (INTRO. NO. 318 OF 2023), ENTITLED "AUTHORIZING ACQUISITION OF PROPERTY LOCATED AT 650 BEAHAN ROAD IN TOWN OF CHILI AND AMENDING RESOLUTION 437 OF 1989 AMENDING LEASE AND OPERATING AGREEMENT WITH MONROE COUNTY AIRPORT AUTHORITY," BE LIFTED FROM THE TABLE

BE IT MOVED, that Resolution (Intro. No. 318 of 2023), entitled "AUTHORIZING ACQUISITION OF PROPERTY LOCATED AT 650 BEAHAN ROAD IN TOWN OF CHILI AND AMENDING RESOLUTION 437 OF 1989 AMENDING LEASE AND OPERATING AGREEMENT WITH MONROE COUNTY AIRPORT AUTHORITY," be lifted from the table.

File No. 23-0234		
ADOPTION: Date:	 Vote:	

, 0		
	Intro. No	

By Legislators Smith and Delehanty

PROVIDING THAT RESOLUTION (INTRO. NO. 318 OF 2023), ENTITLED "AUTHORIZING ACQUISITION OF PROPERTY LOCATED AT 650 BEAHAN ROAD IN TOWN OF CHILI AND AMENDING RESOLUTION 437 OF 1989 AMENDING LEASE AND OPERATING AGREEMENT WITH MONROE COUNTY AIRPORT AUTHORITY," BE ADOPTED

MOTION NO. _____ OF 2023

BE IT MOVED, that Resolution (Intro. No. 318 of 2023), cntitled "AUTHORIZING ACQUISITION OF PROPERTY LOCATED AT 650 BEAHAN ROAD IN TOWN OF CHILL AND AMENDING RESOLUTION 437 OF 1989 AMENDING LEASE AND OPERATING AGREEMENT WITH MONROE COUNTY AIRPORT AUTHORITY" be adopted.

File No. 23-0234	
ADOPTION: Date:	Vote:

Intro. No. 318

RESOLUTION NO. __ OF 2023

AUTHORIZING ACQUISITION OF PROPERTY LOCATED AT 650 BEAHAN ROAD IN TOWN OF CHILI AND AMENDING RESOLUTION 437 OF 1989 AMENDING LEASE AND OPERATING AGREEMENT WITH MONROE COUNTY AIRPORT AUTHORITY

BE IT RESOLVED BY THE LEGISLATURE OF THE COUNTY OF MONROE, as follows:

DE 11 RESOLVED BY THE LEGISLATURE OF THE COUNTY OF MONROE, as follows.
Section 1. The County Executive, or his designee, is hereby authorized to acquire the property at 650 Beahan Road from Justin Jerzak in an amount not to exceed \$212,000, and to execute all documents for the acquisitions of the property at 650 Beahan Road by contract, along with amendments for direct and consequential costs within the total capital fund(s) appropriation.
Section 2. Resolution 437 of 1989 is hereby amended to authorize the County Executive, or his designee, to amend the Lease and Operating Agreement with the Monroe County Airport Authority, to ado the property commonly known as 650 Beahan Road, Town of Chili, County of Monroe, State of New York, as a rental price equal to the expense and annual debt service that Monroe County will incur to acquire the property.
Section 3. Funding for this acquisition consistent with authorized uses, is included in capita fund 1869 and any capital fund(s) created for the same intended purpose.
Section 4. This resolution shall take effect in accordance with Section C2-7 of the Monroe County Charter.
Ways and Means Committee; July 25, 2023 - CV: 11-0 File No. 23-0234
ADOPTION: Date: Vote:
ACTION BY THE COUNTY EVECUTIVE

SIGNATURE: _____ DATE: ____

EFFECTIVE DATE OF RESOLUTION:

APPROVED: _____ VETOED: ____

Intro.	No		
RESOLUTION	NO	OF	2023

AMENDING RESOLUTION 215 OF 2019, AS AMENDED BY RESOLUTION 315 OF 2022, ACCEPTING ADDITIONAL FUNDING FROM NEW YORK STATE DEPARTMENT OF HEALTH FOR TUBERCULOSIS PREVENTION AND CONTROL PROGRAM

BE IT RESOLVED BY THE LEGISLATURE OF THE COUNTY OF MONROE, as follows:

Section 1. Section 1 of Resolution 215 of 2019, as amended by Resolution 315 of 2022, is hereby amended to read as follows:

The County Executive, or his designee, is hereby authorized to accept a \$1,032,731 \$1,151,680 grant from, and to execute a contract and any amendments thereto with, the New York State Department of Health, for the Tuberculosis Prevention and Control Program, for the period of April 1, 2019 through March 31, 2024.

Section 2. The 2023 operating budget of the Department of Public Health is hereby amended by appropriating the sum of \$118,949 into general fund 9300, funds center 5802020000, Tuberculosis Control Programs.

Section 3. This resolution shall take effect in accordance with Section C2-7 of the Monroe County Charter.

Human Services Committee; August 22, 2023 - CV: 9-0 Ways and Means Committee; August 22, 2023 - CV: 11-0 File No. 23-0257

ADOPTION:	Date	Vote

ACTION BY THE COUNTY EXECUTIVE

APPROVED:	VETOED:	-
SIGNATURE:		DATE:
EFFECTIVE DATE OF RESO	LUTION:	

Added language is <u>underlined</u> Deleted language is stricken

Intro. No
RESOLUTION NO OF 2023
AMENDING RESOLUTION 266 of 2019, AS AMENDED BY RESOLUTION 354 OF 2022, ACCEPTING ADDITIONAL FUNDING FROM COLUMBIA UNIVERSITY AND EXTENDING TIME PERIOD FOR HEALING COMMUNITIES STUDY PROGRAM
BE IT RESOLVED BY THE LEGISLATURE OF THE COUNTY OF MONROE, as follows:
Section 1. Section 1 of Resolution 266 of 2019, as amended by Resolution 354 of 2022, is hereby amended to read as follows:
The County Executive, or his designee, is hereby authorized to accept a \$1,175,364 \$1,461,064 grant from, and to execute a contract and any amendments thereto with, Columbia University for the HEALing Communities Study Program, for the period of July 1, 2019 through March 31, 2023 2024.
Section 2. The 2023 operating budget of the Department of Public Health is hereby amended by appropriating the sum of \$285,700 into general fund 9300, funds center 5809010000, Epidemiology and Disease Control.
Section 3. This resolution shall take effect in accordance with Section C2-7 of the Monroe County Charter.
Human Services Committee; August 22, 2023 - CV: 9-0 Ways and Means Committee; August 22, 2023 - CV: 11-0 File No. 23-0258

ACTION BY THE COUNTY EXECUTIVE

APPROVED: _____ VETOED: ____

ADOPTION: Date: _____ Vote: ____

SIGNATURE: _____ DATE: ____

EFFECTIVE DATE OF RESOLUTION:

Added language is underlined Deleted language is stricken

By Legislators Keller and Smith
Intro. No
RESOLUTION NO OF 2023
ACCEPTING GRANT FROM HEALTH RESEARCH, INC. FOR STRENGTHENING INFRASTRUCTURE, WORKFORCE AND DATA SYSTEMS PROGRAM
BE IT RESOLVED BY THE LEGISLATURE OF THE COUNTY OF MONROE, as follows:
Section 1. The County Executive, or his designee, is hereby authorized to accept a \$1,325,735 grant from, and to execute a contract and any amendments thereto with, Health Research, Inc. for the Strengthening Infrastructure, Workforce and Data Systems Program for the period of December 1, 2023 through November 30, 2027.
Section 2. The 2023 operating budget of Department of Public Health is hereby amended by appropriating the sum of \$265,147 into general fund 9300, funds center 5801010000, Public Health Commissioner.
Section 3. The County Executive, or his designee, is hereby authorized to appropriate up to \$5,000,000 in additional restricted New York State Department of Health emergency placeholder funding upor approval by New York State.
Section 4. The County Executive is hereby authorized to appropriate any subsequent years of the grant award in accordance with the grant terms, to reappropriate any unencumbered balances during the grant period according to the grantor requirements, and to make any necessary funding modifications within grant guidelines to meet contractual commitments, and to enter into any amendments to extend the time period of the grant contract.
Section 5. Should funding of this program be modified or terminated for any reason, the County Executive is hereby authorized to terminate or modify the program and, where applicable, to terminate of abolish some or all positions funded under such program. Any termination or abolishment of positions shall be in accordance with New York State Civil Service Law and, when applicable, the terms of any labor agreement affecting such positions.
Section 6. This resolution shall take effect in accordance with Section C2-7 of the Monroe County Charter.
Human Services Committee; August 22, 2023 - CV: 9-0 Ways and Means Committee; August 22, 2023 - CV: 11-0 File No. 23-0259
ADOPTION: Date: Vote:
ACTION BY THE COUNTY EXECUTIVE
APPROVED: VETOED:
CIONIATEIDE ENATE.

EFFECTIVE DATE OF RESOLUTION:

	Intro. No.	
	RESOLUTION NO OF 2023	
	CT WITH TALLAVERA, LLC TO PROVID DEPARTMENT OF PUBLIC HEALTH E	
BE IT RESOLVED BY	THE LEGISLATURE OF THE COUNTY O	F MONROE, as follows:
any amendments thereto, with To of Public Health Early Intervent	ounty Executive, or his designee, is hereby authors allavera, LLC, to provide nursing services for the fion Program in an amount not to exceed \$107,6 2024, with the option to renew for two (2) adoper year.	Monroe County Departmen 70 for the period of Octobe
	ng for this contract is included in the 2023 operati 300, funds center 5807010000, EI Administration	0 0
Section 3. This re	esolution shall take effect in accordance with S	Section C2-7 of the Monro
Human Services Committee; Au Ways and Means Committee; Au File No. 23-0260		
ADOPTION: Date:	Vote:	
	ACTION BY THE COUNTY EXECUTIVE	
	VETOED:	
SIGNATURE:	DATE:	

EFFECTIVE DATE OF RESOLUTION:

By Legislators Dondorfer and Smith
Intro. No
RESOLUTION NO OF 2023
ACCEPTING GRANT FROM NEW YORK STATE DIVISION OF CRIMINAL JUSTICE SERVICES FOR IMPLEMENTATION OF COMPONENTS OF ACTION PLAN ADDRESSING RACIAL AND ETHNIC DISPARITIES IN YOUTH JUSTICE SYSTEM
BE IT RESOLVED BY THE LEGISLATURE OF THE COUNTY OF MONROE, as follows:
Section 1. The County Executive, or his designee, is hereby authorized to accept a \$50,000 grant from, and to execute a contract and any amendments thereto with, the New York State Division of Criminal Justice Services for implementation of components of a plan to address racial and ethnic disparities in the youth justice system for the period of June 1, 2022 through May 31, 2024.
Section 2. The 2023 operating budget of the Department of Public Safety, Office of Probation and Community Corrections, is hereby amended by appropriating the sum of \$50,000 into general fund 9300, funds center 2403020100, Juvenile Services Family Division.
Section 3. The County Executive is hereby authorized to appropriate any subsequent years of the grant award in accordance with the grant terms, to reappropriate any unencumbered balances during the grant period according to the grantor requirements, and to make any necessary funding modifications within grant guidelines to meet contractual commitments.
Section 4. Should funding of this program be modified or terminated for any reason, the County Executive is hereby authorized to terminate or modify the program and, where applicable, to terminate or abolish some or all positions funded under such program. Any termination or abolishment of positions shall be in accordance with New York State Civil Service Law and, when applicable, the terms of any labor agreement affecting such positions.
Section 5. This resolution shall take effect in accordance with Section C2-7 of the Monroe County Charter.
Public Safety Committee; August 22, 2023 - CV: 9-0 Ways and Means Committee; August 22, 2023 - CV: 11-0 File No. 23-0261
ADOPTION: Date: Vote:
ACTION BY THE COUNTY EXECUTIVE
APPROVED: VETOED:
SIGNATURE: DATE:
EFFECTIVE DATE OF RESOLUTION:

By Legislators Smith and Delehanty

by inclination of the mile be.	,	
	Intro. No	
	RESOLUTION NO	OF 2023
		DIVISION OF HOMELAND SECURITY SECURITY GRANT PROGRAM
BE IT RESOLVED	BY THE LEGISLATURE OF	THE COUNTY OF MONROE, as follows:
from, and to execute a contra	ct and any amendments thereto ices for the FY2020 Cyber Secu	ee, is hereby authorized to accept a \$50,000 grand with, the New York State Division of Homeland rity Grant Program for the period of October 1
	e sum of \$50,000 into internal	Department of Information Services is hereby services fund 9020, funds center 1903010000
the grant award in accordance	e with the grant terms, to reapp grantor requirements, and to m	thorized to appropriate any subsequent years of propriate any unencumbered balances during the make any necessary funding modifications within
Executive is hereby authoriz abolish some or all positions	ed to terminate or modify the planted under such program. A	nodified or terminated for any reason, the County program and, where applicable, to terminate or ny termination or abolishment of positions shal when applicable, the terms of any labor agreement
Section 5. This County Charter.	resolution shall take effect in	accordance with Section C2-7 of the Monroe
Ways and Means Committee; File No. 23-0262	August 22, 2023 - CV: 11-0	
ADOPTION: Date:	Vote:	_
	ACTION BY THE COUNT	Y EXECUTIVE
APPROVED:	VETOED:	
SIGNATURE:	DATE:	
FEEECTIVE DATE OF RE	SOLUTION:	

By	Legis	lators	Johns	and	McCabe

Intro. No	
RESOLUTION NO.	OF 2023

CLASSIFICATION OF ACTION AND DETERMINATION OF SIGNIFICANCE PURSUANT TO STATE ENVIRONMENTAL QUALITY REVIEW ACT FOR DESIGNATION TO SERVE AS LEAD AGENCY, SALE OF COUNTY OWNED PROPERTY LOCATED ALONG CRITTENDEN ROAD IN TOWN OF BRIGHTON, STATE OF NEW YORK

BE IT RESOLVED BY THE LEGISLATURE OF THE COUNTY OF MONROE, as follows:

Section 1. The Monroe County Legislature determines that the sale of the following County owned tax foreclosure property located along Crittenden Road in the Town of Brighton is a Type I action.

<u>Parcel</u>	Offeror	Offered Amount
Pembroke Avenue TA # 148.14-4-8 Town of Brighton	Rochester Gas and Electric Corp 3 City Center, 180 S. Clinton Ave Rochester, New York 14604	\$180,000
Pembroke Avenue TA # 148.14-4-9 Town of Brighton	Rochester Gas and Electric Corp 3 City Center, 180 S. Clinton Ave Rochester, New York 14604	
Pembroke Avenue TA # 148.14-4-10 Town of Brighton	Rochester Gas and Electric Corp 3 City Center, 180 S. Clinton Ave Rochester, New York 14604	
Pembroke Avenue TA # 148.14-4-11 Town of Brighton	Rochester Gas and Electric Corp 3 City Center, 180 S. Clinton Ave Rochester, New York 14604	
Pembroke Avenue TA # 148.14-4-12 Town of Brighton	Rochester Gas and Electric Corp 3 City Center, 180 S. Clinton Ave Rochester, New York 14604	
Pembroke Avenue TA # 148.14-4-13 Town of Brighton	Rochester Gas and Electric Corp 3 City Center, 180 S. Clinton Ave Rochester, New York 14604	
Pembroke Avenue TA # 148.14-4-14 Town of Brighton	Rochester Gas and Electric Corp 3 City Center, 180 S. Clinton Ave Rochester, New York 14604	
Pembroke Avenue TA # 148.14-4-15 Town of Brighton	Rochester Gas and Electric Corp 3 City Center, 180 S. Clinton Ave Rochester, New York 14604	

Rochester Gas and Electric Corp Compton Park TA # 148.14-4-25 3 City Center, 180 S. Clinton Ave. Rochester, New York 14604 Town of Brighton Compton Park Rochester Gas and Electric Corp TA # 148.14-4-26 3 City Center, 180 S. Clinton Ave Rochester, New York 14604 Town of Brighton Rochester Gas and Electric Corp Compton Park TA # 148.14-4-27 3 City Center, 180 S. Clinton Ave. Town of Brighton Rochester, New York 14604 Compton Park Rochester Gas and Electric Corp 3 City Center, 180 S. Clinton Ave TA # 148.14-4-28 Rochester, New York 14604 Town of Brighton Compton Park Rochester Gas and Electric Corp TA # 148.14-4-29 3 City Center, 180 S. Clinton Ave Town of Brighton Rochester, New York 14604 Pembroke Avenue Rochester Gas and Electric Corp TA # 148.14-4-30 3 City Center, 180 S. Clinton Ave Rochester, New York 14604 Town of Brighton Pembroke Avenue Rochester Gas and Electric Corp 3 City Center, 180 S. Clinton Ave TA # 148.14-4-31 Rochester, New York 14604 Town of Brighton Rochester Gas and Electric Corp Pembroke Avenue 3 City Center, 180 S. Clinton Ave. TA # 148.14-4-32 Rochester, New York 14604 Town of Brighton Pembroke Avenue Rochester Gas and Electric Corp TA # 148.14-4-33 3 City Center, 180 S. Clinton Ave. Town of Brighton Rochester, New York 14604 Pembroke Avenue Rochester Gas and Electric Corp TA # 148.14-4-34 3 City Center, 180 S. Clinton Ave. Town of Brighton Rochester, New York 14604 Pembroke Avenue Rochester Gas and Electric Corp 3 City Center, 180 S. Clinton Ave TA # 148.14-4-35 Rochester, New York 14604 Town of Brighton Pembroke Avenue Rochester Gas and Electric Corp TA # 148.14-4-36 3 City Center, 180 S. Clinton Ave. Town of Brighton Rochester, New York 14604 Rochester Gas and Electric Corp Pembroke Avenue TA # 148.14-4-37 3 City Center, 180 S. Clinton Ave Town of Brighton Rochester, New York 14604

Rochester Gas and Electric Corp Compton Park TA # 148.14-4-38 3 City Center, 180 S. Clinton Ave Rochester, New York 14604 Town of Brighton Rochester Gas and Electric Corp Compton Park TA # 148.14-4-39 3 City Center, 180 S. Clinton Ave Rochester, New York 14604 Town of Brighton Compton Park Rochester Gas and Electric Corp 3 City Center, 180 S. Clinton Ave. TA # 148.14-4-40 Town of Brighton Rochester, New York 14604 Rochester Gas and Electric Corp Compton Park TA # 148.14-4-41 3 City Center, 180 S. Clinton Ave Town of Brighton Rochester, New York 14604 Compton Park Rochester Gas and Electric Corp TA # 148.15-1-3 3 City Center, 180 S. Clinton Ave Town of Brighton Rochester, New York 14604 Compton Park Rochester Gas and Electric Corp TA # 148.15-1-4 3 City Center, 180 S. Clinton Ave Rochester, New York 14604 Town of Brighton Rochester Gas and Electric Corp Compton Park TA # 148.15-1-5 3 City Center, 180 S. Clinton Ave Rochester, New York 14604 Town of Brighton Compton Park Rochester Gas and Electric Corp 3 City Center, 180 S. Clinton Ave TA # 148.15-1-6 Rochester, New York 14604 Town of Brighton Compton Park Rochester Gas and Electric Corp 3 City Center, 180 S. Clinton Ave TA # 148.15-1-7 Rochester, New York 14604 Town of Brighton Rochester Gas and Electric Corp Compton Park TA # 148.15-1-8 3 City Center, 180 S. Clinton Ave Rochester, New York 14604 Town of Brighton Rochester Gas and Electric Corp Compton Park 3 City Center, 180 S. Clinton Ave TA # 148.15-1-10 Town of Brighton Rochester, New York 14604 Compton Park Rochester Gas and Electric Corp 3 City Center, 180 S. Clinton Ave TA # 148.15-1-11 Town of Brighton Rochester, New York 14604 Rochester Gas and Electric Corp Compton Park 3 City Center, 180 S. Clinton Ave TA # 148.15-1-12 Town of Brighton Rochester, New York 14604

Belaire Avenue Rochester Gas and Electric Corp TA # 148.15-1-13 3 City Center, 180 S. Clinton Ave Rochester, New York 14604 Town of Brighton Belaire Avenue Rochester Gas and Electric Corp 3 City Center, 180 S. Clinton Ave TA # 148.15-1-14 Rochester, New York 14604 Town of Brighton Rochester Gas and Electric Corp Belaire Avenue 3 City Center, 180 S. Clinton Ave TA # 148.15-1-15 Rochester, New York 14604 Town of Brighton Rochester Gas and Electric Corp Belaire Avenue TA # 148.15-1-16 3 City Center, 180 S. Clinton Ave Rochester, New York 14604 Town of Brighton Belaire Avenue Rochester Gas and Electric Corp TA # 148.15-1-17 3 City Center, 180 S. Clinton Ave Rochester, New York 14604 Town of Brighton Belaire Avenue Rochester Gas and Electric Corp 3 City Center, 180 S. Clinton Ave TA # 148.15-1-18 Rochester, New York 14604 Town of Brighton Belaire Avenue Rochester Gas and Electric Corp 3 City Center, 180 S. Clinton Ave. TA # 148.15-1-19 Rochester, New York 14604 Town of Brighton Belaire Avenue Rochester Gas and Electric Corp TA # 148.15-1-20 3 City Center, 180 S. Clinton Ave Town of Brighton Rochester, New York 14604 Belaire Avenue Rochester Gas and Electric Corp 3 City Center, 180 S. Clinton Ave. TA # 148.15-1-21 Rochester, New York 14604 Town of Brighton Rochester Gas and Electric Corp Belaire Avenue TA # 148.15-1-27 3 City Center, 180 S. Clinton Ave Rochester, New York 14604 Town of Brighton Belaire Avenue Rochester Gas and Electric Corp 3 City Center, 180 S. Clinton Ave TA # 148.15-1-28 Town of Brighton Rochester, New York 14604 Belaire Avenue Rochester Gas and Electric Corp 3 City Center, 180 S. Clinton Ave TA # 148.15-1-29 Rochester, New York 14604 Town of Brighton Belaire Avenue Rochester Gas and Electric Corp TA # 148.15-1-30 3 City Center, 180 S. Clinton Ave Town of Brighton Rochester, New York 14604

Belaire Avenue TA # 148.15-1-31 Town of Brighton	Rochester Gas and Electric Corp 3 City Center, 180 S. Clinton Ave Rochester, New York 14604	
Belaire Avenue TA # 148.15-1-32 Town of Brighton	Rochester Gas and Electric Corp 3 City Center, 180 S. Clinton Ave Rochester, New York 14604	
Belaire Avenue TA # 148.15-1-33 Town of Brighton	Rochester Gas and Electric Corp 3 City Center, 180 S. Clinton Ave Rochester, New York 14604	
Belaire Avenue TA # 148.15-1-34 Town of Brighton	Rochester Gas and Electric Corp 3 City Center, 180 S. Clinton Ave Rochester, New York 14604	
Belaire Avenue TA # 148.15-1-35 Town of Brighton	Rochester Gas and Electric Corp 3 City Center, 180 S. Clinton Ave Rochester, New York 14604	
Belaire Avenue TA # 148.15-1-36 Town of Brighton	Rochester Gas and Electric Corp 3 City Center, 180 S. Clinton Ave Rochester, New York 14604	
Crittenden Road TA # 148.15-1-25 Town of Brighton	Rochester Gas and Electric Corp 3 City Center, 180 S. Clinton Ave Rochester, New York 14604	\$29,000
Crittenden Road TA # 148.15-1-26 Town of Brighton	Rochester Gas and Electric Corp 3 City Center, 180 S. Clinton Ave Rochester, New York 14604	\$29,000

Section 2. The Monroe County Legislature determines that Monroe County is hereby designated as Lead Agency.

Section 3. The Monroe County Legislature has reviewed and considered the Full Environmental Assessment Form dated July 21, 2023, and has considered the potential environmental impacts of the sale of County owned property along Crittenden Road located in the Town of Brighton pursuant to the requirements of State Environmental Quality Review Act and has found that the proposed action will not result in any significant adverse environmental impacts. The Monroe County Legislature hereby issues and adopts the Negative Declaration attached hereto and made a part hereof and determines that an environmental impact statement is not required.

Section 4. The County Executive, or his designee, is hereby authorized to take such actions to comply with the requirements of the State Environmental Quality Review Act, including without limitation, the execution of documents and the filing, distribution, and publication of the documents required under the State Environmental Quality Review Act, and any other actions to implement the intent of this resolution.

Section 5. This resolution shall take effect in accordance with Section C2-7 of the Monroc County Charter.

Environment and Public Works File No. 23-0263	s Committee; August 21, 2023 - CV: 7-0
ADOPTION: Date:	Vote:
	ACTION BY THE COUNTY EXECUTIVE
APPROVED:	VETOED:
SIGNATURE:	DATE:
EFFECTIVE DATE OF RESC	DLUTION:

Full Environmental Assessment Form Part 1 - Project and Setting

Instructions for Completing Part 1

Part 1 is to be completed by the applicant or project sponsor. Responses become part of the application for approval or funding, are subject to public review, and may be subject to further verification.

Complete Part 1 based on information currently available. If additional research or investigation would be needed to fully respond to any item, please answer as thoroughly as possible based on current information; indicate whether missing information does not exist, or is not reasonably available to the sponsor; and, when possible, generally describe work or studies which would be necessary to update or fully develop that information.

Applicants/sponsors must complete all items in Sections A & B. In Sections C, D & E, most items contain an initial question that must be answered either "Yes" or "No". If the answer to the initial question is "Yes", complete the sub-questions that follow. If the answer to the initial question is "No", proceed to the next question. Section F allows the project sponsor to identify and attach any additional information. Section G requires the name and signature of the applicant or project sponsor to verify that the information contained in Part 1 is accurate and complete.

A. Project and Applicant/Sponsor Information.

Name of Action or Project:				
Sale of 30 +/- acres to Rochester Gas & Electric				
Project Location (describe, and attach a general location map):				
South of Crittendon Road				
Brief Description of Proposed Action (include purpose or need):				
RGE is seeking to purchase approximately 30 acres of land (55 separate tax map parcel numbers) from Monroe County (the Property). The Property is located adjacent to property owned by RGE and used for transmission purposes. The Property to be acquired may be used to potentially support substation and transmission upgrades in the future.				
Name of Applicant/Sponsor:	Telephone:			
	·			
Rochester Gas & Electric	E-Mail:			
Address: 3 City Center, 180 S. Clinton Ave.				
City/PO: Rochester	State: NY	Zip Code: 14604		
Project Contact (if not same as sponsor; give name and title/role):	Telephone:			
on Cronin E-Mail:				
Address:				
City/PO:	State:	Zip Code:		
Property Owner (if not same as sponsor):	Telephone:			
	E-Mail:			
Address:				
City/PO:	State:	Zip Code:		

B. Government Approvals

B. Government Approvals, Funding, or Spon assistance.)	sorship. ("Funding" includes grants, loans, ta	x relief, and any other	forms of financial
Government Entity	If Yes: Identify Agency and Approval(s) Required	Application (Actual or p	J
a. City Council, Town Board, ☐Yes ☑No or Village Board of Trustees			
b. City, Town or Village Yes No Planning Board or Commission			
c. City, Town or Yes No Village Zoning Board of Appeals			
d. Other local agencies ☐Yes☑No			
e. County agencies ✓Yes□No	Referral to sell real property.		
f. Regional agencies ☐Yes☑No			
g. State agencies □Yes☑No			
h. Federal agencies ☐Yes☑No			
i. Coastal Resources. i. 1s the project site within a Coastal Area, o	or the waterfront area of a Designated Inland W	aterway?	□Yes ZNo
ii. Is the project site located in a communityiii. Is the project site within a Coastal Erosion	with an approved Local Waterfront Revitalizat h Hazard Area?	ion Program?	☐ Yes ZNo☐ Yes ZNo
C. Planning and Zoning			
C.1. Planning and zoning actions.			
Will administrative or legislative adoption, or amendment of a plan, local law, ordinance, rule or regulation be the only approval(s) which must be granted to enable the proposed action to proceed? If Yes, complete sections C, F and G. If No, proceed to question C.2 and complete all remaining sections and questions in Part 1			
C.2. Adopted land use plans.			
a. Do any municipally adopted (city, town, vil where the proposed action would be located? If Yes, does the comprehensive plan include spe would be located?	ecific recommendations for the site where the p	proposed action	ZYes□No ZYes□No
b. Is the site of the proposed action within any I Brownfield Opportunity Area (BOA); design or other?) If Yes, identify the plan(s): NYS Heritage Area, West Erie Canal Corridor	local or regional special planning district (for enated State or Federal heritage area, watershed in	xample: Greenway; management plan;	✓ Yes □ No
c. Is the proposed action located wholly or part or an adopted municipal farmland protection If Yes, identify the plan(s):	ially within an area listed in an adopted munici n plan?	ipal open space plan,	□Yes ZNo

M	١		q
-\	đ	4	٦

	10.1
C.3. Zoning	
a. Is the site of the proposed action located in a municipality with an adopted zoning law or ordinance. If Yes, what is the zoning classification(s) including any applicable overlay district? Residential Large Lot	☑ Yes □ No
b. Is the use permitted or allowed by a special or conditional use permit?	☑ Yes ☐ No
c. Is a zoning change requested as part of the proposed action? If Yes, i. What is the proposed new zoning for the site?	☐ Yes ☑ No
C.4. Existing community services.	
a. In what school district is the project site located? Rush-Henrietta School District	
a. Itt what school district is the project site located? Austrialmenta School District	- Control of the Cont
b. What police or other public protection forces serve the project site? Brighton Police Department	
c. Which fire protection and emergency medical services serve the project site? West Brighton Fire Protection District	
d. What parks serve the project site? Lynch Woods Nature Park, Lehigh Valley Trail - Ext., Genesee Valley Park	
D. Project Details	
D.1. Proposed and Potential Development	
a. What is the general nature of the proposed action (e.g., residential, industrial, commercial, recreational; if mi components)? Sale of real property	xed, include all
b. a. Total acreage of the site of the proposed action? b. Total acreage to be physically disturbed? c. Total acreage (project site and any contiguous properties) owned or controlled by the applicant or project sponsor? 30+/- acres 0 acres RGE owns 66 27 acres	
c. Is the proposed action an expansion of an existing project or use? i. If Yes, what is the approximate percentage of the proposed expansion and identify the units (e.g., acres, missquare feet)? % Units:	☐ Yes☑ No iles, housing units,
d. Is the proposed action a subdivision, or does it include a subdivision?	Yes ZNo
If Yes, i. Purpose or type of subdivision? (e.g., residential, industrial, commercial; if mixed, specify types)	
ii. Is a cluster/conservation layout proposed? iii. Number of lots proposed?	Yes No
iv. Minimum and maximum proposed lot sizes? Minimum Maximum	
e. Will the proposed action be constructed in multiple phases? i. If No, anticipated period of construction: months ii. If Yes:	☐ Yes ✓ No
 Total number of phases anticipated Anticipated commencement date of phase 1 (including demolition) month year Anticipated completion date of final phase Generally describe connections or relationships among phases, including any contingencies where prodetermine timing or duration of future phases: 	ogress of one phase may
The second secon	

	1910
f. Does the project include new residential uses?	☐Yes ☑ No
If Yes, show numbers of units proposed.	
One Family Two Family Three Family Multiple Family (four or more)	
Initial Phase	
At completion	
of all phases	
g. Does the proposed action include new non-residential construction (including expansions)?	☐ Yes Z No
If Yes,	
i. Total number of structures	
ii. Dimensions (in feet) of largest proposed structure: height; width; and length iii. Approximate extent of building space to be heated or cooled: square feet	
h. Does the proposed action include construction or other activities that will result in the impoundment of any	☐Yes ☑ No
liquids, such as creation of a water supply, reservoir, pond, lake, waste lagoon or other storage?	
If Yes,	
i. Purpose of the impoundment:	
ii. If a water impoundment, the principal source of the water:	ms Other specify:
Sit IS ask and the most of the site of the same of improved advantage and their government	
iii. If other than water, identify the type of impounded/contained liquids and their source.	
iv. Approximate size of the proposed impoundment. Volume: million gallons; surface area:	acres
v. Dimensions of the proposed am or impounding structure: height; length	40105
vi. Construction method/materials for the proposed dam or impounding structure (e.g., earth fill, rock, wood, con	ncrete):
7. Construction memoralis for the proposed data of impounding structure (4.8., carm in) form, were,	
D.2. Project Operations	
a. Does the proposed action include any excavation, mining, or dredging, during construction, operations, or both	? Yes No
(Not including general site preparation, grading or installation of utilities or foundations where all excavated	
materials will remain onsite)	
If Yes:	
i. What is the purpose of the excavation or dredging?	
ii. How much material (including rock, earth, sediments, etc.) is proposed to be removed from the site?	
Volume (specify tons or cubic yards):	
Over what duration of time?	
	ii ii
iii. Describe nature and characteristics of materials to be excavated or dredged, and plans to use, manage or dispo	se of them.
iii. Describe nature and characteristics of materials to be excavated or dredged, and plans to use, manage or dispo	se of them.
iv. Will there be onsite dewatering or processing of excavated materials?	se of them.
iv. Will there be onsite dewatering or processing of excavated materials? If yes, describe.	
iv. Will there be onsite dewatering or processing of excavated materials? If yes, describe. v. What is the total area to be dredged or excavated? acres	
iv. Will there be onsite dewatering or processing of excavated materials? If yes, describe. v. What is the total area to be dredged or excavated? acres vi. What is the maximum area to be worked at any one time?	
iv. Will there be onsite dewatering or processing of excavated materials? If yes, describe. v. What is the total area to be dredged or excavated? vi. What is the maximum area to be worked at any one time? vii. What would be the maximum depth of excavation or dredging? feet	☐ Yes ☐ No
iv. Will there be onsite dewatering or processing of excavated materials? If yes, describe. v. What is the total area to be dredged or excavated? vi. What is the maximum area to be worked at any one time? vii. What would be the maximum depth of excavation or dredging? feet viii. Will the excavation require blasting?	
iv. Will there be onsite dewatering or processing of excavated materials? If yes, describe. v. What is the total area to be dredged or excavated? vi. What is the maximum area to be worked at any one time? vii. What would be the maximum depth of excavation or dredging? feet	☐ Yes ☐ No
iv. Will there be onsite dewatering or processing of excavated materials? If yes, describe. v. What is the total area to be dredged or excavated? vi. What is the maximum area to be worked at any one time? vii. What would be the maximum depth of excavation or dredging? feet viii. Will the excavation require blasting?	☐ Yes ☐ No
iv. Will there be onsite dewatering or processing of excavated materials? If yes, describe. v. What is the total area to be dredged or excavated? vi. What is the maximum area to be worked at any one time? vii. What would be the maximum depth of excavation or dredging? feet viii. Will the excavation require blasting?	☐ Yes ☐ No
iv. Will there be onsite dewatering or processing of excavated materials? If yes, describe. v. What is the total area to be dredged or excavated? vi. What is the maximum area to be worked at any one time? vii. What would be the maximum depth of excavation or dredging? viii. Will the excavation require blasting? ix. Summarize site reclamation goals and plan:	☐Yes☐No
iv. Will there be onsite dewatering or processing of excavated materials? If yes, describe. v. What is the total area to be dredged or excavated? vi. What is the maximum area to be worked at any one time? vii. What would be the maximum depth of excavation or dredging? viii. Will the excavation require blasting? ix. Summarize site reclamation goals and plan: b. Would the proposed action cause or result in alteration of, increase or decrease in size of, or encroachment	☐ Yes ☐ No
iv. Will there be onsite dewatering or processing of excavated materials? If yes, describe. v. What is the total area to be dredged or excavated? vi. What is the maximum area to be worked at any one time? acres vii. What would be the maximum depth of excavation or dredging? feet viii. Will the excavation require blasting? ix. Summarize site reclamation goals and plan: b. Would the proposed action cause or result in alteration of, increase or decrease in size of, or encroachment into any existing wetland, waterbody, shoreline, beach or adjacent area?	☐Yes☐No
iv. Will there be onsite dewatering or processing of excavated materials? If yes, describe. v. What is the total area to be dredged or excavated? vi. What is the maximum area to be worked at any one time? vii. What would be the maximum depth of excavation or dredging? viii. Will the excavation require blasting? ix. Summarize site reclamation goals and plan: b. Would the proposed action cause or result in alteration of, increase or decrease in size of, or encroachment into any existing wetland, waterbody, shoreline, beach or adjacent area? If Yes:	☐Yes☐No☐Yes☐No☐Yes☑No
iv. Will there be onsite dewatering or processing of excavated materials? If yes, describe. v. What is the total area to be dredged or excavated? vi. What is the maximum area to be worked at any one time? acres vii. What would be the maximum depth of excavation or dredging? feet viii. Will the excavation require blasting? ix. Summarize site reclamation goals and plan: b. Would the proposed action cause or result in alteration of, increase or decrease in size of, or encroachment into any existing wetland, waterbody, shoreline, beach or adjacent area?	☐Yes☐No☐Yes☐No☐Yes☑No

17.61

ii. Describe how the proposed action would affect that waterbody or wetland, e.g. excavation, fill, placem alteration of channels, banks and shorelines. Indicate extent of activities, alterations and additions in square proposed actions.	uare feet or acres.
ii. Will the proposed action cause or result in disturbance to bottom sediments?	☐ Yes ☐No
If Yes, describe: iv. Will the proposed action cause or result in the destruction or removal of aquatic vegetation?	☐ Yes ☐ No
If Yes:	
acres of aquatic vegetation proposed to be removed:	
expected acreage of aquatic vegetation remaining after project completion:	
purpose of proposed removal (e.g. beach clearing, invasive species control, boat access):	
proposed method of plant removal:	
if chemical/herbicide treatment will be used, specify product(s):	
. Describe any proposed reclamation/mitigation following disturbance:	
Will the proposed action use, or create a new demand for water?	☐Yes Z No
Yes:	
Total anticipated water usage/demand per day: gallons/day	
Will the proposed action obtain water from an existing public water supply?	☐ Yes ☐ No
Yes:	
Name of district or service area:	
 Does the existing public water supply have capacity to serve the proposal? 	☐ Yes☐ N
Is the project site in the existing district?	☐ Yes☐ N
Is expansion of the district needed?	☐ Yes☐ N
Do existing lines serve the project site?	☐ Yes ☐ N
Will line extension within an existing district be necessary to supply the project? Yes:	☐Yes ☐No
Describe extensions or capacity expansions proposed to serve this project:	
Source(s) of supply for the district:	
v. Is a new water supply district or service area proposed to be formed to serve the project site? Yes:	☐ Yes ☐ No
Applicant/sponsor for new district:	
Date application submitted or anticipated:	
Proposed source(s) of supply for new district:	
v. If a public water supply will not be used, describe plans to provide water supply for the project:	
i. If water supply will be from wells (public or private), what is the maximum pumping capacity:	gallons/minute.
Will the proposed action generate liquid wastes?	☐ Yes 🗷 No
Yes:	
Total anticipated liquid waste generation per day: gallons day	Il annuarements and
Nature of liquid wastes to be generated (e.g., sanitary wastewater, industrial; if combination, describe a	ii components and
approximate volumes or proportions of each):	
Will the proposed action use any existing public wastewater treatment facilities?	□Yes □No
If Yes: Name of wastewater treatment plant to be used:	
Name of district:	
 Does the existing wastewater treatment plant have capacity to serve the project? 	☐ Yes ☐ No
Is the project site in the existing district?	☐ Yes ☐ No
Is expansion of the district needed?	☐ Y es ☐ No

		19.18
Do existing sewer lines se	erve the project site?	☐Yes ☐No
Will a line extension with	in an existing district be necessary to serve the project?	☐Yes☐No
If Yes:		
 Describe extensions of 	or capacity expansions proposed to serve this project:	
v. Will a new wastewater (sewage If Yes:) treatment district be formed to serve the project site?	□Yes□No
Applicant/sponsor for ne	w district:	
Date application submitte		
 What is the receiving wa 	ater for the wastewater discharge?	
y. If public facilities will not be us	sed, describe plans to provide wastewater treatment for the project, including specisification if surface discharge or describe subsurface disposal plans):	ifying proposed
i. Describe any plans or designs to	o capture, recycle or reuse liquid waste:	
Will the proposed action disturb	more than one acre and create stormwater runoff, either from new point	□Yes ✓No
sources (i.e. ditches, pipes, swal source (i.e. sheet flow) during of	les, curbs, gutters or other concentrated flows of stormwater) or non-point construction or post construction?	
If Yes:	will the project create in relation to total size of project parcel?	
7. How much impervious surface	acres (impervious surface)	
Square feet or	acres (parcel size)	
ii. Describe types of new point so		
iii. Where will the stormwater rune groundwater, on-site surface v	off be directed (i.e. on-site stormwater management facility/structures, adjacent pwater or off-site surface waters)?	properties,
If to surface waters, ident	tify receiving water bodies or wetlands:	
Will	ow to adjacent properties?	□Yes□No
iv Does the proposed plan minimi	ize impervious surfaces, use pervious materials or collect and re-use stormwater?	= =
	de, or will it use on-site, one or more sources of air emissions, including fuel	☐Yes ✓ No
combustion, waste incineration,	or other processes or operations?	1 03 2110
If Yes, identify:	the state of the s	
i. Mobile sources during project	operations (e.g., heavy equipment, fleet or delivery vehicles)	
ii. Stationary sources during cons	struction (e.g., power generation, structural heating, batch plant, crushers)	and makeum to a flat the flat of the specimen
iii. Stationary sources during oper	rations (e.g., process emissions, large boilers, electric generation)	
g. Will any air emission sources no	amed in D.2.f (above), require a NY State Air Registration, Air Facility Permit,	☐Yes ZNo
or Federal Clean Air Act Title I		
If Yes:		
i. Is the project site located in an i	Air quality non-attainment area? (Area routinely or periodically fails to meet	□Yes □No
ambient air quality standards fo	r all or some parts of the year)	
	ulated in the application, the project will generate:	
	short tons) of Carbon Dioxide (CO ₂)	
	short tons) of Nitrous Oxide (N2O)	
	short tons) of Perfluorocarbons (PFCs)	
	short tons) of Sulfur Hexafluoride (SF ₆)	
	short tons) of Carbon Dioxide equivalent of Hydroflourocarbons (HFCs)	
Tons/year (short tons) of Hazardous Air Pollutants (HAPs)	

		19:15
h. Will the proposed action generate or emit methane (inclandfills, composting facilities)? If Yes:	luding, but not limited to, sewage treatment plants,	Yes / No
 i. Estimate methane generation in tons/year (metric): ii. Describe any methane capture, control or elimination electricity, flaring): 	measures included in project design (e.g., combustion to go	enerate heat or
i. Will the proposed action result in the release of air polle quarry or landfill operations? If Yes: Describe operations and nature of emissions (e.g.,		∐Yes ∕ /No
j. Will the proposed action result in a substantial increase new demand for transportation facilities or services? If Yes: i. When is the peak traffic expected (Check all that apple Randomly between hours of		Yes No
 iii. Parking spaces: Existing	•	☐Yes☐No access, describe:
 vi. Are public/private transportation service(s) or facilities vii Will the proposed action include access to public transport or other alternative fueled vehicles? viii. Will the proposed action include plans for pedestrian pedestrian or bicycle routes? 	sportation or accommodations for use of hybrid, electric	□Yes□No □Yes□No □Yes□No
 k. Will the proposed action (for commercial or industrial for energy? If Yes: Estimate annual electricity demand during operation of 		□Yes☑No
ii. Anticipated sources/suppliers of electricity for the proof other):	eject (e.g., on-site combustion, on-site renewable, via grid/	local utility, or
iii. Will the proposed action require a new, or an upgrade	, to an existing substation?	□Yes□No
Hours of operation. Answer all items which apply. During Construction:		*

		13.19
n. Will the proposed action produce noise that will e	xceed existing ambient noise levels during construction,	☐ Yes ☑No
operation, or both?		
yes:	1 2	
Provide details including sources, time of day and	duration:	manak dan
. Will the proposed action remove existing natural l Describe:	parriers that could act as a noise barrier or screen?	☐ Yes ☐ No
Will the proposed action have outdoor lighting?	Spain, way hingers and an analysis of the spain and an analysis of the spa	☐ Yes ☑ No
If yes: i. Describe source(s), location(s), height of fixture(s)), direction/aim, and proximity to nearest occupied structures:	
i. Will proposed action remove existing natural barr Describe:	iers that could act as a light barrier or screen?	□Yes□No
. Does the proposed action have the potential to pro-	duce odors for more than one hour per day?	☐ Yes ☑ No
If Yes, describe possible sources, potential freque occupied structures:	ency and duration of odor emissions, and proximity to nearest	
		☐ Yes ☑ No
or chemical products 185 gallons in above ground f Yes:	of petroleum (combined capacity of over 1,100 gallons) storage or any amount in underground storage?	
i. Product(s) to be stored i. Volume(s) per unit time	(e.g., month, year)	
ii. Generally, describe the proposed storage facilities		
. Will the proposed action (commercial, industrial a insecticides) during construction or operation? f Yes: i. Describe proposed treatment(s):	nd recreational projects only) use pesticides (i.e., herbicides,	☐ Yes ☑ No
		10-1-1-1
ii. Will the proposed action use Integrated Pest Ma	nagement Practices? projects only) involve or require the management or disposal	☐ Yes ☐ No☐ Yes ☑ No
of solid waste (excluding hazardous materials)?	projects only) involve of require the management of disposar	_ res _no
Yes: i. Describe any solid waste(s) to be generated durit	ng construction or operation of the facility:	
	ns per(unit of time)	
Oneration: to	ns per (unit of time)	
i. Describe any proposals for on-site minimization	, recycling or reuse of materials to avoid disposal as solid waste	
Operation:	4-4-4-4-4-4-4-4-4-4-4-4-4-4-4-4-4-4-4-	
ii. Proposed disposal methods/facilities for solid wa	ste generated on-site:	
Construction:		whitelit is
Operation:		1111

			(19.6)
s. Does the proposed action include construction or modi	fication of a solid waste ma	nagement facility?	Yes No
If Yes: i. Type of management or handling of waste proposed for the site (e.g., recycling or transfer station, composting, landfill, or other disposal activities):			
ii. Anticipated rate of disposal/processing:			
 Tons/month, if transfer or other non- Tons/hour, if combustion or thermal 		ent, of	
iii. If landfill, anticipated site life:	years		
t. Will the proposed action at the site involve the comme	rcial generation, treatment,	storage, or disposal of hazardo	us Yes No
waste? If Yes:			
i. Name(s) of all hazardous wastes or constituents to be	generated, handled or man	aged at facility:	
ii. Generally describe processes or activities involving h	nazardous wastes or constitu	lents:	
iii. Specify amount to be handled or generated to iv. Describe any proposals for on-site minimization, rec	ons/month cycling or reuse of hazardou	s constituents:	
v. Will any hazardous wastes be disposed at an existing If Yes: provide name and location of facility:	g offsite hazardous waste fac	cility?	□Yes □ No
If No: describe proposed management of any hazardous	wastes which will not be se	nt to a hazardous waste facility	<i>r</i> :
17 TVO. describe proposed management of any tracardous	Wastes William William Co.		
Number 1971			
E. Site and Setting of Proposed Action			
E.1. Land uses on and surrounding the project site			
a. Existing land uses. i. Check all uses that occur on, adjoining and near the	project site		
☐ Urban ☐ Industrial ☑ Commercial ☑ Resid	dential (suburban) 🔲 Ru	ral (non-farm)	
Forest Agriculture Aquatic Othe	r (specify): Recreational Park	and Linear Trail	
m it that of does, Sentrally describes			
b. Land uses and covertypes on the project site.	C	Acreage After	Change
Land use or Covertype	Current Acreage	Project Completion	(Acres +/-)
Roads, buildings, and other paved or impervious surfaces			
Forested	15	15	.0
Meadows, grasslands or brushlands (non- agricultural, including abandoned agricultural)	15	15	0
Agricultural (includes active orchards, field, greenhouse etc.)			
Surface water features (lakes ponds streams rivers etc.)			
(lakes, ponds, streams, rivers, etc.) • Wetlands (freshwater or tidal)			
Non-vegetated (bare rock, earth or fill)	-		
Other Describe:			
		1	

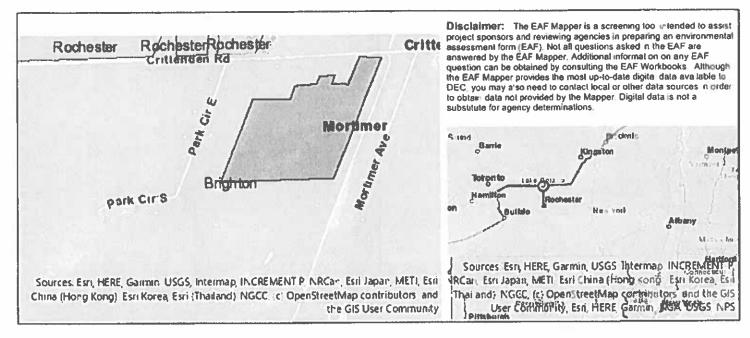
_		13.16
c. Is the project site presently used by members of the commun i. If Yes: explain:	and developed (Andréa de Andréa de A	☐Yes ☑No
d. Are there any facilities serving children, the elderly, people of day care centers, or group homes) within 1500 feet of the proof of Yes, i. Identify Facilities:	with disabilities (e.g., schools, hospitals, licensed bject site?	Yes No
r. Identify I definites.	A-1-1-1-1-1-1-1-1-1-1-1-1-1-1-1-1-1-1-1	
e. Does the project site contain an existing dam?		☐Yes ✓ No
If Yes:		
i. Dimensions of the dam and impoundment:	feet	
Dam height:	feet	
Dam length: Surface area:	acres	
Surface area: Volume impounded:	gallons OR acre-feet	
	Ballotto OT BOIO-1000	
ii. Dam's existing hazard classification:iii. Provide date and summarize results of last inspection:		
f. Has the project site ever been used as a municipal, commerce or does the project site adjoin property which is now, or was If Yes:	ial or industrial solid waste management facility, s at one time, used as a solid waste management faci	□Yes ☑ No lity?
i. Has the facility been formally closed?		☐ Yes☐ No
If yes, cite sources/documentation:		
ii. Describe the location of the project site relative to the bour	ndaries of the solid waste management facility:	10470
iii. Describe any development constraints due to the prior solic	d waste activities:	
g. Have hazardous wastes been generated, treated and/or dispo property which is now or was at one time used to commercia	sed of at the site, or does the project site adjoin ally treat, store and/or dispose of hazardous waste?	Yes Z No
If Yes: i. Describe waste(s) handled and waste management activities	s, including approximate time when activities occurr	ed:
	Addition	
 Potential contamination history. Has there been a reported remedial actions been conducted at or adjacent to the propo- lf Yes: 	spill at the proposed project site, or have any sed site?	☐Yes☑ No
i. Is any portion of the site listed on the NYSDEC Spills Inci Remediation database? Check all that apply:	idents database or Environmental Site	☐ Yes☐ No
Yes - Spills Incidents database	Provide DEC ID number(s):	
Yes - Environmental Site Remediation database Neither database	Provide DEC ID number(s):	
ii. If site has been subject of RCRA corrective activities, descr	ibe control measures:	
iii. Is the project within 2000 feet of any site in the NYSDEC If yes, provide DEC ID number(s):	Environmental Site Remediation database?	☐Yes☐No
iv. If yes to (i), (ii) or (iii) above, describe current status of sit	e(s):	
100 m	Place and a recommendation of the control of the co	

		\d\\/_ □Yes□No
v. Is the project site subject to an institutional control limiting property uses?		LI Y esLINO
 If yes, DEC site ID number: Describe the type of institutional control (e.g., deed restriction or easement): 		
Describe the type of institutional control (e.g., deed restriction or easement): Describe any use limitations:		
Describe any engineering controls:		
Will the project affect the institutional or engineering controls in place?		☐ Yes☐No
Explain:		
2.2. Natural Resources On or Near Project Site		
. What is the average depth to bedrock on the project site? greater than	30 feet	
Are there bedrock outcroppings on the project site?		Yes No
f Yes, what proportion of the site is comprised of bedrock outcroppings?	0 %	
. Predominant soil type(s) present on project site: Aluvial deposits sand w/Cl & Silt	80 %	
Clay with some sand	20 %	
properties and approximate the second	0,0	
. What is the average depth to the water table on the project site? Average: >10	feet	
Drainage status of project site soils: Well Drained: % of site		
Moderately Well Drained: % of site		
Poorly Drained % of site		
Approximate proportion of proposed action site with slopes: 0-10%:	% of site	
Typroximate proportion of proposed action site with stopes. 10-15%:	% of site	
☐ 15% or greater:	% of site	
. Are there any unique geologic features on the project site?		Yes No
If Yes, describe:		
Surface water features.		
i. Does any portion of the project site contain wetlands or other waterbodies (including s	treams, rivers,	✓ Yes No
ponds or lakes)?		
i. Do any wetlands or other waterbodies adjoin the project site?		☑ Yes □ No
Yes to either i or ii, continue. If No, skip to E.2.i.		
i. Are any of the wetlands or waterbodies within or adjoining the project site regulated l	oy any federal,	✓ Yes □No
state or local agency?		
State of total agency:	- Harring information)	
v. For each identified regulated wetland and waterbody on the project site, provide the fe	ollowing information:	
 For each identified regulated wetland and waterbody on the project site, provide the formula. Streams: Name 	Classification	
v. For each identified regulated wetland and waterbody on the project site, provide the formula of the streams: Name Lakes or Ponds: Name	Classification	
 For each identified regulated wetland and waterbody on the project site, provide the feet and streams: Name Lakes or Ponds: Name Wetlands: Name 	Classification	
 iv. For each identified regulated wetland and waterbody on the project site, provide the feet streams: Name Lakes or Ponds: Name Wetlands: Name Wetland No. (if regulated by DEC) 	Classification Classification Approximate Size	□Yes Z No
 iv. For each identified regulated wetland and waterbody on the project site, provide the feet streams: Name Lakes or Ponds: Name Wetlands: Name Wetland No. (if regulated by DEC) Are any of the above water bodies listed in the most recent compilation of NYS water waterbodies? 	Classification Classification Approximate Size	□Yes Z No
 iv. For each identified regulated wetland and waterbody on the project site, provide the feet streams: Name Lakes or Ponds: Name Wetlands: Name Wetland No. (if regulated by DEC) Are any of the above water bodies listed in the most recent compilation of NYS water 	Classification Classification Approximate Size	□Yes Z No
No. For each identified regulated wetland and waterbody on the project site, provide the form of the streams: Name Lakes or Ponds: Name Wetlands: Name Wetland No. (if regulated by DEC) Are any of the above water bodies listed in the most recent compilation of NYS water waterbodies? If yes, name of impaired water body/bodies and basis for listing as impaired:	Classification Classification Approximate Size	☐Yes ☑No
iv. For each identified regulated wetland and waterbody on the project site, provide the form of the streams: Streams: Name Lakes or Ponds: Name Wetlands: Name Wetland No. (if regulated by DEC) Are any of the above water bodies listed in the most recent compilation of NYS water waterbodies? f yes, name of impaired water body/bodies and basis for listing as impaired: Is the project site in a designated Floodway?	Classification Classification Approximate Size	Z Yes □No
iv. For each identified regulated wetland and waterbody on the project site, provide the form of the Streams: Name Lakes or Ponds: Name Wetlands: Name Wetland No. (if regulated by DEC) Are any of the above water bodies listed in the most recent compilation of NYS water waterbodies? f yes, name of impaired water body/bodies and basis for listing as impaired: Is the project site in a designated Floodway? Is the project site in the 100-year Floodplain?	Classification Classification Approximate Size	✓Yes No ✓Yes No
iv. For each identified regulated wetland and waterbody on the project site, provide the form of the streams: Streams: Name Lakes or Ponds: Name Wetlands: Name Wetland No. (if regulated by DEC) Are any of the above water bodies listed in the most recent compilation of NYS water waterbodies? yes, name of impaired water body/bodies and basis for listing as impaired: Is the project site in a designated Floodway? Is the project site in the 100-year Floodplain?	Classification Classification Approximate Size quality-impaired	Yes No Yes No
iv. For each identified regulated wetland and waterbody on the project site, provide the form of the Streams: Name Lakes or Ponds: Name Wetlands: Name Wetland No. (if regulated by DEC) Are any of the above water bodies listed in the most recent compilation of NYS water waterbodies? f yes, name of impaired water body/bodies and basis for listing as impaired: Is the project site in a designated Floodway? Is the project site in the 100-year Floodplain?	Classification Classification Approximate Size quality-impaired	✓Yes No ✓Yes No

12	į	8
101	٦	U.

m. Identify the predominant wildlife species deer	that occupy or use the project site:	deer	
		and the second of the second o	
n. Does the project site contain a designated of Yes: i. Describe the habitat/community (composition)		ion):	□Yes Z No
	1 A COLUMN TO THE PARTY OF THE	14 A.A.	
ii. Source(s) of description or evaluation:iii. Extent of community/habitat:			
Currently:		acres	
Following completion of project as:	proposed:	acres	
• Gain or loss (indicate + or -):		acres	
•			☐ Yes ☑ No
o. Does project site contain any species of plendangered or threatened, or does it contain If Yes Species and listing (endangered or threatened)	n any areas identified as habitat for ar	n endangered or threatened speci	es?
p. Does the project site contain any species of special concern?	of plant or animal that is listed by NY	'S as rare, or as a species of	☐ Yes Z No
If Yes:			
i Species and listing:	Additional to the second secon		
	- Part		1.1
q. Is the project site or adjoining area current If yes, give a brief description of how the pro	tly used for hunting, trapping, fishing oposed action may affect that use:	or shell fishing?	□Yes Z No
E.3. Designated Public Resources On or N	Near Project Site		
a. Is the project site, or any portion of it, loca Agriculture and Markets Law, Article 25- If Yes, provide county plus district name nu	ated in a designated agricultural distri AA, Section 303 and 304?	ct certified pursuant to	□Yes ☑ No
b. Are agricultural lands consisting of highly i. If Yes: acreage(s) on project site? ii. Source(s) of soil rating(s):	productive soils present?		□Yes Z No
	10.14	registered blotic-of	☐Yes Z No
c. Does the project site contain all or part of Natural Landmark? If Yes: i. Nature of the natural landmark: ii. Provide brief description of landmark, in	Biological Community	Geological Feature	[] 1 es [] 140
d. Is the project site located in or does it adjoint If Yes: i. CEA name: Not named ii. Basis for designation: Environmentally see	nsitive	tal Area?	Z Yes□No
iii. Designating agency and date: Agency: F	Rochester, City of Date: 3-14-86		

	13.19
e. Does the project site contain, or is it substantially contiguous to, a building, archaeological site, or district which is listed on the National or State Register of Historic Places, or that has been determined by the Commissi Office of Parks, Recreation and Historic Preservation to be eligible for listing on the State Register of Historic Places:	Yes No oner of the NYS aces?
i. Nature of historic/archaeological resource: Archaeological Site Historic Building or District ii. Name:	
iii. Brief description of attributes on which listing is based:	
f. Is the project site, or any portion of it, located in or adjacent to an area designated as sensitive for archaeological sites on the NY State Historic Preservation Office (SHPO) archaeological site inventory?	☑ Yes ☐No
g. Have additional archaeological or historic site(s) or resources been identified on the project site? If Yes:	Yes No
i. Describe possible resource(s): ii. Basis for identification:	
h. Is the project site within fives miles of any officially designated and publicly accessible federal, state, or local scenic or aesthetic resource? If Yes: i. Identify resource:	☐ Yes Z No
ii. Nature of, or basis for, designation (e.g., established highway overlook, state or local park, state historic trail o etc.):	r scenic byway,
iii. Distance between project and resource: miles.	
 i. Is the project site located within a designated river corridor under the Wild, Scenic and Recreational Rivers Program 6 NYCRR 666? If Yes: i. Identify the name of the river and its designation: 	Yes No
ii. Is the activity consistent with development restrictions contained in 6NYCRR Part 666?	☐Yes ☐No
F. Additional Information Attach any additional information which may be needed to clarify your project. If you have identified any adverse impacts which could be associated with your proposal, please describe those in the proposal of t	mpacts plus any
measures which you propose to avoid or minimize them.	
G. Verification I certify that the information provided is true to the best of my knowledge.	
Applicant/Sponsor Name Patrick T. Gooch Date 2023 07 21	1-
Signature ## 1500 Title Senior Planner	



B.i.i [Coastal or Waterfront Area]	No
B.i.ii [Local Waterfront Revitalization Area]	No
C.2.b. [Special Planning District]	Yes - Digital mapping data are not available for all Special Planning Districts Refer to EAF Workbook.
C.2.b. [Special Planning District - Name]	NYS Heritage Areas:West Erie Canal Corridor
E.1.h [DEC Spills or Remediation Site - Potential Contamination History]	Digital mapping data are not available or are incomplete. Refer to EAF Workbook.
E.1.h.i [DEC Spitls or Remediation Site - Listed]	Digital mapping data are not available or are incomplete. Refer to EAF Workbook.
E.1.h.i [DEC Spills or Remediation Site - Environmental Site Remediation Database]	Digital mapping data are not available or are incomplete. Refer to EAF Workbook.
E.1.h.iii [Within 2,000' of DEC Remediation Site]	No
E.2.g [Unique Geotogic Features]	No
E.2.h.i [Surface Water Features]	Yes
E.2.h.ii [Surface Water Features]	Yes
E.2.h.iii [Surface Water Features]	Yes - Digital mapping information on local and federal wetlands and waterbodies is known to be incomplete. Refer to EAF Workbook.
E.2.h.iv [Surface Water Features - Wetlands Name]	Federal Waters
E.2.h.v [Impaired Water Bodies]	No
E.2.i. [Floodway]	Yes
E.2.j. [100 Year Floodplain]	Yes
E.2.k. [500 Year Floodplain]	Yes
E.2.I. [Aquifers]	No
E.2.n. [Natural Communities]	No

L.Z.O. [Endangered of Threatened Opedes]	INO	18.61
E.2.p. [Rare Plants or Animals]	No	
E.3.a. [Agricultural District]	No	
E.3.c. [National Natural Landmark]	No	
E.3.d [Critical Environmental Area]	Yes	
E.3.d [Critical Environmental Area - Name]	Not named	
E.3.d.ii [Critical Environmental Area - Reason]	Environmentally sensitive	
E.3.d.iii [Critical Environmental Area - Date and Agency]	Agency:Rochester, City of, Date:3-14-86	
E.3.e. [National or State Register of Historic Places or State Eligible Sites]	Digital mapping data are not available or are incomplete. Refer to Workbook.	EAF
E.3.f. [Archeological Sites]	Yes	
E.3.i. [Designated River Corridor]	No	

Full Environmental Assessment Form Part 2 - Identification of Potential Project Impacts

Agency Use Only [If applicable]
Project: Crittenden Road Property Sale
Date: 07/11/2023

Part 2 is to be completed by the lead agency. Part 2 is designed to help the lead agency inventory all potential resources that could be affected by a proposed project or action. We recognize that the lead agency's reviewer(s) will not necessarily be environmental professionals. So, the questions are designed to walk a reviewer through the assessment process by providing a series of questions that can be answered using the information found in Part 1. To further assist the lead agency in completing Part 2, the form identifies the most relevant questions in Part 1 that will provide the information needed to answer the Part 2 question. When Part 2 is completed, the lead agency will have identified the relevant environmental areas that may be impacted by the proposed activity.

If the lead agency is a state agency and the action is in any Coastal Area, complete the Coastal Assessment Form before proceeding with this assessment.

Tips for completing Part 2:

- Review all of the information provided in Part 1.
- Review any application, maps, supporting materials and the Full EAF Workbook.
- Answer each of the 18 questions in Part 2.
- If you answer "Yes" to a numbered question, please complete all the questions that follow in that section.
- If you answer "No" to a numbered question, move on to the next numbered question.
- Check appropriate column to indicate the anticipated size of the impact.
- Proposed projects that would exceed a numeric threshold contained in a question should result in the reviewing agency checking the box "Moderate to large impact may occur."
- The reviewer is not expected to be an expert in environmental analysis.
- If you are not sure or undecided about the size of an impact, it may help to review the sub-questions for the general question and consult the workbook.
- When answering a question consider all components of the proposed activity, that is, the "whole action".
- Consider the possibility for long-term and cumulative impacts as well as direct impacts.
- Answer the question in a reasonable manner considering the scale and context of the project.

1. Impact on Land Proposed action may involve construction on, or physical alteration of, the land surface of the proposed site. (See Part 1. D.1) If "Yes", answer questions a - j. If "No", move on to Section 2.	∠ NC		YES
	Relevant Part I Question(s)	No, or small impact may occur	Moderate to large impact may occur
a. The proposed action may involve construction on land where depth to water table is less than 3 feet.	E2d	U	0
b. The proposed action may involve construction on slopes of 15% or greater.	E2f	0	0
c. The proposed action may involve construction on land where bedrock is exposed, or generally within 5 feet of existing ground surface.	E2a	u	0
d. The proposed action may involve the excavation and removal of more than 1,000 tons of natural material.	D2a	а	L
e. The proposed action may involve construction that continues for more than one year or in multiple phases.	Dle	0	o .
f. The proposed action may result in increased erosion, whether from physical disturbance or vegetation removal (including from treatment by herbicides).	D2e, D2q	О	u
g. The proposed action is, or may be, located within a Coastal Erosion hazard area.	Bli	0	0
h. Other impacts:		נו	а

		\	9.97
2. Impact on Geological Features The proposed action may result in the modification or destruction of, or inhibit access to, any unique or unusual land forms on the site (e.g., cliffs, dunes, minerals, fossils, caves). (See Part 1. E.2.g) If "Yes", answer questions a - c. If "No", move on to Section 3.	iI ☑ NO		YES
	Relevant Part I Question(s)	No, or small impact may occur	Moderate to large impact may occur
a. Identify the specific land form(s) attached:	E2g	_ u:	٥
b. The proposed action may affect or is adjacent to a geological feature listed as a registered National Natural Landmark. Specific feature:	E3c	D	ú
c. Other impacts:		ů.	D D
3. Impacts on Surface Water The proposed action may affect one or more wetlands or other surface water bodies (e.g., streams, rivers, ponds or lakes). (See Part 1. D.2, E.2.h) If "Yes", answer questions a - l. If "No", move on to Section 4.	∠ NC) 🔲	YES
y res , unover questions w i. y vio , inc is on the second	Relevant Part 1 Question(s)	No, or small impact may occur	Moderate to large impact may occur
a. The proposed action may create a new water body.	D2b, D1h		0
b. The proposed action may result in an increase or decrease of over 10% or more than a 10 acre increase or decrease in the surface area of any body of water.	D2b	0	D
c. The proposed action may involve dredging more than 100 cubic yards of material from a wetland or water body.	D2a	0	0
d. The proposed series may involve construction within as adjoining a freshwater or	E2h		0

d. The proposed action may involve construction within or adjoining tidal wetland, or in the bed or banks of any other water body. D2a, D2h e. The proposed action may create turbidity in a waterbody, either from upland erosion, runoff or by disturbing bottom sediments. О D2c f. The proposed action may include construction of one or more intake(s) for withdrawal of water from surface water. D2d g. The proposed action may include construction of one or more outfall(s) for discharge of wastewater to surface water(s). D2e h. The proposed action may cause soil erosion, or otherwise create a source of stormwater discharge that may lead to siltation or other degradation of receiving water bodies. E2h i. The proposed action may affect the water quality of any water bodies within or downstream of the site of the proposed action. j. The proposed action may involve the application of pesticides or herbicides in or D2q, E2h around any water body. k. The proposed action may require the construction of new, or expansion of existing, D1a, D2d wastewater treatment facilities.

			12.24
I. Other impacts:		0	0
4. Impact on groundwater The proposed action may result in new or additional use of ground water, or may have the potential to introduce contaminants to ground water or an aquife (See Part 1. D.2.a, D.2.c, D.2.d, D.2.p, D.2.q, D.2.t) If "Yes", answer questions a - h. If "No", move on to Section 5.	☑ NO		YES
	Relevant Part I Question(s)	No, or small impact may occur	Moderate to large impact may occur
a. The proposed action may require new water supply wells, or create additional demand on supplies from existing water supply wells.	D2c	0	0
b. Water supply demand from the proposed action may exceed safe and sustainable withdrawal capacity rate of the local supply or aquifer. Cite Source:	D2c	0	a
c. The proposed action may allow or result in residential uses in areas without water and sewer services.	DIa, D2c	ם	а
d. The proposed action may include or require wastewater discharged to groundwater.	D2d, E2l		Q.
e. The proposed action may result in the construction of water supply wells in locations where groundwater is, or is suspected to be, contaminated.	D2c, E1f, E1g, E1h		0
f. The proposed action may require the bulk storage of petroleum or chemical products over ground water or an aquifer.	D2p, E2l	0	0
g. The proposed action may involve the commercial application of pesticides within 100 feet of potable drinking water or irrigation sources.	E2h, D2q, E2l, D2c		
h. Other impacts:		0	D
5. Impact on Flooding The proposed action may result in development on lands subject to flooding. (See Part 1. E.2)	∠ NO		YES
If "Yes", answer questions a - g. If "No", move on to Section 6.	Relevant Part I Question(s)	No, or small impact may occur	Moderate to large impact may occur
a. The proposed action may result in development in a designated floodway.	E2i	0	D
b. The proposed action may result in development within a 100 year floodplain.	E2j	a	D
c. The proposed action may result in development within a 500 year floodplain.	E2k	D	0
d. The proposed action may result in, or require, modification of existing drainage patterns.	D2b, D2e	D	O
e. The proposed action may change flood water flows that contribute to flooding.	D2b, E2i, E2j, E2k	П	0
f. If there is a dam located on the site of the proposed action, is the dam in need of repair, or upgrade?	Ele	o	0

				(9.9)
g	Other impacts:		0	
		<u> </u>	-	
6.	Impacts on Air The proposed action may include a state regulated air emission source. (See Part 1. D.2.f., D.2.h, D.2.g) If "Yes", answer questions a - f. If "No", move on to Section 7.	☑ NO		YES
		Relevant Part I Question(s)	No, or small impact may occur	Moderate to large impact may occur
	If the proposed action requires federal or state air emission permits, the action may also emit one or more greenhouse gases at or above the following levels: i. More than 1000 tons/year of carbon dioxide (CO ₂) ii. More than 3.5 tons/year of nitrous oxide (N ₂ O) iii. More than 1000 tons/year of carbon equivalent of perfluorocarbons (PFCs) iv. More than .045 tons/year of sulfur hexafluoride (SF ₆) v. More than 1000 tons/year of carbon dioxide equivalent of hydrochloroflourocarbons (HFCs) emissions vi. 43 tons/year or more of methane	D2g D2g D2g D2g D2g D2g	0 0 0	0000
	The proposed action may generate 10 tons/year or more of any one designated hazardous air pollutant, or 25 tons/year or more of any combination of such hazardous air pollutants.	D2g	a	۵
c.	The proposed action may require a state air registration, or may produce an emissions rate of total contaminants that may exceed 5 lbs. per hour, or may include a heat source capable of producing more than 10 million BTU's per hour.	D2f, D2g	0	0
	The proposed action may reach 50% of any of the thresholds in "a" through "c", above.	D2g		0
e.	The proposed action may result in the combustion or thermal treatment of more than 1 ton of refuse per hour.	D2s	o	0
f.	Other impacts:		0	0
7.	Impact on Plants and Animals The proposed action may result in a loss of flora or fauna. (See Part 1. E.2. If "Yes", answer questions a - j. If "No", move on to Section 8.	nq.)	□NO	✓ YES
		Relevant Part 1 Question(s)	No, or small impact may occur	Moderate to large impact may occur
a.	The proposed action may cause reduction in population or loss of individuals of any threatened or endangered species, as listed by New York State or the Federal government, that use the site, or are found on, over, or near the site.	E2o	Ø	0
b.	The proposed action may result in a reduction or degradation of any habitat used by any rare, threatened or endangered species, as listed by New York State or the federal government.	E2o	Ø	0
c.	The proposed action may cause reduction in population, or loss of individuals, of any species of special concern or conservation need, as listed by New York State or the Federal government, that use the site, or are found on, over, or near the site.	E2p	Ø	
d.	The proposed action may result in a reduction or degradation of any habitat used by any species of special concern and conservation need, as listed by New York State or the Federal government.	E2p	Z	

			12.26
e. The proposed action may diminish the capacity of a registered National Natural Landmark to support the biological community it was established to protect.	ЕЗс	Ø	
f. The proposed action may result in the removal of, or ground disturbance in, any portion of a designated significant natural community. Source:	E2n	Ø	0
g. The proposed action may substantially interfere with nesting/breeding, foraging, or over-wintering habitat for the predominant species that occupy or use the project site.	E2m	Ø	
h. The proposed action requires the conversion of more than 10 acres of forest, grassland or any other regionally or locally important habitat. Habitat type & information source:	Elb	Ø	
i. Proposed action (commercial, industrial or recreational projects, only) involves use of herbicides or pesticides.	D2q	Ø	
j. Other impacts:		Ø	
	<u> </u>		
8. Impact on Agricultural Resources The proposed action may impact agricultural resources. (See Part 1. E.3.a. a If "Yes" answer questions a - h. If "No", move on to Section 9.	and b.)	✓NO	YES
	Relevant Part I Question(s)	No, or small impact may occur	Moderate to large impact may occur
The proposed action may impact agricultural resources. (See Part 1. E.3.a. a	Relevant Part I	No, or small impact	Moderate to large impact may
The proposed action may impact agricultural resources. (See Part 1. E.3.a. a If "Yes", answer questions a - h. If "No", move on to Section 9. a. The proposed action may impact soil classified within soil group 1 through 4 of the	Relevant Part I Question(s)	No, or small impact may occur	Moderate to large impact may occur
The proposed action may impact agricultural resources. (See Part 1. E.3.a. a If "Yes", answer questions a - h. If "No", move on to Section 9. a. The proposed action may impact soil classified within soil group 1 through 4 of the NYS Land Classification System. b. The proposed action may sever, cross or otherwise limit access to agricultural land	Relevant Part I Question(s) E2c, E3b	No, or small impact may occur	Moderate to large impact may occur
The proposed action may impact agricultural resources. (See Part 1. E.3.a. a If "Yes", answer questions a - h. If "No", move on to Section 9. a. The proposed action may impact soil classified within soil group 1 through 4 of the NYS Land Classification System. b. The proposed action may sever, cross or otherwise limit access to agricultural land (includes cropland, hayfields, pasture, vineyard, orchard, etc). c. The proposed action may result in the excavation or compaction of the soil profile of	Relevant Part I Question(s) E2c, E3b E1a, Elb	No, or small impact may occur	Moderate to large impact may occur
 a. The proposed action may impact soil classified within soil group 1 through 4 of the NYS Land Classification System. b. The proposed action may sever, cross or otherwise limit access to agricultural land (includes cropland, hayfields, pasture, vineyard, orchard, etc). c. The proposed action may result in the excavation or compaction of the soil profile of active agricultural land. d. The proposed action may irreversibly convert agricultural land to non agricultural uses, either more than 2.5 acres if located in an Agricultural District, or more than 10 	Relevant Part I Question(s) E2c, E3b E1a, Elb E3b	No, or small impact may occur	Moderate to large impact may occur

C2c

CJ.

П

D

h. Other impacts:

g. The proposed project is not consistent with the adopted municipal Farmland Protection Plan.

١	1	9	7
١	ď	10	ч.

9. Impact on Aesthetic Resources The land use of the proposed action are obviously different from, or are in sharp contrast to, current land use patterns between the proposed project and a scenic or aesthetic resource. (Part 1. E.1.a, E.1.b, E.3.h.) If "Yes", answer questions a - g. If "No", go to Section 10.	∠ N0		YES
	Relevant Part I Question(s)	No, or small impact may occur	Moderate to large impact may occur
a. Proposed action may be visible from any officially designated federal, state, or local scenic or aesthetic resource.	E3h	0	
b. The proposed action may result in the obstruction, elimination or significant screening of one or more officially designated scenic views.	E3h, C2b	0	0
c. The proposed action may be visible from publicly accessible vantage points: i. Seasonally (e.g., screened by summer foliage, but visible during other seasons) ii. Year round	E3h	0	0
d. The situation or activity in which viewers are engaged while viewing the proposed action is:	E3h		
i. Routine travel by residents, including travel to and from work	E2q,		o
ii. Recreational or tourism based activities	Elc	0	0
e. The proposed action may cause a diminishment of the public enjoyment and appreciation of the designated aesthetic resource.	E3h	0	0
f. There are similar projects visible within the following distance of the proposed project: 0-1/2 mile ½-3 mile 3-5 mile 5+ mile	Dia, Ela, Dif, Dig	0	0
g. Other impacts:		0	0
10. Impact on Historic and Archeological Resources The proposed action may occur in or adjacent to a historic or archaeological resource. (Part 1. E.3.e, f. and g.) If "Yes", answer questions a - e. If "No", go to Section 11.	N	0	YES
	Relevant Part I Question(s)	No, or small impact may occur	Moderate to large impact may occur
a. The proposed action may occur wholly or partially within, or substantially contiguous to, any buildings, archaeological site or district which is listed on the National or State Register of Historical Places, or that has been determined by the Commissioner of the NYS Office of Parks, Recreation and Historic Preservation to be eligible for listing on the State Register of Historic Places.	E3e	a	
b. The proposed action may occur wholly or partially within, or substantially contiguous to, an area designated as sensitive for archaeological sites on the NY State Historic Preservation Office (SHPO) archaeological site inventory.	E3f	0	0
c. The proposed action may occur wholly or partially within, or substantially contiguous to, an archaeological site not included on the NY SHPO inventory. Source:	E3g	0	

			19.98
d. Other impacts:		C	U
If any of the above (a-d) are answered "Moderate to large impact may e. occur", continue with the following questions to help support conclusions in Part 3:			
i. The proposed action may result in the destruction or alteration of all or part of the site or property.	E3e, E3g, E3f	D	0
 The proposed action may result in the alteration of the property's setting or integrity. 	E3e, E3f, E3g, E1a, E1b	u	U
The proposed action may result in the introduction of visual elements which are out of character with the site or property, or may alter its setting.	E3e, E3f, E3g, E3h, C2, C3	0	p
11. Impact on Open Space and Recreation The proposed action may result in a loss of recreational opportunities or a reduction of an open space resource as designated in any adopted municipal open space plan. (See Part 1. C.2.c, E.1.c., E.2.q.) If "Yes", answer questions a - e. If "No", go to Section 12.	√ No) [YES
If Tes, unswer questions a - e. If No., go to section 12.	Relevant Part I Question(s)	No, or small impact may occur	Moderate to large impact may occur
a. The proposed action may result in an impairment of natural functions, or "ecosystem services", provided by an undeveloped area, including but not limited to stormwater storage, nutrient cycling, wildlife habitat.	D2e, E1b E2h, E2m, E2o, E2n, E2p	נ	u
b. The proposed action may result in the loss of a current or future recreational resource.	C2a, E1c, C2c, E2q	a	
c. The proposed action may eliminate open space or recreational resource in an area with few such resources.	C2a, C2c E1c, E2q	О	С
d. The proposed action may result in loss of an area now used informally by the community as an open space resource.	C2c, E1c	O	П
e. Other impacts:		O	С
12. Impact on Critical Environmental Areas The proposed action may be located within or adjacent to a critical environmental area (CEA). (See Part 1. E.3.d) If "Yes", answer questions a - c. If "No", go to Section 13.	√ Ne	o [YES
	Relevant Part I Question(s)	No, or small impact may occur	Moderate to large impact may occur
a. The proposed action may result in a reduction in the quantity of the resource or characteristic which was the basis for designation of the CEA.	E3d	ú	נו
b. The proposed action may result in a reduction in the quality of the resource or characteristic which was the basis for designation of the CEA.	E3d	u	L
c. Other impacts:			О

13. Impact on Transportation The proposed action may result in a change to existing transportation systems (See Part 1. D.2.j) If "Yes", answer questions a - f. If "No", go to Section 14.	i. N		YES
	Refevant Part I Question(s)	No, or small impact may occur	Moderate to large impact may occur
a. Projected traffic increase may exceed capacity of existing road network.	D2j	Ø	
b. The proposed action may result in the construction of paved parking area for 500 or more vehicles.	D2j	Ø	
c. The proposed action will degrade existing transit access.	D2j	Ø	
d. The proposed action will degrade existing pedestrian or bicycle accommodations.	D2 _J	[2]	
e. The proposed action may alter the present pattern of movement of people or goods.	D2j	Ø	
f. Other impacts:			0
14. Impact on Energy The proposed action may cause an increase in the use of any form of energy. (See Part 1. D.2.k) If "Yes", answer questions a - e. If "No", go to Section 15.	√ N¢	0 🔲	YES
	Relevant Part I Question(s)	No, or small impact may occur	Moderate to large impact may occur
a. The proposed action will require a new, or an upgrade to an existing, substation.	D2k	а	0
b. The proposed action will require the creation or extension of an energy transmission or supply system to serve more than 50 single or two-family residences or to serve a commercial or industrial use.	D1f, D1q, D2k	D	o
c. The proposed action may utilize more than 2,500 MWhrs per year of electricity.	D2k		0
d. The proposed action may involve heating and/or cooling of more than 100,000 square feet of building area when completed.	Dlg	0	О
e. Other Impacts:			
15. Impact on Noise, Odor, and Light The proposed action may result in an increase in noise, odors, or outdoor ligh (See Part 1. D.2.m., n., and o.) If "Yes", answer questions a - f. If "No", go to Section 16.	ating. V NC) [YES
	Relevant Part I Question(s)	No, or small impact may occur	Moderate to large impact may occur
a. The proposed action may produce sound above noise levels established by local regulation.	D2m		0
b. The proposed action may result in blasting within 1,500 feet of any residence, hospital, school, licensed day care center, or nursing home.	D2m, E1d	0	0
a The proposed action may result in routine odors for more than one hour per day	D2o		П

			19170
d. The proposed action may result in light shining onto adjoining properties.	D2n		С
e. The proposed action may result in lighting creating sky-glow brighter than existing area conditions.	D2n, Ela	С	C
f. Other impacts:		C	U

The proposed action may have an impact on human health from exposure to new or existing sources of contaminants. (See Part 1.D.2.q., E.1. d. f. g. an If "Yes", answer questions a - m. If "No", go to Section 17.	☑ No	D 🗌	YES
	Relevant Part I Question(s)	No,or small impact may cccur	Moderate to large impact may occur
a. The proposed action is located within 1500 feet of a school, hospital, licensed day care center, group home, nursing home or retirement community.	Eld	U	п
b. The site of the proposed action is currently undergoing remediation.	Elg, Elh	0	0
c. There is a completed emergency spill remediation, or a completed environmental site remediation on, or adjacent to, the site of the proposed action.	Elg, Elh	0	С
d. The site of the action is subject to an institutional control limiting the use of the property (e.g., easement or deed restriction).	Elg, Elh	0	υ
e. The proposed action may affect institutional control measures that were put in place to ensure that the site remains protective of the environment and human health.	Elg, Elh	0	u
f. The proposed action has adequate control measures in place to ensure that future generation, treatment and/or disposal of hazardous wastes will be protective of the environment and human health.	D2t	П	נו
g. The proposed action involves construction or modification of a solid waste management facility.	D2q, E1f		u
h. The proposed action may result in the unearthing of solid or hazardous waste.	D2q, E1f	D	0
i. The proposed action may result in an increase in the rate of disposal, or processing, of solid waste.	D2r, D2s		Ü
j. The proposed action may result in excavation or other disturbance within 2000 feet of a site used for the disposal of solid or hazardous waste.	Elf, Elg Elh	С	U
k. The proposed action may result in the migration of explosive gases from a landfill site to adjacent off site structures.	Elf, Elg	0	0
I. The proposed action may result in the release of contaminated leachate from the project site.	D2s, E1f, D2r	О	0
m. Other impacts:			

17. Consistency with Community Plans			
The proposed action is not consistent with adopted land use plans. (See Part 1, C.1, C.2, and C.3.)	NO	√ 1	/ES
If "Yes", answer questions a - h. If "No", go to Section 18.			
	Relevant Part I Question(s)	No, or small impact may occur	Moderate to large impact may occur
a. The proposed action's land use components may be different from, or in sharp contrast to, current surrounding land use pattern(s).	C2, C3, D1a E1a, E1b		
b. The proposed action will cause the permanent population of the city, town or village in which the project is located to grow by more than 5%.	C2	Ø	
c. The proposed action is inconsistent with local land use plans or zoning regulations.	C2, C2, C3	Ø	
d. The proposed action is inconsistent with any County plans, or other regional land use plans.	C2, C2	Ø	
e. The proposed action may cause a change in the density of development that is not supported by existing infrastructure or is distant from existing infrastructure.	C3, D1c, D1d, D1f, D1d, E1b	Z	
f. The proposed action is located in an area characterized by low density development that will require new or expanded public infrastructure.	C4, D2c, D2d D2j	2	
g. The proposed action may induce secondary development impacts (e.g., residential or commercial development not included in the proposed action)	C2a	7	
h. Other:		Ø	
	1	1	
	1	<u> </u>	
18. Consistency with Community Character The proposed project is inconsistent with the existing community character. (See Part 1. C.2, C.3, D.2, E.3)	√ NC) []	YES
The proposed project is inconsistent with the existing community character.	Relevant Part I Question(s)	No, or small impact may occur	Moderate to large impact may occur
The proposed project is inconsistent with the existing community character. (See Part 1. C.2, C.3, D.2, E.3)	Relevant Part I Question(s) E3e, E3f, E3g	No, or small impact	Moderate to large impact may
The proposed project is inconsistent with the existing community character. (See Part 1. C.2, C.3, D.2, E.3) If "Yes", answer questions a - g. If "No", proceed to Part 3. a. The proposed action may replace or eliminate existing facilities, structures, or areas	Relevant Part I Question(s)	No, or small impact may occur	Moderate to large impact may occur
The proposed project is inconsistent with the existing community character. (See Part 1. C.2, C.3, D.2, E.3) If "Yes", answer questions a - g. If "No", proceed to Part 3. a. The proposed action may replace or eliminate existing facilities, structures, or areas of historic importance to the community. b. The proposed action may create a demand for additional community services (e.g.	Relevant Part I Question(s) E3e, E3f, E3g	No, or small impact may occur	Moderate to large impact may occur
The proposed project is inconsistent with the existing community character. (See Part 1. C.2, C.3, D.2, E.3) If "Yes", answer questions a - g. If "No", proceed to Part 3. a. The proposed action may replace or eliminate existing facilities, structures, or areas of historic importance to the community. b. The proposed action may create a demand for additional community services (e.g. schools, police and fire) c. The proposed action may displace affordable or low-income housing in an area where	Relevant Part I Question(s) E3e, E3f, E3g C4 C2, C3, D1f	No, or small impact may occur	Moderate to large impact may occur
The proposed project is inconsistent with the existing community character. (See Part 1. C.2, C.3, D.2, E.3) If "Yes", answer questions a - g. If "No", proceed to Part 3. a. The proposed action may replace or eliminate existing facilities, structures, or areas of historic importance to the community. b. The proposed action may create a demand for additional community services (e.g. schools, police and fire) c. The proposed action may displace affordable or low-income housing in an area where there is a shortage of such housing. d. The proposed action may interfere with the use or enjoyment of officially recognized	Relevant Part I Question(s) E3e, E3f, E3g C4 C2, C3, D1f D1g, E1a	No, or small impact may occur	Moderate to large impact may occur
The proposed project is inconsistent with the existing community character. (See Part 1. C.2, C.3, D.2, E.3) If "Yes", answer questions a - g. If "No", proceed to Part 3. a. The proposed action may replace or eliminate existing facilities, structures, or areas of historic importance to the community. b. The proposed action may create a demand for additional community services (e.g. schools, police and fire) c. The proposed action may displace affordable or low-income housing in an area where there is a shortage of such housing. d. The proposed action may interfere with the use or enjoyment of officially recognized or designated public resources. e. The proposed action is inconsistent with the predominant architectural scale and	Relevant Part I Question(s) E3e, E3f, E3g C4 C2, C3, D1f D1g, E1a C2, E3	No, or small impact may occur	Moderate to large impact may occur

Project : Crittenden Road Property Sal

Date: 07/11/2023

Full Environmental Assessment Form Part 3 - Evaluation of the Magnitude and Importance of Project Impacts Determination of Significance

Part 3 provides the reasons in support of the determination of significance. The lead agency must complete Part 3 for every question in Part 2 where the impact has been identified as potentially moderate to large or where there is a need to explain why a particular element of the proposed action will not, or may, result in a significant adverse environmental impact.

Based on the analysis in Part 3, the lead agency must decide whether to require an environmental impact statement to further assess the proposed action or whether available information is sufficient for the lead agency to conclude that the proposed action will not have a significant adverse environmental impact. By completing the certification on the next page, the lead agency can complete its determination of significance.

Reasons Supporting This Determination:

To complete this section:

- Identify the impact based on the Part 2 responses and describe its magnitude. Magnitude considers factors such as severity, size or extent of an impact.
- Assess the importance of the impact. Importance relates to the geographic scope, duration, probability of the impact occurring, number of people affected by the impact and any additional environmental consequences if the impact were to
- The assessment should take into consideration any design element or project changes.
- Repeat this process for each Part 2 question where the impact has been identified as potentially moderate to large or where there is a need to explain why a particular element of the proposed action will not, or may, result in a significant adverse environmental impact.
- Provide the reason(s) why the impact may, or will not, result in a significant adverse environmental impact
- For Conditional Negative Declarations identify the specific condition(s) imposed that will modify the proposed action so that no significant adverse environmental impacts will result.
- Attach additional sheets, as needed.

This action is for the sale of 55 parcels totaling approximately 30+/- acres. This property sale is adjacent to, or substantially contiguous to, the Lehigh Valley Trail Ext. running north/south from the Erie Canal to the Monroe County owned Lehigh Valley Trail running east/west and the Town of Brighton's Lynch Woods Nature Park. Additionally, the Monroe County owned and managed Genesee Valley Park and Genesee Valley Golf Course is approximately 466+/- feet from this action.

On Part 2 of the FEAF, question #7 indicated that the proposed action may result in a loss of flora or fauna. Currently, these parcels are largely undeveloped. The sale of the parcels may result in development which may cause a loss of flora and fauna on site as the property "will potentially support future substation and transmission upgrades that are in development at this time." Substation and Transmission upgrades may result in clear cutting, filling, and ongoing maintenance to vegetation to the site. The site is not known to host: rare, threatened, or endangered species as listed by New York State or the federal government; any species of special concern or conservation need or any habitat used by the same, as listed by New York State or the federal government. Accordingly, it is not anticipated that any loss of flora or fauna will have no or small impact to the environment.

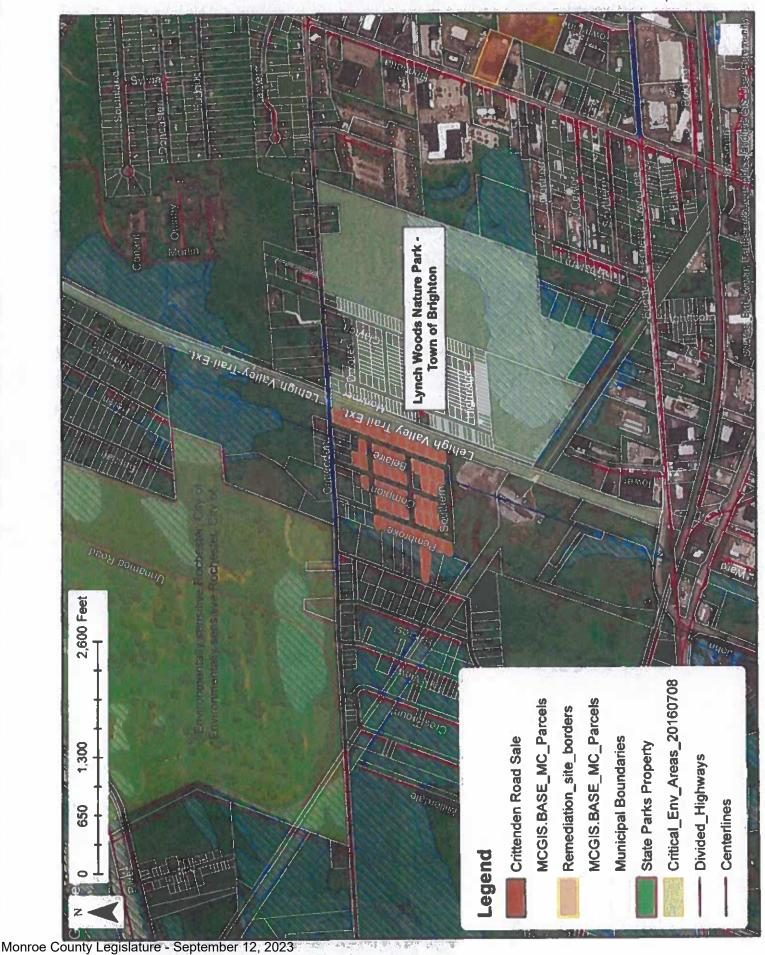
Question #7(d), Impact on Transportation indicated the proposed action may result in a change to existing transportation systems. The Lehigh Valley Trail Ext. is a non-motorized trail that connects cyclists, pedestrians, and hikers to portions of the City of Rochester and the Town's of Brighton and Henrietta. By connections to other existing trails or mixed use paths, users can connect with many Monroe County communities via the Erie Canal Trail, Lehigh Valley Trail, Auburn Trail, Lake Ontarlo State Parkway Trail, the Genesee Riverway Trail, the Genesee Greenway Trail, and others. Accordingly, "future substation and transmission upgrades that are in development at this time" may impact the user experience, due to temporary construction debris, delay, or permanent change due to land use changes from forested and early successional vegetation to developed or commercial land uses. Although, this sale may lead to potential substation and transmission upgrades that may impact the Lehigh Valley Trail the impact is expected to be small and/or temporary in

Question #17, Consistency with Community Plans indicated that the potential development of these parcels for commercial or industrial use is not consistent with the adopted land use plans of the Town of Brighton. The majority of parcels are currently zoned Residential Large Lot (RLL) and future land use maps from "Envision Brighton 2028 - Comprehensive Plan" identify that this area, potentially parcels a part of this sale are identified as Town Parks and Open Space. Specifically, question 17(g) indicates that the proposed action may induce secondary impacts such as clearing of trees and vegetation, access roads, and commercial development in an area currently zoned residential large lot and proposed in a future land use map as Town Parks and Open Space. Although the area is envisioned as Town Park and Open Space, substations and transmission lines for utilities are ubiquitous in Monroe County and the Town of Brighton and are often intermixed into residential, rural, suburban, and commercial land uses. The development of such, may have small impacts to the community and be inconsistent with community plans, however these impacts may be further ameliorated by buffers, barriers, and site design that allow utilities or industrial uses to fit in to existing land uses or be in close proximity to dissimilar land uses.

		Determination of	Significance -	- Type 1 and	Unlisted Actions	
	SEQR Status:	Type 1	Unlisted			
Monroe	Identify portions of County Legislatur	EAF completed for this Project: re - September 12, 2023	Part 1	Part 2	Part 3	

17:33

Upon review of the information recorded on this EAF, as noted, plus this additional support information Monroe County's Geographic Information Services (GIS) and data sets from the Genesee Transportation Council (GTC). New York State, the Federal Government, and other publicly available datasets.
and considering both the magnitude and importance of each identified potential impact, it is the conclusion of the Monroe County as lead agency that:
A. This project will result in no significant adverse impacts on the environment, and, therefore, an environmental impact statement need not be prepared. Accordingly, this negative declaration is issued.
B. Although this project could have a significant adverse impact on the environment, that impact will be avoided or substantially mitigated because of the following conditions which will be required by the lead agency:
There will, therefore, be no significant adverse impacts from the project as conditioned, and, therefore, this conditioned negative declaration is issued. A conditioned negative declaration may be used only for UNLISTED actions (see 6 NYCRR 617.7(d)).
C. This Project may result in one or more significant adverse impacts on the environment, and an environmental impact statement must be prepared to further assess the impact(s) and possible mitigation and to explore alternatives to avoid or reduce thos impacts. Accordingly, this positive declaration is issued.
Name of Action: Crittenden Road Property Sale
Name of Lead Agency: Monroe County
Name of Responsible Officer in Lead Agency: Adam J. Bello
Title of Responsible Officer: County Executive
Signature of Responsible Officer in Lead Agency: Date:
Signature of Preparer (if different from Responsible Officer) Date: 07/11/2023
For Further Information:
Contact Person: Monroe County
Address: 39 West Main Street, Rochester, NY
Telephone Number: 753-1000
E-mail:
For Type I Actions and Conditioned Negative Declarations, a copy of this Notice is sent to:
Chief Executive Officer of the political subdivision in which the action will be principally located (e.g., Town / City / Village of) Other involved agencies (if any) Applicant (if any)
Environmental Notice Bulletin: http://www.dec.ny.gov/enb/enb.html



HILLO, INO,	Intro.	No.	
-------------	--------	-----	--

RESOLUTION NO. __ OF 2023

AUTHORIZING SALE OF COUNTY OWNED PROPERTY LOCATED ALONG CRITTENDEN ROAD IN TOWN OF BRIGHTON, STATE OF NEW YORK

BE IT RESOLVED BY THE LEGISLATURE OF THE COUNTY OF MONROE, as follows:

Section 1. The County Executive, or his designee, is hereby authorized to enter into a contract with the below referenced offeror, to sell the real property identified by the following tax account numbers 148.14-4-8, 148.14-4-9, 148.14-4-10, 148.14-4-11, 148.14-4-12, 148.14-4-13, 148.14-4-14, 148.14-4-15, 148.14-4-25, 148.14-4-26, 148.14-4-27, 148.14-4-28, 148.14-4-29, 148.14-4-30, 148.14-4-31, 148.14-4-32, 148.14-4-33, 148.14-4-34, 148.14-4-35, 148.14-4-36, 148.14-4-37, 148.14-4-38, 148.14-4-39, 148.14-4-40, 148.14-4-41, 148.15-1-3, 148.15-1-4, 148.15-1-5, 148.15-1-6, 148.15-1-7, 148.15-1-8, 148.15-1-10, 148.15-1-11, 148.15-1-12, 148.15-1-13, 148.15-1-14, 148.15-1-15, 148.15-1-16, 148.15-1-17, 148.15-1-18, 148.15-1-19, 148.15-1-20, 148.15-1-21, 148.15-1-27, 148.15-1-28, 148.15-1-29, 148.15-1-30, 148.15-1-31, 148.15-1-32, 148.15-1-33, 148.15-1-35, 148.15-1-36, 148.15-1-25, 148.15-1-26, and to execute all documents necessary for the conveyance, for the purchase price set forth below.

<u>Parcel</u>	Offeror	Offered Amount
Pembroke Avenue TA # 148.14-4-8 Town of Brighton	Rochester Gas and Electric Corp 3 City Center, 180 S. Clinton Ave Rochester, New York 14604	\$180,000
Pembroke Avenue TA # 148.14-4-9 Town of Brighton	Rochester Gas and Electric Corp 3 City Center, 180 S. Clinton Ave Rochester, New York 14604	
Pembroke Avenue TA # 148.14-4-10 Town of Brighton	Rochester Gas and Electric Corp 3 City Center, 180 S. Clinton Ave Rochester, New York 14604	
Pembroke Avenue TA # 148.14-4-11 Town of Brighton	Rochester Gas and Electric Corp 3 City Center, 180 S. Clinton Ave Rochester, New York 14604	
Pembroke Avenue TA # 148.14-4-12 Town of Brighton	Rochester Gas and Electric Corp 3 City Center, 180 S. Clinton Ave Rochester, New York 14604	
Pembroke Avenue TA # 148.14-4-13 Town of Brighton	Rochester Gas and Electric Corp 3 City Center, 180 S. Clinton Ave Rochester, New York 14604	
Pembroke Avenue TA # 148.14-4-14 Town of Brighton	Rochester Gas and Electric Corp 3 City Center, 180 S. Clinton Ave Rochester, New York 14604	

Pembroke Avenue Rochester Gas and Electric Corp 3 City Center, 180 S. Clinton Ave TA # 148.14-4-15 Town of Brighton Rochester, New York 14604 Compton Park Rochester Gas and Electric Corp TA # 148.14-4-25 3 City Center, 180 S. Clinton Ave Town of Brighton Rochester, New York 14604 Compton Park Rochester Gas and Electric Corp TA # 148.14-4-26 3 City Center, 180 S. Clinton Ave Town of Brighton Rochester, New York 14604 Rochester Gas and Electric Corp Compton Park 3 City Center, 180 S. Clinton Ave TA # 148.14-4-27 Rochester, New York 14604 Town of Brighton Compton Park Rochester Gas and Electric Corp TA # 148.14-4-28 3 City Center, 180 S. Clinton Ave Town of Brighton Rochester, New York 14604 Rochester Gas and Electric Corp Compton Park TA # 148.14-4-29 3 City Center, 180 S. Clinton Ave. Rochester, New York 14604 Town of Brighton Pembroke Avenue Rochester Gas and Electric Corp TA # 148.14-4-30 3 City Center, 180 S. Clinton Ave Rochester, New York 14604 Town of Brighton Pembroke Avenue Rochester Gas and Electric Corp 3 City Center, 180 S. Clinton Ave TA # 148.14-4-31 Rochester, New York 14604 Town of Brighton Pembroke Avenue Rochester Gas and Electric Corp 3 City Center, 180 S. Clinton Ave TA # 148.14-4-32 Rochester, New York 14604 Town of Brighton Pembroke Avenue Rochester Gas and Electric Corp TA # 148.14-4-33 3 City Center, 180 S. Clinton Ave Town of Brighton Rochester, New York 14604 Rochester Gas and Electric Corp Pembroke Avenue 3 City Center, 180 S. Clinton Ave TA # 148.14-4-34 Rochester, New York 14604 Town of Brighton Pembroke Avenue Rochester Gas and Electric Corp TA # 148.14-4-35 3 City Center, 180 S. Clinton Ave Rochester, New York 14604 Town of Brighton Pembroke Avenue Rochester Gas and Electric Corp TA # 148.14-4-36 3 City Center, 180 S. Clinton Ave Rochester, New York 14604 Town of Brighton

Pembroke Avenue Rochester Gas and Electric Corp TA # 148.14-4-37 3 City Center, 180 S. Clinton Ave Rochester, New York 14604 Town of Brighton Rochester Gas and Electric Corp Compton Park 3 City Center, 180 S. Clinton Ave TA # 148.14-4-38 Rochester, New York 14604 Town of Brighton Compton Park Rochester Gas and Electric Corp TA # 148.14-4-39 3 City Center, 180 S. Clinton Ave Town of Brighton Rochester, New York 14604 Compton Park Rochester Gas and Electric Corp TA # 148.14-4-40 3 City Center, 180 S. Clinton Ave Town of Brighton Rochester, New York 14604 Compton Park Rochester Gas and Electric Corp TA # 148.14-4-41 3 City Center, 180 S. Clinton Ave Rochester, New York 14604 Town of Brighton Compton Park Rochester Gas and Electric Corp TA # 148.15-1-3 3 City Center, 180 S. Clinton Ave Rochester, New York 14604 Town of Brighton Compton Park Rochester Gas and Electric Corp TA # 148.15-1-4 3 City Center, 180 S. Clinton Ave Town of Brighton Rochester, New York 14604 Compton Park Rochester Gas and Electric Corp TA # 148.15-1-5 3 City Center, 180 S. Clinton Ave. Town of Brighton Rochester, New York 14604 Compton Park Rochester Gas and Electric Corp TA # 148.15-1-6 3 City Center, 180 S. Clinton Ave Town of Brighton Rochester, New York 14604 Compton Park Rochester Gas and Electric Corp TA # 148.15-1-7 3 City Center, 180 S. Clinton Ave Town of Brighton Rochester, New York 14604 Compton Park Rochester Gas and Electric Corp TA # 148.15-1-8 3 City Center, 180 S. Clinton Ave. Town of Brighton Rochester, New York 14604 Compton Park Rochester Gas and Electric Corp TA # 148.15-1-10 3 City Center, 180 S. Clinton Ave. Town of Brighton Rochester, New York 14604 Compton Park Rochester Gas and Electric Corp TA # 148.15-1-11 3 City Center, 180 S. Clinton Ave Town of Brighton Rochester, New York 14604

Compton Park Rochester Gas and Electric Corp TA # 148.15-1-12 3 City Center, 180 S. Clinton Ave Town of Brighton Rochester, New York 14604 Belaire Avenue Rochester Gas and Electric Corp TA # 148.15-1-13 3 City Center, 180 S. Clinton Ave Rochester, New York 14604 Town of Brighton Belaire Avenue Rochester Gas and Electric Corp TA # 148.15-1-14 3 City Center, 180 S. Clinton Ave Rochester, New York 14604 Town of Brighton Belaire Avenue Rochester Gas and Electric Corp 3 City Center, 180 S. Clinton Ave TA # 148.15-1-15 Town of Brighton Rochester, New York 14604 Rochester Gas and Electric Corp Belaire Avenue 3 City Center, 180 S. Clinton Ave TA # 148.15-1-16 Rochester, New York 14604 Town of Brighton Belaire Avenue Rochester Gas and Electric Corp 3 City Center, 180 S. Clinton Ave TA # 148.15-1-17 Town of Brighton Rochester, New York 14604 Belaire Avenue Rochester Gas and Electric Corp 3 City Center, 180 S. Clinton Ave TA # 148.15-1-18 Rochester, New York 14604 Town of Brighton Belaire Avenue Rochester Gas and Electric Corp TA # 148.15-1-19 3 City Center, 180 S. Clinton Ave. Town of Brighton Rochester, New York 14604 Belaire Avenue Rochester Gas and Electric Corp TA # 148.15-1-20 3 City Center, 180 S. Clinton Ave Town of Brighton Rochester, New York 14604 Belaire Avenue Rochester Gas and Electric Corp 3 City Center, 180 S. Clinton Ave TA # 148.15-1-21 Rochester, New York 14604 Town of Brighton Belaire Avenue Rochester Gas and Electric Corp TA # 148.15-1-27 3 City Center, 180 S. Clinton Ave Town of Brighton Rochester, New York 14604 Belaire Avenue Rochester Gas and Electric Corp 3 City Center, 180 S. Clinton Ave TA # 148.15-1-28 Rochester, New York 14604 Town of Brighton Rochester Gas and Electric Corp Belaire Avenue TA # 148.15-1-29 3 City Center, 180 S. Clinton Ave Rochester, New York 14604 Town of Brighton

Belaire Avenue TA # 148.15-1-30 Town of Brighton	Rochester Gas and Electric Corp 3 City Center, 180 S. Clinton Ave Rochester, New York 14604	
Belaire Avenue TA # 148.15-1-31 Town of Brighton	Rochester Gas and Electric Corp 3 City Center, 180 S. Clinton Ave Rochester, New York 14604	
Belaire Avenue TA # 148.15-1-32 Town of Brighton	Rochester Gas and Electric Corp 3 City Center, 180 S. Clinton Ave Rochester, New York 14604	
Belaire Avenue TA # 148.15-1-33 Town of Brighton	Rochester Gas and Electric Corp 3 City Center, 180 S. Clinton Ave Rochester, New York 14604	
Belaire Avenue TA # 148.15-1-34 Town of Brighton	Rochester Gas and Electric Corp 3 City Center, 180 S. Clinton Ave Rochester, New York 14604	
Belaire Avenue TA # 148.15-1-35 Town of Brighton	Rochester Gas and Electric Corp 3 City Center, 180 S. Clinton Ave Rochester, New York 14604	
Belaire Avenue TA # 148.15-1-36 Town of Brighton	Rochester Gas and Electric Corp 3 City Center, 180 S. Clinton Ave Rochester, New York 14604	
Crittenden Road TA # 148.15-1-25 Town of Brighton	Rochester Gas and Electric Corp 3 City Center, 180 S. Clinton Ave Rochester, New York 14604	\$29,000
Crittenden Road TA # 148.15-1-26 Town of Brighton	Rochester Gas and Electric Corp 3 City Center, 180 S. Clinton Ave Rochester, New York 14604	\$29,000
Section 2. This re County Charter.	esolution shall take effect in accordance	with Section C2-7 of the Monroe
Ways and Means Committee; Au File No. 23-0264	ngust 22, 2023 - CV: 11-0	
ADOPTION: Date:	Vote:	
£	ACTION BY THE COUNTY EXECUT	TIVE
APPROVED:	VETOED:	
SIGNATURE:	DATE:	
EFFECTIVE DATE OF RESO	I UTION:	

By Legislators Johns and Smith

Intro. No
RESOLUTION NO OF 2023
ACCEPTING MUNICIPAL WASTE REDUCTION AND RECYCLING GRANT-IN-AID FROM NEW YORK STATE DEPARTMENT OF ENVIRONMENTAL CONSERVATION FOR MUNICIPAL WASTE REDUCTION AND/OR RECYCLING PROJECT
BE IT RESOLVED BY THE LEGISLATURE OF THE COUNTY OF MONROE, as follows:
Section 1. The County Executive, or his designee, is hereby authorized to accept a \$106,592 Municipal Waste Reduction and Recycling Grant-In-Aid from, and execute a contract and any amendments thereto with, the New York State Department of Environmental Conservation, for a Municipal Waste Reduction and/or Recycling Project for the period of January 1, 2023 through December 31, 2023.
Section 2. Funding for this grant, along with 50% matching requirement is included in the 2023 operating budget of the Department of Environmental Services, fund 9009, funds center 8201010000, Solid Waste Administration.
Section 3. This resolution shall take effect in accordance with Section C2-7 of the Monroe County Charter.
Environment & Public Works Committee; August 21, 2023 - CV: 7-0 Ways and Means Committee; August 22, 2023 - CV: 11-0 File No. 23-0265
ADOPTION: Date: Vote:
ACTION BY THE COUNTY EXECUTIVE
APPROVED: VETOED:
SIGNATURE: DATE:
EFFECTIVE DATE OF RESOLUTION:

By Legislators Johns and Smith
Intro. No
RESOLUTION NO OF 2023
ACCEPTING TWO GRANTS FROM NEW YORK STATE DEPARTMENT OF ENVIRONMENTAL CONSERVATION FOR CLIMATE SMART COMMUNITIES FOR CLIMATE VULNERABILITY ASSESSMENT AND CLIMATE ADAPTATION PLAN
BE IT RESOLVED BY THE LEGISLATURE OF THE COUNTY OF MONROE, as follows:
Section 1. The County Executive, or his designee, is hereby authorized to accept a \$75,000 grant from, and execute a contract and any amendments thereto with, the New York State Department of Environmental Conservation for the Climate Vulnerability Assessment.
Section 2. The County Executive, or his designee, is hereby authorized to accept a \$100,000 grant from, and execute a contract and any amendments thereto with, the New York State Department of Environmental Conservation for the Climate Adaptation Plan.
Section 3. The 2023 operating budget of the Department of Environmental Services is hereby amended by appropriating the sum of \$175,000 into general fund 9300, funds center 8301020000 Climate Initiatives.
Section 4. The 2023 operating budget of the Department of Environmental Services is hereby amended by appropriating the sum of \$175,000 of general fund committed fund balance into general fund 9001, funds center 8301020000 Climate Initiatives.
Section 5. The County Executive is hereby authorized to appropriate any subsequent years of the grant award in accordance with the grant terms, to reappropriate any unencumbered balances during the grant period according to the grantor requirements, and to make any necessary funding modifications within grant guidelines to meet contractual commitments.
Section 6. Should funding of this program be modified or terminated for any reason, the County Executive is hereby authorized to terminate or modify the program and, where applicable, to terminate or abolish some or all positions funded under such program. Any termination or abolishment of positions shall be in accordance with New York State Civil Service Law and, when applicable, the terms of any labor agreement affecting such positions.
Section 7. This resolution shall take effect in accordance with Section C2-7 of the Monroe County Charter.
Environment and Pubic Works Committee; August 21, 2023 - CV: 7-0 Ways and Means Committee; August 22, 2023 - CV: 11-0 File No. 23-0266
ADOPTION: Date: Vote:
ACTION BY THE COUNTY EXECUTIVE
APPROVED:VETOED:
SIGNATURE: DATE:
EFFECTIVE DATE OF RESOLUTION:

By Legislators Dondorfer and Smit	B_{V}	Legis	lators	Donde	orfer	and	Sm	it	h
-----------------------------------	---------	-------	--------	-------	-------	-----	----	----	---

by Legislators Dondorter and Smith						
Intro. No						
RESOLUTION NO OF 2023						
EXTENDING PROVISIONS OF SECTION 89-P OF NEW YORK STATE RETIREMENT AND SOCIAL SECURITY LAW TO MEMBERS EMPLOYED AS DEPUTY SHERIFF-CIVIL IN COUNTY OF MONROE						
BE IT RESOLVED BY THE LEGISLATURE OF THE COUNTY OF MONROE, as follows:						
Section 1. Pursuant to Section 89-x of the New York State Retirement and Social Security Law, the Monroe County Legislature hereby authorizes the extension of the provisions of Section 89-p of the New York State Retirement and Social Security Law to those members employed as deputy sheriff-civil in Monroe County.						
Section 2. Funding for this action is included in the 2023 operating budget of the Sheriff's Office, general fund 9001, funds center 3802010000, Civil Bureau, and will be requested in future years' budgets.						
Section 3. This resolution shall take effect in accordance with Section C2-7 of the Monroe County Charter.						
Public Safety Committee; August 22, 2023 - CV: 9-0 Ways and Means Committee; August 22, 2023 - CV: 11-0 File No. 23-0267						
ADOPTION: Date: Vote:						
ACTION BY THE COUNTY EXECUTIVE						

SIGNATURE:	DATE:
FEFECTIVE DATE OF RESOLUTION:	

APPROVED: _____ VETOED: ____

Bv	Legislators	Dondorfer,	Johns,	and	Smith
----	-------------	------------	--------	-----	-------

Intro. No
RESOLUTION NO OF 2023
AMENDING 2023-2028 CAPITAL IMPROVEMENT PROGRAM TO ADD PROJECT ENTITLED "CDC ANNEX – MOD B RENOVATION"
BE IT RESOLVED BY THE LEGISLATURE OF THE COUNTY OF MONROE, as follows:
Section 1. The 2023-2028 Capital Improvement Program is hereby amended to add a project entitled "CDC Annex – Mod B Renovation" in the amount of \$1,000,000.
Section 2. Funding for this project, consistent with authorized uses, will be included in the capital fund to be created and any other capital fund(s) created for the same intended purpose.
Section 3. This resolution shall take effect in accordance with Section C2-7 of the Monroe County Charter.
Public Safety Committee; August 22, 2023 - CV: 9-0 Environment and Public Works Committee; August 21, 2023 - CV: 7-0 Ways and Means Committee; August 22, 2023 - CV: 11-0 File No. 23-0268
ADOPTION: Date: Vote:
ACTION BY THE COUNTY EXECUTIVE
APPROVED: VETOED:
SIGNATURE: DATE:
EFFECTIVE DATE OF RESOLUTION:

By Legislators Dondorfer, Johns and Smith	B_V	Legislators	Dondorfer,	Johns	and	Smith
---	-------	-------------	------------	-------	-----	-------

Intro.	No		
RESOLUTION	NO.	OF	2023

BOND RESOLUTION DATED SEPTEMBER 12, 2023

RESOLUTION AUTHORIZING THE ISSUANCE OF \$1,000,000 BONDS OF THE COUNTY OF MONROE, NEW YORK, TO FINANCE THE COST OF THE CDC ANNEX - MOD B RENOVATION, IN AND FOR SAID COUNTY, AT AN ESTIMATED MAXIMUM COST OF \$1,000,000

BE IT RESOLVED BY THE AFFIRMATIVE VOTE OF **NOT LESS THAN TWO-THIRDS OF THE TOTAL VOTING STRENGTH** OF THE LEGISLATURE OF THE COUNTY OF MONROE, as follows:

Section 1. For the object or purpose of financing the cost of the renovation of Mod B at the Children's Detention Center Annex in the Town of Brighton, in and for the County of Monroe, New York (the "County"), there are hereby authorized to be issued \$1,000,000 bonds of the County, pursuant to the provisions of the Local Finance Law. The duly adopted current Capital Budget of the County, to the extent inconsistent herewith, is hereby amended to provide for the appropriation of the amount hereby authorized to pay the cost of the aforesaid specific object or purpose. The period of probable usefulness of the aforesaid specific object or purpose is twenty-five (25) years, pursuant to subdivision 12(a)(1) of paragraph a of Section 11,00 of the Local Finance Law.

Section 2. The maximum estimated cost thereof is \$1,000,000, and the plan for the financing thereof is by the issuance of \$1,000,000 bonds of said County herein authorized; provided, however, that to the extent any state and/or federal aid and/or grant and/or gift is received for the aforesaid purpose, the County Executive, or his designee, is hereby authorized to accept and shall use such funds to redeem any outstanding indebtedness incurred for such purpose or apply it, dollar for dollar, to reduce the amount of bonds to be issued for such purpose.

Section 3. The faith and credit of the County are hereby irrevocably pledged for the payment of the principal of and interest on such obligations as the same respectively become due and payable. An annual appropriation shall be made in each year sufficient to pay the principal of and interest on such obligations becoming due and payable in such year. There shall annually be levied on all the taxable real property of said County a tax sufficient to pay the principal of and interest on such obligations as the same become due and payable.

Section 4. Subject to the provisions of the Local Finance Law, the power to authorize the issuance of and to sell the bonds and bond anticipation notes in anticipation of the issuance and sale of the bonds herein authorized, including renewals of such notes, is hereby delegated to the Director of Finance - Chief Financial Officer, the chief fiscal officer of the County under the Local Finance Law. The Director of Finance - Chief Financial Officer may sell such bonds or notes at public or private sale, at a discount or premium, at fixed or variable rates of interest or at no interest whatsoever, or as capital appreciation bonds, and with such amortization of principal as the Director of Finance – Chief Financial Officer shall determine is most favorable to the County, and in compliance with any rules of the State Comptroller applicable thereto. Such bonds or notes shall be of such terms, form and contents, and shall be sold in such manner, as may be prescribed by said Director of Finance - Chief Financial Officer, consistent with the provisions of the Local Finance Law. The Director of Finance - Chief Financial Officer may, in the event it is determined to issue

variable rate bonds or notes, enter into such agreements as said officer finds reasonable to facilitate the issuance, sale, resale and repurchase of such bonds or notes, as authorized under Section 54.90 of the Local Finance Law. The Director of Finance - Chief Financial Officer is also authorized to enter into such agreements and take such other action as may be necessary or appropriate and lawful to assure that, to the extent possible, (i) interest on the bonds and notes authorized hereby will not be includable in the gross income, for federal income tax purposes, of the recipients thereof, and (ii) to enable the purchaser thereof to comply with Securities and Exchange Commission Rule 15c2-12. The Director of Finance – Chief Financial Officer is hereby further delegated all powers of this County Legislature with respect to agreements for credit enhancement, derived from and pursuant to Section 168.00 of the Local Finance Law, for such bonds or notes, including, but not limited to the determination of the provider of such credit enhancement facility or facilities and the terms and contents of any agreement or agreements related thereto.

Section 5. All other matters, except as provided herein, relating to such bonds or notes, including prescribing whether manual or facsimile signatures shall appear on said bonds or notes, prescribing the method for the recording of ownership of said bonds or notes, appointing the fiscal agent or agents for said bonds or notes, providing for the printing and delivery of said bonds or notes (and if said bonds or notes are to be executed in the name of the County by only facsimile signatures, providing for the manual countersignature of a fiscal agent or of a designated official of the County), the date, form, denominations, maturities, interest rate or rates, terms of and manner of sale and interest payment dates, place or places of payment, and also including the consolidation with other issues, shall be determined by the Director of Finance - Chief Financial Officer. The Director of Finance - Chief Financial Officer may elect to become the fiscal agent for the bonds or notes, or may contract on behalf of the County for this service pursuant to the Local Finance Law. Such bonds or notes shall contain substantially the recital of validity clause provided for in Section 52.00 of the Local Finance Law and shall otherwise be in such form and contain such recitals, in addition to those required by Section 52.00 of the Local Finance Law, as the Director of Finance - Chief Financial Officer shall determine.

Section 6. The validity of such bonds and bond anticipation notes, as authorized by this resolution, may be contested only if:

- such obligations are authorized for an object or purpose for which said County is not authorized to expend money, or
- 2) the provisions of law which should be complied with at the date of publication of this resolution are not substantially complied with, and
 - an action, suit or proceeding contesting such validity is commenced within twenty (20) days after the date of such publication, or
- 3) such obligations are authorized in violation of the provisions of the Constitution.

Section 7. This resolution shall constitute a statement of official intent for purposes of Section 1.150-2 of the Treasury Regulations. Other than as specified in this resolution, no monies are, or are reasonably expected to be, reserved, allocated on a long-term basis, or otherwise set aside with respect to the permanent funding of the objects or purposes described herein.

County Charter and the Clerk of the Legislature	ake effect in accordance with Section C2-7 of the Monroe is hereby authorized and directed to publish this resolution or a notice attached in substantially the form and in the manner e Law.
Public Safety Committee; August 22, 2023 - CV: Environment and Public Works Committee; Aug Ways and Means Committee; August 22, 2023 - File No. 23-0268.br	gust 21, 2023 - CV: 7-0
ADOPTION: Date: September 12, 2023	Vote:
ACTION BY TI	HE COUNTY EXECUTIVE
APPROVED:	VETOED:
SIGNATURE:	DATE:
EFFECTIVE DATE OF RESOLUTION:	

By Legislators Smith and Delehanty

Intro. No
RESOLUTION NO OF 2023
AUTHORIZING VARIOUS BUDGET APPROPRIATIONS TRANSFERS RELATED TO 2023 OPERATING BUDGET
BE IT RESOLVED BY THE LEGISLATURE OF THE COUNTY OF MONROE, as follows:
Section 1. The Monroe County Legislator hereby authorizes various budget appropriations transfers related to the 2023 operating budget in accordance with the attachment hereto.
Section 2. This resolution shall take effect in accordance with Section C2-7 of the Monroe County Charter.
Ways and Means Committee; August 22, 2023 - CV: 9-2 File No. 23-0269
ADOPTION: Date: Vote:
ACTION BY THE COUNTY EXECUTIVE
APPROVED: VETOED:
SIGNATURE: DATE:
EFFECTIVE DATE OF RESOLUTION:

2023 3RD QUARTER REALLOCATION ADDENDUM

FD	DEP	DP NAME	FUND CENTER	FC NAME	CI		TO	FROM
1957	80	TRANSPORTATION	8002040000	ROAD MAINTENANCE	NA	\$	2,193,247	
1959	80	TRANSPORTATION	8002040000	ROAD MAINTENANCE	NA	\$	3,300,000	
1799	25	DISTRICT ATTORNEY	2501010000	CENTRAL ADMINISTRATION	NA	\$	262	
9001	12	FINANCE DEPARTMENT	1209020000	COUNTY GENERAL	Cash			\$ 5,493,509
	1							
1874	80	TRANSPORTATION	8002010000	ROAD MAINTENANCE	NA	\$	97,906	
1897	80	TRANSPORTATION	8002010000	ROAD MAINTENANCE	NA	\$	34,191	
9002	80	TRANSPORTATION	8001010000	DOT ADMIN/PLANNING	Cash	L		\$ 132,097
				CAPITAL FUND TOTAL		\$	5,625,606	\$ 5,625,606
9001	17	HUMAN RESOURCES	1701010000	HR -CIVIL SERVICE SUPPORT	504320	\$	235,285	
9001	17	HUMAN RESOURCES	1703010000	EMPLOYMENT SUPPORT SVCS	504320	\$	82,341	
9001	17	HUMAN RESOURCES	1703010000	EMPLOYMENT SUPPORT SVCS	504320	\$	180,000	
9001	58	PUBLIC HEALTH	5804010000	FORENSIC PATH/ADMIN	505040	\$	110,000	
9001	74	VETERANS SERVICE AGENCY	7401010000	VETERANS SVC	501000	\$	50,000	
9001	88	PARKS	8804010000	SENECA ZOO ADMIN	504800	\$	28,000	
9001	88	PARKS	8804010000	SENECA ZOO ADMIN	504205	\$	8,000	
9001	88	PARKS	8804010000	SENECA ZOO ADMIN	505055	\$	90,000	
9001	88	PARKS	8804010000	SENECA ZOO ADMIN	505070	\$	10,000	
9001	88	PARKS	8808010000	GOLF COURSE - ADMINISTRATION	504265	\$	10,000	
9001	88	PARKS	8808010000	GOLF COURSE - ADMINISTRATION	504376	\$	5,000	
9001	88	PARKS	8808010000	GOLF COURSE - ADMINISTRATION	505015	\$	30,000	
9001	88	PARKS	8808010000	GOLF COURSE - ADMINISTRATION	505120	\$	40,000	
9001	88	PARKS	8802010000	PARKS OP ADMIN	501000	\$	130,000	
9001	88	PARKS	8802010000	PARKS OP ADMIN	501005	\$	200,000	
9001	88	PARKS	8803010000	SUPPORT SVC ADMIN	501000	\$	55,000	
9001	88	PARKS	8803010000	SUPPORT SVC ADMIN	501005	\$	80,000	
9001	88	PARKS	6808010000	GOLF COURSE - ADMINISTRATION	501000	\$	130,000	
9001	88	PARKS	8808010000	GOLF COURSE - ADMINISTRATION	501005	\$	205,000	
9001	12	FINANCE DEPARTMENT	1209030000	TRF TO OTHER FUNDS	509035	\$	180,000	
9001	51	HUMAN SERVICES	5110010000	SAFETY NET ASSIST	504400	_		\$ 1,858,626
						L		
				GENERAL FUND TOTAL		\$	1,868,626	\$ 1,858,626
						1		
9002	80	TRANSPORTATION	8002040000	ROAD MAINTENANCE	503000	\$	180,000	
9002	80	TRANSPORTATION	8001010000	DOT-ADMIN/PLANNING	412000	\$	(180,000)	
						1		
<u> </u>				ROAD FUND TOTAL	·	\$	-	\$ -
	-				-	+		
				GRAND TOTAL		15	7,484,232	\$ 7,484,232

By Legislators Smith and Delehanty

Intro No.
RESOLUTION NO OF 2023
REMOVING 5 FLINT STREET AND 15 FLINT STREET FROM IN REM ACTION 147 (INDEX NO. E2023003207)
BE IT RESOLVED BY THE LEGISLATURE OF THE COUNTY OF MONROE, as follows:
Section 1. The Monroe County Legislator hereby approves the Director of Finance to remove 5 Flint Street, Rochester New York 14607 (Tax ID Number 121.77-1-10.001) and 15 Flint Street, Rochester, New York 14607 (Tax ID Number 121.77-1-11) from In Rem Action 147 (Index No. E2023003207) in accordance with §635-9 of the Monroe County Code because the parcels are known hazardous waste sites.
Section 2. This resolution shall take effect in accordance with Section C2-7 of the Monroe County Charter.
Ways and Means Committee; August 22, 2023 – CV: 11-0 File No. 23-0271
ADOPTION: Date: Vote:
ACTION BY THE COUNTY EXECUTIVE
APPROVED: VETOED:
SIGNATURE: DATE:
EFFECTIVE DATE OF RESOLUTION:

By Legislators Smith and Delehanty

Intro. No
RESOLUTION NO OF 2023
AUTHORIZING CONTRACT WITH NEXSTAR MEDIA INC. FOR ANNUAL DIGITAL ADVERTISING PACKAGE FOR RECRUITMENT AND COMMUNITY ENGAGEMENT
BE IT RESOLVED BY THE LEGISLATURE OF THE COUNTY OF MONROE, as follows:
Section 1. The County Executive, or his designee, is hereby authorized to execute a contract and any amendments thereto, with Nexstar Media Inc. doing business locally as WROC News Channel 8 (WROC), for an annual digital advertising package for recruitment and community engagement in an amount to exceed \$30,000 for the period of October 15, 2023 through October 14, 2024, with the option to renew for two (2) additional one-year terms in an amount not to exceed \$30,000 for each renewal term.
Section 2. Funding for this contract is included in the 2023 operating budget of the Sheriff's Office, general fund 9001, funds center 3800601000, Staff Services Administration, and will be requested in future years budgets.
Section 3. This resolution shall take effect in accordance with Section C2-7 of the Monroe County Charter.
Matter of Urgency File No. 23-0273
ADOPTION: Date: Vote:
ACTION BY THE COUNTY EXECUTIVE
APPROVED: VETOED:
CLONIATIDE DATE.

EFFECTIVE DATE OF RESOLUTION:



ATTACHMENTS:

Description

Referral

Resolution

File Name R23-0272.pdf ITEM_1.pdf Type Referral Letter Resolution



Office of the County Executive Monroe County Legislature

No. 230272

Not to be removed from the Office of the Legislature Of Monroe County

Committee Assignment

AGENDA/CHARTER -L

PHRITC SAFETY

August 15, 2023

To The Honorable Monroe County Legislature 407 County Office Building Rochester, New York 14614

Subject:

Enact a Local Law Amending Chapter 384, Entitled "Pawnbrokers, Secondhand

Dealers and Jewelry and Coin Exchange Dealers"

Honorable Legislators:

This matter is being referred to Your Honorable Body together with Sheriff Todd K. Baxter.

This proposed legislation addresses crucial aspects of regulating pawnbrokers, secondhand dealers, and jewelry and coin exchange dealers within Monroe County. The proposed changes to the existing Chapter 384 aim to enhance transparency, accountability, and compliance within these businesses, and to help track items that may have been obtained illegally.

The specific legislative actions required are:

- 1. Schedule and hold a public hearing on the proposed Local Law.
- 2. Enact a Local Law amending Chapter 384, entitled "Pawnbrokers, Secondhand Dealers and Jewelry and Coin Exchange Dealers."

This proposed Local Law will require no additional net County support in the current Monroe County budget.

This is a Type II Action pursuant to 6 NYCRR § 617.5(c)(26) ("routine continuing agency administration and management not including new programs or major reordering of priorities that may affect the environment") and (33) ("adoption of regulations, policies, procedures and local legislative decisions in connection with any action on this list") and is not subject to further review under the New York State Environmental Quality Review Act.

We recommend that this matter be referred to the appropriate committee(s) for favorable action by Your Honorable Body.

Sincerely,

Adam J. Bello

Monroe County Executive

Sabrina LaMar Monroe County Legislature

President

Steve Brew Monroe County Legislature

Majority Legislatul

Yversha Roman Monroe County Legislature Minority Leader Office of the County Executive Monroe County Legislature Page 2

Blake Keller Monroe County Legislator District 1

Frank X. Allkofer Monroe County Legislator District 4

7 soul % coarefor

Kirk Morris Monroe County Legislator District 7

Howard Maffucci Monroe County Legislator District 10

Susan Hughes-Smith Monroe County Legislator District 14

Maria Vecchio Monroe County Legislator District 17

Robert Colby Monroe County Legislator District 20

Linda Hasman Monroe County Legislator District 23 Jackie Snith

Jackie Smith
Monroe County Legislator
District 2

Richard B. Milne Monroe County Legislator District 5

Mark Johns Monroe County Legislator District 8

Sean M. Delehanty Monroe County Legislator District 11

George Hebert

Monroe County Legislator

District 15

John B. Baynes Monroe County Legislator District 18

Rachel Barnhart Monroe County Legislator District 21

Lachel Sawhart

Ricky Frazier
Monroe County Legislator
District 28

Cracy ADiflorio

Tracy DiFlorio Monroe County Legislator District 3

Sean McCabe Monroe County Legislator District 6

Paul Dondorfer Monroe County Legislator District 9

Michael Yudelson Monroe County Legislator District 13

Dave Long
Monroe County Legislator
District 16

Kathleen Taylor Monroe County Legislator District 19

Kathleen a. Taylor

Mercedes Vazquez Simmons Monroe County Legislator District 22

William Burgess Monroe County Legislator District 29

By Legislators		
	Intro No	
	LOCAL LAW NO	OF 2023

ENACTING A LOCAL LAW AMENDING CHAPTER 384, ENTITLED "PAWNBROKERS, SECONDHAND DEALERS AND JEWELRY AND COIN EXCHANGE DEALERS"

BE IT ENACTED BY THE LEGISLATURE OF THE COUNTY OF MONROE, as follows:

Section 1. The following provisions of Section 384-4 of the Monroe County Code are hereby amended as follows:

DEALERS

Pawnbrokers, secondhand dealers, and/or jewelry and coin exchange dealers licensed pursuant to this Chapter

JEWELRY AND COIN EXCHANGE DEALER

Persons or business establishments engaged in the business of sale, purchase, or exchange of precious metals and/or jewelry for other objects of precious metal, jewelry, United States currency, bank drafts, other negotiable instruments as defined in the Uniform Commercial Code or any other object or thing of value within Monroe County, including the sale, purchase, or exchange of such goods from Monroe County through Internet commerce sites.

NEW ITEMS

Any article or object that has not been previously purchased at retail and/or which has not been previously used and/or is in a new condition.

SECONDHAND DEALER

Any person or business establishment who deals in the purchase, sale, exchange or pledge as security for a sum of money of any secondhand article within Monroe County, including purchase, sale, exchange or pledge as security for a sum of money of any secondhand article from Monroe County through Internet commerce sites.

- **Section 2.** Section 384-5 of the Monroe County Code is hereby amended as follows:
 - A. It shall be unlawful for a pawnbroker, secondhand dealer or jewelry and coin exchange dealer to purchase any articles, jewelry or precious metals from any person whom such dealer knows to be or has reason to believe to be under the age of 18 years.
 - B. It shall be unlawful for any pawnbroker, secondhand dealer or jewelry and coin exchange dealer to sell, dispose of, destroy, alter or remove from such dealer's premises any articles, jewelry or precious metals until the expiration of 14 calendar days after the acquisition electronic reporting required pursuant to Section 384-9 by such dealer of any such articles, jewelry or precious metals.
 - C. When requested to do so by the appropriate local law enforcement agency in connection with a law enforcement investigation, it shall be unlawful for any pawnbroker, secondhand dealer or jewelry and coin exchange dealer to sell, dispose of, destroy, alter or remove from such dealer's premises any articles, jewelry or precious metals until the expiration of 30 calendar days from the date of the request. Upon the written request of the law enforcement agency, the property shall be held for up to two additional thirty-day periods.

- D. <u>Pawnbrokers, Ssecondhand dealers, and jewelry and coin exchange dealers</u> shall not employ any person who has been convicted within three years of any felony related to the operation of a business or who has had a secondhand dealer's license revoked or denied within the past <u>five years</u>.
- E. No <u>pawnbrokers</u>, secondhand dealers, or <u>jewelry and coin exchange dealers</u> shall permit his or her place of business to remain open for the transaction of business any time except between the hours of 8:00 a.m. and 11:00 p.m.
- F. Dealers shall only purchase, sell or offer for sale new items which have been purchased from authorized retailers or wholesalers. This provision shall not apply to the purchase or sale of new items purchased from individuals who sell less than three of an identical or same type of goods within one calendar year.
- **Section 3.** The following provisions of Section 384-6 of the Monroe County Code are hereby amended as follows:
 - D(2). Where the owner is not directly involved with the day-to-day operation of said business, the operator must also be included on the application. If a partnership, corporation or other business entity is involved, the application must designate an operator who is involved in the day-to-day operation of the business. In this situation, the secondhand dealer's license shall be issued to the operator; the names, addresses and phone numbers of the partners, officers or principals shall also be listed on the application. All addresses of persons involved shall be home addresses listing street and number.
 - E. Before the issuance of a dealer's license, the Sheriff or his or her representative shall have the right to enter upon such premises during normal business hours for the purpose of making inspections. After a dealer's license has been issued, further inspections of the premises, to ensure compliance with the laws, ordinances and rules and regulations relating to secondhand business, may be made in areas open to the public or other areas with consent any area of the licensed premises.
 - I. No dealer's license shall be issued for a period of one five years to any applicant that has been found guilty of operating a business without a secondhand dealer's license when required under state or local law.
 - K. The Monroe County Sheriff's office may deny, suspend, or revoke any license granted herein in the following situations:
 - (1) Where the <u>pawnbroker</u>, secondhand dealer, <u>or jewelry and coin exchange dealer</u> has made a false statement in connection with its application; or
 - (2) Where the <u>pawnbroker</u>, secondhand dealer, <u>or jewelry and coin exchange dealer</u> revokes the consent to examine such records and items or refuses to allow inspection of its premises; <u>or</u>
 - (3) Where the pawnbroker, secondhand dealer, or jewelry and coin exchange dealer has more than three violations in one inspection or two convictions of a violation in the calendar year; or
 - (4) Where the pawnbroker, secondhand dealer, or jewelry and coin exchange dealer has violated either federal, state, or local laws or rules and regulations; or
 - (5) Where the pawnbroker, secondhand dealer, or jewelry and coin exchange dealer has violated conditions placed on the dealer's license pursuant to Section 384-6(N); or
 - (6) Failure to pay civil penalties imposed pursuant to Section 384-11(C).

The Monroe County's Sheriff's Office may also deny a license if the applicant is in violation of applicable federal, state, or local laws or rules and regulations at the time of application.

- M. If an application for a license is denied, or an existing license is <u>suspended or revoked</u>, the applicant or holder of the <u>suspended or revoked</u> license <u>shallmay</u>, within 10 calendar days of notice of denial, <u>suspension</u>, or revocation, request reconsideration by the Monroe County Sheriff's office by providing that office with any additional, relevant information. The Monroe County Sheriff's office shall, within 10 calendar days of receipt of the reconsideration materials, issue a final notice of denial, <u>suspension</u>, or revocation setting forth the grounds upon which the license was either denied, <u>suspended</u>, or revoked. Such final notice shall be transmitted by certified or registered mail.
- N. The Monroe County's Sheriff's Office may reinstate a suspended license with conditions under which the dealer shall operate his or her business. Such reinstated license with conditions shall be be signed by the dealer and contain a provision which provides that any violation of the conditions license, as solely determined by the Sheriff, shall be grounds for revoking the license.
- **Section 4.** Section 384-7(A) of the Monroe County Code is hereby amended as follows:
 - A. Secondhand dDealers shall comply with all provisions of federal, state and local laws and ordinances relating to the conduct of businesses and occupation, use and maintenance of the premises and shall ensure that all of their employees and agents do also. Where the secondhand dealer is also a pawn dealer, the secondhand dealer shall comply with Article 5 of the New York State General Business Law entitled "Collateral Loan Brokers Law."
- Section 5. Section 384-9(A) of the Monroe County Code is hereby amended as follows:
 - A. Every pawnbroker, secondhand dealer and jewelry and coin exchange dealer shall furnish to the Monroe County Sheriff all information requested by such agency relative to all records required to be kept under this chapter no later than 48 hours after receipt of any item covered by this chapter (generally herein, a "reportable transaction"). If any items composed wholly or in part of articles, jewelry or precious metals shall be advertised in any newspaper printed in the County of Monroe as having been lost or stolen, and if any items matching such advertised description or any part thereof shall be in or come into possession of any pawnbroker, secondhand dealer or jewelry and coin exchange dealer upon receiving actual written or oral notice of the similarity of description of such articles, such pawnbroker, secondhand dealer or jewelry and coin exchange dealer shall immediately give information relating thereto to the appropriate local law enforcement agency. No disposition of such items shall be effected until authorization to do so is given to such dealer by the appropriate local law enforcement agency.
- **Section 6.** Section 384-9 of the Monroe County Code is hereby amended to include the following provision:
 - C. It shall further be the duty of every pawnbroker, secondhand dealer, or jewelry and coin exchange dealer to affix a tag to each article, jewelry or precious metal received or purchased by the dealer or otherwise in his or her possession. The tag will include the date and time of purchase of said article and will include a brief description of the article or a corresponding ticket number generated via the electronic reporting system required pursuant to this Section 384-9.

Section 7. Section 384-10 of the Monroe County Code is hereby amended as follows:

- A. A <u>pawnbroker</u>, secondhand dealer, or <u>jewelry and coin exchange dealer</u> shall release to the Monroe County Sheriff's office any item in the secondhand dealer's possession if:
- (1) The item is established to be stolen;
- (2) The owner of the item or the victim of the theft has positively identified the item and provided an affidavit of ownership and made a report of the theft to a law enforcement agency;
- (3) The stolen property report describes the item by one or more of the following: date, initials, an insurance record, a photograph, a sales receipt, a serial number, specific damage, a statement of facts that show the item is one of a kind or a unique engraving; and
- (4) The secondhand dealer is given a receipt for the item released.

Section 8. Section 384-11 of the Monroe County Code is hereby amended as follows:

In addition to the ability to suspend or revoke a permit pursuant to Section 384-6(K), Aany violation of the provisions of this chapter shall constitute an offense and shall be punished as follows:

- A. <u>Criminal Penalties.</u> Any person, partnership, corporation or any other legal entity, violating the provisions of this chapter or knowingly failing to take action to prevent the violation of this chapter shall be guilty of a misdemeanor, and upon conviction thereof, shall be punished by a fine not to exceed \$200 for the first offense, \$1,000 for the second offense, and \$3,000 for each subsequent offense. Each such violation shall constitute a separate and distinct offense.
- B. Any local law enforcement agency having jurisdiction shall have the authority, pursuant to New York State Criminal Procedure Law, to issue an appearance ticket subscribed by him/her directing a designated person to appear in a designated local criminal court at a designated future time in connection with the alleged violation of this chapter or any order made hereunder.
- C. <u>Civil Penalties.</u> Any person in violation of this Chapter shall be liable for a civil penalty of not more than \$100 for the first offense, \$400 for a second offense, and \$600 for a third offense. The Monroe County's Sheriff's Office is authorized to compromise any civil penalty. All civil penalties and all fines collected hereunder shall be retained by the County of Monroe.
- D. In addition to the above-provided penalties and punishment, the Monroe County Attorney also may maintain an action or proceeding in the name of the County in a court of competent jurisdiction to compel compliance with the provisions of this chapter or to restrain by injunction any offense against this chapter.
- E. No remedy or penalty specified in this section shall be the exclusive remedy or penalty available to address the violation of the chapter, and each remedy or penalty specified in this section shall be in addition to, and not in substitution for or limitation of, the other remedies or penalties allowed under other applicable law.
- <u>BF.</u> This chapter shall be enforced by any local law enforcement agency having jurisdiction.
- Section 9. If any clause, sentence, paragraph, section or article of this local law shall be adjudged by any court of competent jurisdiction to be invalid, such determination shall not affect, impair or invalidate the

remainder thereof, but shall be confined in its operation to the clause, sentence, paragraph, section or article thereof directly involved in the proceeding in which such adjudication shall have been rendered.

Section 10. This local law shall take effect upon filing with the Secretary of State pursuant to Section 27 of the New York Municipal Home Rule Law and the Monroe County Charter.

File No. 23LL		
ADOPTION: Date:		Vote:
	ACTION BY THE CO	DUNTY EXECUTIVE
APPROVED:	VETOED:	
SIGNATURE:	· · · · · · · · · · · · · · · · · · ·	DATE:
EFFECTIVE DATE OF LOCAL	L LAW:	
Added language is <u>underlined</u> Deleted language is stricken		

Bv	Legislators	McCabe	and	Donde	orfer
----	-------------	--------	-----	-------	-------

Intro No		
LOCAL LAW NO.	OF	2023

ENACTING A LOCAL LAW AMENDING CHAPTER 384, ENTITLED "PAWNBROKERS, SECONDHAND DEALERS AND JEWELRY AND COIN EXCHANGE DEALERS"

BE IT ENACTED BY THE LEGISLATURE OF THE COUNTY OF MONROE, as follows:

Section 1. The following provisions of Section 384-4 of the Monroe County Code are hereby amended as follows:

DEALERS

Pawnbrokers, secondhand dealers, and/or jewelry and coin exchange dealers licensed pursuant to this Chapter

JEWELRY AND COIN EXCHANGE DEALER

Persons or business establishments engaged in the business of sale, purchase, or exchange of precious metals and/or jewelry for other objects of precious metal, jewelry, United States currency, bank drafts, other negotiable instruments as defined in the Uniform Commercial Code or any other object or thing of value within Monroe County, including the sale, purchase, or exchange of such goods from Monroe County through Internet commerce sites.

NEW ITEMS

Any article or object that has not been previously purchased at retail and/or which has not been previously used and/or is in a new condition.

SECONDHAND DEALER

Any person or business establishment who deals in the purchase, sale, exchange or pledge as security for a sum of money of any secondhand article within Monroe County, including purchase, sale, exchange or pledge as security for a sum of money of any secondhand article from Monroe County through Internet commerce sites.

- Section 2. Section 384-5 of the Monroe County Code is hereby amended as follows:
 - A. It shall be unlawful for a pawnbroker, secondhand dealer or jewelry and coin exchange dealer to purchase any articles, jewelry or precious metals from any person whom such dealer knows to be or has reason to believe to be under the age of 18 years.
 - B. It shall be unlawful for any pawnbroker, secondhand dealer or jewelry and coin exchange dealer to sell, dispose of, destroy, alter or remove from such dealer's premises any articles, jewelry or precious metals until the expiration of 14 calendar days after the acquisition electronic reporting required pursuant to Section 384-9 by such dealer of any such articles, jewelry or precious metals.
 - C. When requested to do so by the appropriate local law enforcement agency in connection with a law enforcement investigation, it shall be unlawful for any pawnbroker, secondhand dealer or jewelry and coin exchange dealer to sell, dispose of, destroy, alter or remove from such dealer's premises any articles, jewelry or precious metals until the expiration of 30 calendar days from the date of the request. Upon the written request of the law enforcement agency, the property shall be held for up to two additional thirty-day periods.

- D. <u>Pawnbrokers, Ssecondhand dealers, and jewelry and coin exchange dealers</u> shall not employ any person who has been convicted within three years of any felony related to the operation of a business or who has had a secondhand-dealer's license revoked or denied within the past <u>five years</u>.
- E. No <u>pawnbrokers</u>, secondhand dealers, <u>or jewelry and coin exchange dealers</u> shall permit his or her place of business to remain open for the transaction of business any time except between the hours of 8:00 a.m. and 11:00 p.m.
- F. Dealers shall only purchase, sell or offer for sale new items which have been purchased from authorized retailers or wholesalers. This provision shall not apply to the purchase or sale of new items purchased from individuals who sell less than three of an identical or same type of goods within one calendar year.
- **Section 3.** The following provisions of Section 384-6 of the Monroe County Code are hereby amended as follows:
 - D(2). Where the owner is not directly involved with the day-to-day operation of said business, the operator must also be included on the application. If a partnership, corporation or other business entity is involved, the application must designate an operator who is involved in the day-to-day operation of the business. In this situation, the secondhand dealer's license shall be issued to the operator; the names, addresses and phone numbers of the partners, officers or principals shall also be listed on the application. All addresses of persons involved shall be home addresses listing street and number.
 - E. Before the issuance of a dealer's license, the Sheriff or his or her representative shall have the right to enter upon such premises during normal business hours for the purpose of making inspections. After a dealer's license has been issued, further inspections of the premises, to ensure compliance with the laws, ordinances and rules and regulations relating to secondhand business, may be made in areas open to the public or other areas with consent any area of the licensed premises.
 - I. No dealer's license shall be issued for a period of <u>one five</u> years to any applicant that has been found guilty of operating a business without a secondhand dealer's license <u>when required under state</u> or local law.
 - K. The Monroe County Sheriff's office may deny, suspend, or revoke any license granted herein in the following situations:
 - (1) Where the <u>pawnbroker</u>, secondhand dealer, <u>or jewelry and coin exchange dealer</u> has made a false statement in connection with its application; or
 - (2) Where the <u>pawnbroker</u>, secondhand dealer, <u>or jewelry and coin exchange dealer</u> revokes the consent to examine such records and items or refuses to allow inspection of its premises; <u>or</u>
 - (3) Where the pawnbroker, secondhand dealer, or jewelry and coin exchange dealer has more than three violations in one inspection or two convictions of a violation in the calendar year; or
 - (4) Where the pawnbroker, secondhand dealer, or jewelry and coin exchange dealer has violated either federal, state, or local laws or rules and regulations; or
 - (5) Where the pawnbroker, secondhand dealer, or jewelry and coin exchange dealer has violated conditions placed on the dealer's license pursuant to Section 384-6(N); or
 - (6) Failure to pay civil penalties imposed pursuant to Section 384-11(C).

The Monroe County's Sheriff's Office may also deny a license if the applicant is in violation of applicable federal, state, or local laws or rules and regulations at the time of application.

- M. If an application for a license is denied, or an existing license is <u>suspended or revoked</u>, the applicant or holder of the <u>suspended or revoked</u> license <u>shallmay</u>, within 10 calendar days of notice of denial, <u>suspension</u>, or revocation, request reconsideration by the Monroe County Sheriff's office by providing that office with any additional, relevant information. The Monroe County Sheriff's office shall, within 10 calendar days of receipt of the reconsideration materials, issue a final notice of denial, <u>suspension</u>, or revocation setting forth the grounds upon which the license was either denied, <u>suspended</u>, or revoked. Such final notice shall be transmitted by certified or registered mail.
- N. The Monroe County's Sheriff's Office may reinstate a suspended license with conditions under which the dealer shall operate his or her business. Such reinstated license with conditions shall be be signed by the dealer and contain a provision which provides that any violation of the conditions license, as solely determined by the Sheriff, shall be grounds for revoking the license.
- **Section 4.** Section 384-7(A) of the Monroe County Code is hereby amended as follows:
 - A. Secondhand dDealers shall comply with all provisions of federal, state and local laws and ordinances relating to the conduct of businesses and occupation, use and maintenance of the premises and shall ensure that all of their employees and agents do also. Where the secondhand dealer is also a pawn dealer, the secondhand dealer shall comply with Article 5 of the New York State General Business Law entitled "Collateral Loan Brokers Law."
- **Section 5.** Section 384-9(A) of the Monroe County Code is hereby amended as follows:
 - A. Every pawnbroker, secondhand dealer and jewelry and coin exchange dealer shall furnish to the Monroe County Sheriff all information requested by such agency relative to all records required to be kept under this chapter no later than 48 hours after receipt of any item covered by this chapter (generally herein, a "reportable transaction"). If any items composed wholly or in part of articles, jewelry or precious metals shall be advertised in any newspaper printed in the County of Monroe as having been lost or stolen, and if any items matching such advertised description or any part thereof shall be in or come into possession of any pawnbroker, secondhand dealer or jewelry and coin exchange dealer upon receiving actual written or oral notice of the similarity of description of such articles, such pawnbroker, secondhand dealer or jewelry and coin exchange dealer shall immediately give information relating thereto to the appropriate local law enforcement agency. No disposition of such items shall be effected until authorization to do so is given to such dealer by the appropriate local law enforcement agency.
- **Section 6.** Section 384-9 of the Monroe County Code is hereby amended to include the following provision:
 - C. It shall further be the duty of every pawnbroker, secondhand dealer, or jewelry and coin exchange dealer to affix a tag to each article, jewelry or precious metal received or purchased by the dealer or otherwise in his or her possession. The tag will include the date and time of purchase of said article and will include a brief description of the article or a corresponding ticket number generated via the electronic reporting system required pursuant to this Section 384-9.

- Section 7. Section 384-10 of the Monroe County Code is hereby amended as follows:
 - A. A <u>pawnbroker</u>, secondhand dealer, or <u>jewelry and coin exchange dealer</u> shall release to the Monroe County Sheriff's office any item in the secondhand dealer's possession if:
 - (1) The item is established to be stolen;
 - (2) The owner of the item or the victim of the theft has positively identified the item and provided an affidavit of ownership and made a report of the theft to a law enforcement agency;
 - (3) The stolen property report describes the item by one or more of the following: date, initials, an insurance record, a photograph, a sales receipt, a serial number, specific damage, a statement of facts that show the item is one of a kind or a unique engraving; and
 - (4) The secondhand dealer is given a receipt for the item released.
- **Section 8.** Section 384-11 of the Monroe County Code is hereby amended as follows:

In addition to the ability to suspend or revoke a permit pursuant to Section 384-6(K), Agny violation of the provisions of this chapter shall constitute an offense and shall be punished as follows:

- A. <u>Criminal Penalties.</u> Any person, partnership, corporation or any other legal entity, violating the provisions of this chapter or knowingly failing to take action to prevent the violation of this chapter shall be guilty of a misdemeanor, and upon conviction thereof, shall be punished by a fine not to exceed \$200 for the first offense, \$1,000 for the second offense, and \$3,000 for each subsequent offense. Each such violation shall constitute a separate and distinct offense.
- B. Any local law enforcement agency having jurisdiction shall have the authority, pursuant to New York State Criminal Procedure Law, to issue an appearance ticket subscribed by him/her directing a designated person to appear in a designated local criminal court at a designated future time in connection with the alleged violation of this chapter or any order made hereunder.
- C. <u>Civil Penalties. Any person in violation of this Chapter shall be liable for a civil penalty of not more than \$100 for the first offense, \$400 for a second offense, and \$600 for a third offense. The Monroe County's Sheriff's Office is authorized to compromise any civil penalty. All civil penalties and all fines collected hereunder shall be retained by the County of Monroe.</u>
- D. In addition to the above-provided penalties and punishment, the Monroe County Attorney also may maintain an action or proceeding in the name of the County in a court of competent jurisdiction to compel compliance with the provisions of this chapter or to restrain by injunction any offense against this chapter.
- E. No remedy or penalty specified in this section shall be the exclusive remedy or penalty available to address the violation of the chapter, and each remedy or penalty specified in this section shall be in addition to, and not in substitution for or limitation of, the other remedies or penalties allowed under other applicable law.
- BF. This chapter shall be enforced by any local law enforcement agency having jurisdiction.

Section 9. If any clause, sentence, paragraph, section or article of this local law shall be adjudged by any court of competent jurisdiction to be invalid, such determination shall not affect, impair or invalidate the remainder

thereof, but shall be confined in its operation to the clause, sentence, paragraph, section or article thereof directly involved in the proceeding in which such adjudication shall have been rendered.

Section 10. This local law shall take effect upon filing with the Secretary of State pursuant to Section 27 of the New York Municipal Home Rule Law and the Monroe County Charter.

Agenda/Charter Committee; August 21, 2023 - CV: 4-0

Monroe County Legislature - September 12, 2023

Deleted language is stricken



Description Resolution

D

File Name ITEM_2.pdf

Type Resolution By Legislators McCabe and Dondorfer

-) =-8
Intro. No
MOTION NO OF 2023
PROVIDING THAT LOCAL LAW (INTRO. NO OF 2023), AMENDING CHAPTER 384, ENTITLED "PAWNBROKERS, SECONDHAND DEALERS AND JEWELRY AND COIN EXCHANGE DEALERS", BE TABLED
BE IT MOVED, that Local Law (Intro. No of 2023) Amending Chapter 384, entitled
"Pawnbrokers, Secondhand Dealers and Jewelry and Coin Exchange Dealers" be tabled.
File No. 23-0272.LL
ADOPTION: Date: Vote:



Description

Resolution

File Name ITEM_3.pdf

Type Resolution By Legislators McCabe and Delehanty

Intro. No
RESOLUTION NO OF 2023
FIXING A PUBLIC HEARING ON LOCAL LAW (INTRO. NO OF 2023) AMENDING CHAPTER 384, ENTITLED "PAWNBROKERS, SECONDHAND DEALERS AND JEWELRY AND COIN EXCHANGE DEALERS"
BE IT RESOLVED BY THE LEGISLATURE OF THE COUNTY OF MONROE, as follows:
Section 1. That there will be a public hearing at 6:15 P.M. on the 10th day of October, 2023, in the Legislative Chambers in the County Office Building, Rochester, New York on Local Law (Intro. No of 2023) Amending Chapter 384, entitled "Pawnbrokers, Secondhand Dealers and Jewelry and Coin Exchange Dealers".
Section 2. The Clerk of the Legislature is directed to give notice of the time and place of this public hearing, and a description of the proposed local law, to the news media within the County, and shall conspicuously post a copy of said notice in the office of the Clerk at least five days before said hearing. In addition, the Clerk shall cause said notice to be published once in the official newspapers of general circulation within the County at least five days before said hearing.
Section 3. This local law shall take effect in accordance with the provisions of the Municipal Home Rule Law and the Monroe County Charter.
File No. 23-0272.LL
ADOPTION: Date: Vote:



Description

Resolution

File Name ITEM_4.pdf

Type Resolution By Legislators Smith and Delehanty

Intro. No	
MOTION NO.	OF 2023

PROVIDING THAT RESOLUTION (INTRO. NO. 318 OF 2023), ENTITLED "AUTHORIZING ACQUISITION OF PROPERTY LOCATED AT 650 BEAHAN ROAD IN TOWN OF CHILI AND AMENDING RESOLUTION 437 OF 1989 AMENDING LEASE AND OPERATING AGREEMENT WITH MONROE COUNTY AIRPORT AUTHORITY," BE LIFTED FROM THE TABLE

BE IT MOVED, that Resolution (Intro. No. 318 of 2023), entitled "AUTHORIZING ACQUISITION OF PROPERTY LOCATED AT 650 BEAHAN ROAD IN TOWN OF CHILI AND AMENDING RESOLUTION 437 OF 1989 AMENDING LEASE AND OPERATING AGREEMENT WITH MONROE COUNTY AIRPORT AUTHORITY," be lifted from the table.

File No. 23-0234		
ADOPTION: Date:	 Vote:	



Description

Referral

Resolution

File Name R23-0234.pdf ITEM_5.pdf Type Referral Letter Resolution



Office of the County Executive

Monroe County, New York

Adam J. Bello County Executive

OFFICIAL FILE COPY

Not to be removed from the Office of the Legislature Of Monroe County

Committee Assignment

WAYS & MEANS_

July 7, 2023

To The Honorable Monroe County Legislature 407 County Office Building Rochester, New York 14614

Subject:

Authorize the Acquisition of Property Located at 650 Beahan Road in the Town

of Chili and Amend Resolution 437 of 1989 to Amend the Lease and Operating

Agreement with the Monroe County Airport Authority

Honorable Legislators:

I recommend that Your Honorable Body authorize the acquisition of property at 650 Beahan Road. Town of Chili, from Justin Jerzak in an amount not to exceed \$212,000 and amend Resolution 437 of 1989 to amend the Lease and Operating Agreement with the Monroe County Airport Authority.

This parcel consisting of approximately 1.00 acre of land improved with a ranch style single family residence having tax account number 134.150-002-014 and located at 650 Beahan Road, Town of Chili, County of Monroe, State of New York, will be an addition to the Lease and Operating Agreement with the Monroe County Airport Authority. This sale price of the property is based upon the valuation of the subject property found in an independent appraisal performed by Stephen V. Ferrara, SRA of Midland Appraisal Associates, Inc. on March 24, 2023.

This amendment to the Lease and Operating Agreement was approved by the Monroe County Airport Authority on November 16, 2022 by Resolution 17 of 2022.

The specific legislative actions required are:

- Schedule and hold a public hearing on amending the Lease and Operating 1. Agreement with the Monroe County Airport Authority.
- Authorize the County Executive, or his designee, to acquire the property at 650 2. Beahan Road, from Justin Jerzak in an amount not to exceed \$212,000, and to execute all documents for the acquisitions of the property at 650 Beahan Road, by contract, along with amendments for direct and consequential costs, within total capital fund(s) appropriation.

3. Amend Resolution 437 of 1989 to amend the Lease and Operating Agreement with the Monroe County Airport Authority, to add the property commonly known as 650 Beahan Road, Town of Chili, County of Monroe, State of New York, at a rental price equal to the expense and annual debt service that Monroe County will incur to acquire the property.

The provisions of the New York State Environmental Quality Review Act shall be complied with prior to Your Honorable Body undertaking, funding, or approving the action requested in this referral.

Funding for this acquisition, consistent with authorized uses, is included in capital fund 1869 and any capital fund(s) created for the same intended purpose. No additional net County support is required in the current Monroe County budget.

The records in the office of the Monroe County Treasury have indicated that Justin Jerzak does not owe any delinquent Monroe County property taxes.

I recommend that this matter be referred to the appropriate committee(s) for favorable action by Your Honorable Body.

Adam J. Bello

Monroe County Executive

By Legislators Smith and Delehanty	
	Intro. No

PROVIDING THAT RESOLUTION (INTRO. NO. 318 OF 2023), ENTITLED "AUTHORIZING ACQUISITION OF PROPERTY LOCATED AT 650 BEAHAN ROAD IN TOWN OF CHILI AND AMENDING RESOLUTION 437 OF 1989 AMENDING LEASE AND OPERATING AGREEMENT WITH MONROE COUNTY AIRPORT AUTHORITY," BE ADOPTED

MOTION NO. _____ OF 2023

BE IT MOVED, that Resolution (Intro. No. 318 of 2023), entitled "AUTHORIZING ACQUISITION OF PROPERTY LOCATED AT 650 BEAHAN ROAD IN TOWN OF CHILI AND AMENDING RESOLUTION 437 OF 1989 AMENDING LEASE AND OPERATING AGREEMENT WITH MONROE COUNTY AIRPORT AUTHORITY" be adopted.

File No. 23-0234	
ADOPTION: Date:	Vote:

Intro. No. 318

RESOLUTION NO. __ OF 2023

AUTHORIZING ACQUISITION OF PROPERTY LOCATED AT 650 BEAHAN ROAD IN TOWN OF CHILI AND AMENDING RESOLUTION 437 OF 1989 AMENDING LEASE AND OPERATING AGREEMENT WITH MONROE COUNTY AIRPORT AUTHORITY

BE IT RESOLVED BY THE LEGISLATURE OF THE COUNTY OF MONROE, as follows:

- Section 1. The County Executive, or his designee, is hereby authorized to acquire the property at 650 Beahan Road from Justin Jerzak in an amount not to exceed \$212,000, and to execute all documents for the acquisitions of the property at 650 Beahan Road by contract, along with amendments for direct and consequential costs within the total capital fund(s) appropriation.

 Section 2. Resolution 437 of 1989 is hereby amended to authorize the County Executive, or his
- designee, to amend the Lease and Operating Agreement with the Monroe County Airport Authority, to add the property commonly known as 650 Beahan Road, Town of Chili, County of Monroe, State of New York, at a rental price equal to the expense and annual debt service that Monroe County will incur to acquire the property.
- Section 3. Funding for this acquisition consistent with authorized uses, is included in capital fund 1869 and any capital fund(s) created for the same intended purpose.
- Section 4. This resolution shall take effect in accordance with Section C2-7 of the Monroe County Charter.

EFFECTIVE DATE OF RESOLUTION:



Description

Referral

Resolution

File Name R23-0257.pdf ITEM_6.pdf Type Referral Letter Resolution



Office of the County Executive

Monroe County, New York

Adam J. Bello
County Executive

August 4, 2023

No. 230257

Not to be removed from the Office of the Legislature Of Monroe County

Committee Assignment HUMAN SERVICES -L

WAYS & MEANS

To The Honorable Monroe County Legislature 407 County Office Building Rochester, New York 14614

Subject:

Amend Resolution 215 of 2019, as Amended by Resolution 315 of 2022, to Accept Additional Funding from the New York State Department of Health for the Tuberculosis Prevention and Control Program

Honorable Legislators:

I recommend that Your Honorable Body amend Resolution 215 of 2019, as amended by Resolution 315 of 2022, to accept additional funding from the New York State Department of Health ("NYSDOH") in the amount of \$118,949 for the Tuberculosis Prevention and Control Program (formerly known as the Public Health Campaign – County Tuberculosis Program) for the period of April 1, 2019 through March 31, 2024.

By Resolution 215 of 2019, Your Honorable Body authorized the acceptance of a grant from the NYSDOH for the Tuberculosis Prevention and Control Program. The purpose of this grant is to provide enhanced tuberculosis prevention, control, and elimination services to Monroe County residents. Funds will be used to cover partial salaries and benefits for staff nurses who perform case management, screening, diagnosis, and treatment of infected and at-risk clients. Additionally, staff outreach workers will provide directly observed therapy and assist with screening and contact investigations. This additional funding will be used to support services to Ukrainian newcomers under the Uniting for Ukraine initiative and to enhance the overall services provided by the County's Tuberculosis Prevention and Control Program program. The additional funding will bring the grant total to \$1,151,680.

The specific legislative actions required are:

- 1. Amend Resolution 215 of 2019, as amended by Resolution 315 of 2022, to accept an additional \$118,949 from, and to authorize the County Executive, or his designee, to execute a contract and any amendments thereto with, the New York State Department of Health, for the Tuberculosis Prevention and Control Program, bringing the total program award to \$1,151,680 for the period of April 1, 2019 through March 31, 2024.
- 2. Amend the 2023 operating budget of the Department of Public Health by appropriating the sum of \$118,949 into general fund 9300, funds center 5802020000, Tuberculosis Control Programs.

Monroe County Legislature August 4, 2023 Page 2

This action is a Type II Action pursuant to 6 NYCRR § 617.5(c)(26) ("routine or continuing agency administration and management, not including new programs or major reordering of priorities that may affect the environment") and is not subject to further review under the State Environmental Quality Review Act.

This grant is 100% funded by the New York State Department of Health. No net County support is required in the current Monroe County budget.

I recommend that this matter be referred to the appropriate committee(s) for favorable action by Your Honorable Body.

Adam J. Bello

Monroe County Executive

AJB:db

By Legislators Keller and Smith
Intro. No
RESOLUTION NO OF 2023
AMENDING RESOLUTION 215 OF 2019, AS AMENDED BY RESOLUTION 315 OF 2022 ACCEPTING ADDITIONAL FUNDING FROM NEW YORK STATE DEPARTMENT OF HEALTH FOR TUBERCULOSIS PREVENTION AND CONTROL PROGRAM
BE IT RESOLVED BY THE LEGISLATURE OF THE COUNTY OF MONROE, as follows:
Section 1. Section 1 of Resolution 215 of 2019, as amended by Resolution 315 of 2022, is hereby amended to read as follows:
The County Executive, or his designee, is hereby authorized to accept a \$1,032,731 \$1,151,680 grant from, and to execute a contract and any amendments thereto with, the New York State Department of Health, for the Tuberculosis Prevention and Control Program, for the period of April 1, 2019 through March 31, 2024.
Section 2. The 2023 operating budget of the Department of Public Health is hereby amended by appropriating the sum of \$118,949 into general fund 9300, funds center 5802020000, Tuberculosis Contro Programs.
Section 3. This resolution shall take effect in accordance with Section C2-7 of the Monroe County Charter.
Human Services Committee; August 22, 2023 - CV: 9-0 Ways and Means Committee; August 22, 2023 - CV: 11-0 File No. 23-0257
ADOPTION: Date: Vote:
ACTION BY THE COUNTY EXECUTIVE
APPROVED: VETOED:
SIGNATURE: DATE:

Added language is <u>underlined</u> Deleted language is stricken

EFFECTIVE DATE OF RESOLUTION:



Description

Referral

Resolution

File Name R23-0258.pdf ITEM_7.pdf Type Referral Letter Resolution



Office of the County Executive

Monroe County, New York

Adam J. Bello
County Executive

August 4, 2023

OFFICIAL FILE COPY

No. 230255

Not to be reserved from the Office of the Legislature Of Monroe County

Committee Assignment

HUMAN SERVICES -L

WAYS & MEANS

To The Honorable Monroe County Legislature 407 County Office Building Rochester, New York 14614

Subject: Amend Resolution 266 of 2019, as Amended by Resolution 354 of 2022, to Accept Additional

Funding from Columbia University and Extend the Time Period for the HEALing Communities

Study Program

Honorable Legislators:

I recommend that Your Honorable Body amend Resolution 266 of 2019, as amended by Resolution 354 of 2022, to accept additional funding from Columbia University in the amount of \$285,700 for the HEALing Communities Study Program and extend the time period for one (1) year, through March 31, 2024.

By Resolution 266 of 2019, Your Honorable Body authorized the acceptance of a grant from Columbia University for the HEALing Communities Study Program. The purpose of this grant is to generate evidence about how tools for preventing and treating opioid addiction are most effective at the local level. This implementation research study will test the impact of an integrated set of evidence-based settings. The goal is to prevent and treat opioid misuse and opioid use disorder and reduce opioid related deaths by 40 percent. This additional funding will be used for salaries and benefits of existing staff and other program costs to lead and coordinate county-wide project activities and to implement evidence-based practices and communications activities. The additional funding will bring the grant total to \$1,461,064.

The specific legislative actions required are:

- 1. Amend Resolution 266 of 2019, as amended by Resolution 354 of 2022, to accept an additional \$285,700 from, and to authorize the County Executive, or his designee, to execute a contract and any amendments thereto with, Columbia University for the HEALing Communities Study Program, bringing the total program award to \$1,461,064, and extending the time period for one (1) year, through March 31, 2024.
- 2. Amend the 2023 operating budget of the Department of Public Health by appropriating the sum of \$285,700 into general fund 9300, funds center 5809010000, Epidemiology and Disease Control.

Monroe County Legislature August 4, 2023 Page 2

This action is a Type II Action pursuant to 6 NYCRR § 617.5(c)(26) ("routine or continuing agency administration and management, not including new programs or major reordering of priorities that may affect the environment") and is not subject to further review under the State Environmental Quality Review Act.

This grant is 100% funded by Columbia University. No net County support is required in the current Monroe County budget.

I recommend that this matter be referred to the appropriate committee(s) for favorable action by Your Honorable Body.

Adam J. Bello

Monroe County Executive

AJB:db

Intro. No	-1
RESOLUTION NO	OF 2023

AMENDING RESOLUTION 266 of 2019, AS AMENDED BY RESOLUTION 354 OF 2022, ACCEPTING ADDITIONAL FUNDING FROM COLUMBIA UNIVERSITY AND EXTENDING TIME PERIOD FOR HEALING COMMUNITIES STUDY PROGRAM

BE IT RESOLVED BY THE LEGISLATURE OF THE COUNTY OF MONROE, as follows:

Section 1. Section 1 of Resolution 266 of 2019, as amended by Resolution 354 of 2022, is hereby amended to read as follows:

The County Executive, or his designee, is hereby authorized to accept a \$1,175,364 \$1,461,064 grant from, and to execute a contract and any amendments thereto with, Columbia University for the HEALing Communities Study Program, for the period of July 1, 2019 through March 31, 2023 2024.

Section 2. The 2023 operating budget of the Department of Public Health is hereby amended by appropriating the sum of \$285,700 into general fund 9300, funds center 5809010000, Epidemiology and Disease Control.

Section 3. This resolution shall take effect in accordance with Section C2-7 of the Monroe County Charter.

Human Services Committee; August 22, 2023 - CV: 9-0 Ways and Means Committee; August 22, 2023 - CV: 11-0

File No. 23-0258

ADOPTION:	Date:	 Vote:	

ACTION BY THE COUNTY EXECUTIVE

APPROVED:	VETOED:	
SIGNATURE:		DATE:
EFFECTIVE DATE OF RESO	LUTION:	

Added language is <u>underlined</u> Deleted language is stricken



Description

Referral

Resolution

File Name R23-0259.pdf ITEM_8.pdf Type Referral Letter Resolution



Office of the County Executive

Monroe County, New York

Adam J. Bello County Executive

August 14, 2023

OFFICIAL FILE COPY
No. 220259
Not to be removed from the

Office of the Legislature Of Monroe County

Committee Assignment

HUMAN SERVICES

WAYS & MEANS

To The Honorable Monroe County Legislature 407 County Office Building Rochester, New York 14614

Subject: Acceptance of a Grant from Health Research, Inc. for the Strengthening Infrastructure, Workforce and Data Systems Program

Honorable Legislators:

I recommend that Your Honorable Body accept a five-year grant from Health Research, Inc. in an amount up to \$6,325,735 for the Strengthening Infrastructure, Workforce and Data Systems Program for the period of December 1, 2022 through November 30, 2027.

The purpose of this grant is to invest in the local public health workforce and foundational capabilities to address health inequities and disparities more effectively across populations and regions throughout their jurisdiction and better meet the ongoing and future health needs of New Yorkers. Funds will be used to strengthen the public health workforce through hiring of public health positions, supporting retention of current staff, making upgrades to the workplace to increase employee satisfaction, providing public health training, and providing public health support services to the Department of Public Health. An additional \$5,000,000 in restricted New York State Department of Health placeholder funding is included and could be made available during the grant period per the grantor's discretion. This will be the first year the County has received this grant.

The specific legislative actions required are:

- 1. Authorize the County Executive, or his designee, to accept a \$1,325,735 grant from, and to execute a contract and any amendments thereto with, Health Research, Inc. for the Strengthening Infrastructure, Workforce and Data Systems Program for the period of December 1, 2022 through November 30, 2027.
- 2. Amend the 2023 operating budget of the Department of Public Health by appropriating the sum of \$265,147 into general fund 9300, funds center 5801010000, Public Health Commissioner.
- 3. Authorize the County Executive, or his designee, to appropriate up to \$5,000,000 in additional restricted New York State Department of Health emergency placeholder funding upon approval by New York State.

Substitution

Monroe County Legislature August 14, 2023 Page 2

- 4. Authorize the County Executive to appropriate any subsequent years of the grant award in accordance with the grant terms, to reappropriate any unencumbered balances during the grant period according to the grantor requirements, to make any necessary funding modifications within the grant guidelines to meet contractual commitments, and to enter into any amendments to extend the time period of the grant contract.
- 5. Should funding of this program be modified or terminated for any reason, the County Executive is hereby authorized to terminate or modify the program and, where applicable, to terminate or abolish some or all positions funded under such program. Any termination or abolishment of positions shall be in accordance with New York State Civil Service Law and, when applicable, the terms of any labor agreement affecting such positions.

This action is a Type II Action pursuant to 6 NYCRR § 617.5(c)(26) ("routine or continuing agency administration and management, not including new programs or major reordering of priorities that may affect the environment") and is not subject to further review under the State Environmental Quality Review Act.

This grant is 100% funded by Health Research, Inc. No net County support is required in the current Monroe County budget.

I recommend that this matter be referred to the appropriate committee(s) for favorable action by Your Honorable Body.

Adam J. Bello

Monroe County Executive

AJB:db



Office of the County Executive

Monroe County, New York

Adam J. Bello
County Executive

August 4, 2023

WAYS & MFANS

To The Honorable Monroe County Legislature 407 County Office Building Rochester, New York 14614

Subject: Acceptance of a Grant from Health Research, Inc. for the Strengthening Public Health Workforce and Foundational Capabilities Program

Honorable Legislators:

I recommend that Your Honorable Body accept a five-year grant from Health Research, Inc. in the amount of \$1,325,735 for the Strengthening Public Health Workforce and Foundational Capabilities Program for the period of December 1, 2022 prough November 30, 2027.

The purpose of this grant is to invest in the local public health workforce and foundational capabilities to address health inequities and disparities more effectively across populations and regions throughout their jurisdiction and better meet the ongoing and future health needs of New Yorkers. Funds will be used to strengthen the public health workforce through hiring of public health positions, supporting retention of current staff, making upgrades to the workplace to increase employee satisfaction, providing public health training and providing public health support services to the Department of Public Health. This will be the first year the County has received this grant.

The specific legislative actions required are:

- 1. Authorize the County Executive, or his designee, to accept a \$1,325,735 grant from, and to execute a contract and any amendments thereto with, Health Research, Inc., for the Stringthening Public Health Workforce and Foundational Capabilities Program, for the priod of December 1, 2022 through November 30, 2027.
- 2. Amend the 2023 operating budget of the Department of Public Health by appropriating the sum of \$265,147 into general fund 9300, funds center 5801010000, Public Health Commissioner.
- Authorize the County Executive to appropriate any subsequent years of the grant award in accordance with the grant terms, to reappropriate any unencumbered balances during the grant period according to the grantor requirements, to make any necessary funding modifications within the grant guidelines to meet contractual commitments, and to enter into any amendments to extend the time period of the grant contract.

4. Should funding of this program be modified or terminated for any reason, the County Executive is hereby authorized to terminate or modify the program and, where applicable, to terminate or abolish some or all positions funded under such program. Any termination or abolishment of positions shall be in accordance with New York State Civil Service Law and, when applicable, the terms of any labor agreement affecting such positions.

This action is a Type II Action pursuant to 6 NYCRR § 617.5(c)(76) ("routine or continuing agency administration and management, not including new programs or major reordering of priorities that may affect the environment") and is not subject to further review under the State Environmental Quality Review Act.

This grant is 100% funded by Health Research, Inc. No let County support is required in the current Monroe County budget.

I recommend that this matter be referred to the appropriate committee(s) for favorable action by Your Honorable Body.

Adam J. Bello

Monroe County Executive

AJB:db

By Legislators Keller and Smith
Intro. No
RESOLUTION NO OF 2023
ACCEPTING GRANT FROM HEALTH RESEARCH, INC. FOR STRENGTHENING INFRASTRUCTURE, WORKFORCE AND DATA SYSTEMS PROGRAM
BE IT RESOLVED BY THE LEGISLATURE OF THE COUNTY OF MONROE, as follows:
Section 1. The County Executive, or his designee, is hereby authorized to accept a \$1,325,735 grant from, and to execute a contract and any amendments thereto with, Health Research, Inc. for the Strengthening Infrastructure, Workforce and Data Systems Program for the period of December 1, 2022 through November 30, 2027.
Section 2. The 2023 operating budget of Department of Public Health is hereby amended by appropriating the sum of \$265,147 into general fund 9300, funds center 5801010000, Public Health Commissioner.
Section 3. The County Executive, or his designee, is hereby authorized to appropriate up to \$5,000,000 in additional restricted New York State Department of Health emergency placeholder funding upon approval by New York State.
Section 4. The County Executive is hereby authorized to appropriate any subsequent years of the grant award in accordance with the grant terms, to reappropriate any unencumbered balances during the grant period according to the grantor requirements, and to make any necessary funding modifications within grant guidelines to meet contractual commitments, and to enter into any amendments to extend the time period of the grant contract.
Section 5. Should funding of this program be modified or terminated for any reason, the County Executive is hereby authorized to terminate or modify the program and, where applicable, to terminate or abolish some or all positions funded under such program. Any termination or abolishment of positions shall be in accordance with New York State Civil Service Law and, when applicable, the terms of any labor agreement affecting such positions.
Section 6. This resolution shall take effect in accordance with Section C2-7 of the Monroe County Charter.
Human Services Committee; August 22, 2023 - CV: 9-0 Ways and Means Committee; August 22, 2023 - CV: 11-0 File No. 23-0259
ADOPTION: Date: Vote:
ACTION BY THE COUNTY EXECUTIVE
APPROVED: VETOED:
SIGNATURE: DATE:
EFFECTIVE DATE OF RESOLUTION:



ATTACHMENTS:

Description

Referral

Resolution

File Name R23-0260.pdf ITEM_9.pdf Type Referral Letter Resolution



Office of the County Executive

Monroe County, New York

Adam J. Bello
County Executive

official file copy No. 230260

Not to be removed from the Office of the Legiclature Of Monroe County

Committee Assignment

HUMAN SERVICES

WAYS & MEANS

August 4, 2023

To The Honorable Monroe County Legislature 407 County Office Building Rochester, New York 14614

Subject:

Authorize a Contract with Tallavera, LLC to Provide Nursing Services for the Monroe

County Department of Public Health Early Intervention Program

Honorable Legislators:

I recommend that Your Honorable Body authorize a contract with Tallavera, LLC in an amount not to exceed \$107,670 to provide nursing services for the Monroe County Department of Public Health Early Intervention Program for the period of October 1, 2023 through September 30, 2024, with the option to renew for two (2) additional one-year terms in an amount not to exceed \$107,670 per year.

This vendor will provide licensed nurses to work in the Monroe County Department of Public Health Early Intervention program, overseeing the Developmental Monitoring program in addition to educating health care providers on program components.

A Request for Qualifications was issued for this contract with Tallavera, LLC selected as the most qualified to provide these services.

The specific legislative action required is to authorize the County Executive, or his designee, to execute a contract and any amendments thereto, with Tallavera, LLC, 19 Cambridge Street, Rochester New York 14607, to provide nursing services for the Monroe County Department of Public Health Early Intervention Program in an amount not to exceed \$107,670 for the period of October 1, 2023 through September 30, 2024, with the option to renew for two (2) additional one-year terms in an amount not to exceed \$107,670 per year.

This action is a Type II Action pursuant to 6 NYCRR § 617.5(c)(26) ("routine or continuing agency administration and management, not including new programs or major reordering of priorities that may affect the environment") and is not subject to further review under the State Environmental Quality Review Act.

Funding for this contract is included in the 2023 operating budget of the Department of Public Health, general fund 9300, funds center 5807010000, EI Administration. No additional net County support is required in the current Monroe County budget.

The records in the Office of the Monroe County Treasury have indicated that neither Tallavera, LLC, a subsidiary of Aboldco, Inc., nor any of its principal officers, owe any delinquent Monroe County property taxes. The principal officers of the firm are:

Michael Roberts, President and COO Brian E. Frierson, Executive Vice President Lindsay Kehm, Vice President of Service & Delivery Michael A. Rosselli, Vice President of Market Development

I recommend that this matter be referred to the appropriate committee(s) for favorable action by Your Honorable Body.

Adam J. Bello

Monroe County Executive

AJB:db

By Legislators Keller and Smith

Intro. No
RESOLUTION NO OF 2023
AUTHORIZING CONTRACT WITH TALLAVERA, LLC TO PROVIDE NURSING SERVICES FOR MONROE COUNTY DEPARTMENT OF PUBLIC HEALTH EARLY INTERVENTION PROGRAM
Sec
BE IT RESOLVED BY THE LEGISLATURE OF THE COUNTY OF MONROE, as follows:
Section 1. The County Executive, or his designee, is hereby authorized to execute a contract and any amendments thereto, with Tallavera, LLC, to provide nursing services for the Monroe County Department of Public Health Early Intervention Program in an amount not to exceed \$107,670 for the period of October 1, 2023 through September 30, 2024, with the option to renew for two (2) additional one-year terms in an amount not to exceed \$107,670 per year.
Section 2. Funding for this contract is included in the 2023 operating budget of the Department of Public Health, general fund 9300, funds center 5807010000, EI Administration.
Section 3. This resolution shall take effect in accordance with Section C2-7 of the Monroe County Charter.
Human Services Committee; August 22, 2023 - CV: 9-0 Ways and Means Committee; August 22, 2023 - CV: 11-0 File No. 23-0260
ADOPTION: Date: Vote:
ACTION BY THE COUNTY EXECUTIVE
APPROVED: VETOED:
SIGNATURE: DATE:
EFFECTIVE DATE OF RESOLUTION:



ATTACHMENTS:

Description

Referral

Resolution

File Name R23-0261.pdf

ITEM_10.pdf

Type

Referral Letter Resolution



Office of the County Executive

Monroe County, New York

Adam J. Bello
County Executive

August 4, 2023

OFFICIAL FILE COPY

No. 230261

Not to be removed from the Office of the Legislature Of Monroe County

Committee Assignment

-L

PURLIC SAFETY WAYS & MEANS

To The Honorable Monroe County Legislature 407 County Office Building Rochester, New York 14614

Subject:

Acceptance of a Grant from the New York State Division of Criminal Justice Services for Implementation of Components of an Action Plan to Address Racial and Ethnic Disparities in the Youth Justice System

Honorable Legislators:

I recommend that Your Honorable Body accept a grant from the New York State Division of Criminal Justice Services in the amount of \$50,000 for implementation of components of a plan to address racial and ethnic disparities in the youth justice system for the period of June 1, 2022 through May 31, 2024.

The New York State Division of Criminal Justice Services, Office of Youth Justice, the Center for Children's Law and Policy, and the New York State Youth Justice Institute have partnered to create a new training, technical assistance, and skill-building opportunity for youth justice professionals throughout the state known as the Policy Equity Academy. It is designed to support localities in their efforts to implement policies and reforms that target areas of significant racial and ethnic disparity in the youth justice system. The Policy Equity Academy consists of virtual skill-building and planning opportunities for local professionals that are designed to equip participants with the knowledge base and leadership skills to promote effective efforts to reduce racial and ethnic disparities in their local jurisdictions. The Academy assists with the development of a local level action plan, and provides technical assistance and funding up to \$50,000 to support implementation of action plans.

In order to achieve the objectives of the Policy Equity Academy, the Monroe County Office of Probation and Community Corrections has developed a plan that utilizes support services, juvenile justice education, and group facilitation services to at-risk, juvenile justice-involved, and probation-involved youth in Monroe County. The plan's objectives are to increase the number of youth of color who are offered, engage with, and successfully complete adjustment services, and decrease the number of youth of color referred to the presentment agency for petitions. This is the first time the County has received this grant.

The specific legislative actions required are:

1. Authorize the County Executive, or his designee, to accept a \$50,000 grant from, and to execute a contract and any amendments thereto with, the New York State Division of Criminal Justice Services for implementation of components of a plan to address racial and ethnic disparities in the youth justice system for the period of June 1, 2022 through May 31, 2024.

- 2. Amend the 2023 operating budget of the Department of Public Safety, Office of Probation and Community Corrections, by appropriating the sum of \$50,000 into general fund 9300, funds center 2403020100, Juvenile Services Family Division.
- 3. Authorize the County Executive to appropriate any subsequent years of the grant award in accordance with the grant terms, to reappropriate any unencumbered balances during the grant period according to the grantor requirements, and to make any necessary funding modifications within grant guidelines to meet contractual commitments.
- 4. Should funding of this program be modified or terminated for any reason, the County Executive is hereby authorized to terminate or modify the program and, where applicable, to terminate or abolish some or all positions funded under such program. Any termination or abolishment of positions shall be in accordance with New York State Civil Service Law and, when applicable, the terms of any labor agreement affecting such positions.

This action is a Type II Action pursuant to 6 NYCRR § 617.5(c)(26) ("routine or continuing agency administration and management, not included new programs or major reordering of priorities that may affect the environment") and is not subject to further review under the State Environmental Quality Review Act.

This grant is 100% funded by the New York State Division of Criminal Justice Services. No net County support is required in the current Monroe County budget.

I recommend that this matter be referred to the appropriate committee(s) for favorable action by Your Honorable Body.

Adam J. Bello

Monroe County Executive

By Legislators Dondorfer and Smith

2, ragiometri 2 ordinario di mario di m
Intro. No
RESOLUTION NO OF 2023
ACCEPTING GRANT FROM NEW YORK STATE DIVISION OF CRIMINAL JUSTICE SERVICES FOR IMPLEMENTATION OF COMPONENTS OF ACTION PLAN ADDRESSING RACIAL AND ETHNIC DISPARITIES IN YOUTH JUSTICE SYSTEM
BE IT RESOLVED BY THE LEGISLATURE OF THE COUNTY OF MONROE, as follows:
Section 1. The County Executive, or his designee, is hereby authorized to accept a \$50,000 grant from, and to execute a contract and any amendments thereto with, the New York State Division of Criminal Justice Services for implementation of components of a plan to address racial and ethnic disparities in the youth justice system for the period of June 1, 2022 through May 31, 2024.
Section 2. The 2023 operating budget of the Department of Public Safety, Office of Probation and Community Corrections, is hereby amended by appropriating the sum of \$50,000 into general fund 9300, funds center 2403020100, Juvenile Services Family Division.
Section 3. The County Executive is hereby authorized to appropriate any subsequent years of the grant award in accordance with the grant terms, to reappropriate any unencumbered balances during the grant period according to the grantor requirements, and to make any necessary funding modifications within grant guidelines to meet contractual commitments.
Section 4. Should funding of this program be modified or terminated for any reason, the County Executive is hereby authorized to terminate or modify the program and, where applicable, to terminate or abolish some or all positions funded under such program. Any termination or abolishment of positions shall be in accordance with New York State Civil Service Law and, when applicable, the terms of any labor agreement affecting such positions.
Section 5. This resolution shall take effect in accordance with Section C2-7 of the Monroe County Charter.
Public Safety Committee; August 22, 2023 - CV: 9-0 Ways and Means Committee; August 22, 2023 - CV: 11-0 File No. 23-0261
ADOPTION: Date: Vote:
ACTION BY THE COUNTY EXECUTIVE
APPROVED: VETOED:
SIGNATURE: DATE:
EFFECTIVE DATE OF RESOLUTION:



ATTACHMENTS:

Description

Referral

Resolution

File Name R23-0262.pdf

ITEM_11.pdf

Type

Referral Letter Resolution



Office of the County Executive

Monroe County, New York

Adam J. Bello
County Executive

OFFICIAL FILE COPY

No. 230262

Not to be resolved from the Office of the Legislature Of Monroe County

Committee Assignment

-L

WAYS & MEANS

August 4, 2023

To The Honorable Monroe County Legislature 407 County Office Building Rochester, New York 14614

Subject:

Acceptance of a Grant from the New York State Division of Homeland Security and

Emergency Services for the FY2020 Cyber Security Grant Program

Honorable Legislators:

I recommend that Your Honorable Body accept a grant from the New York State Division of Homeland Security and Emergency Services in the amount of \$50,000 for the FY2020 Cyber Security Grant Program for the period of October 1, 2022 through August 31, 2023.

This grant will allow the County to continue to be properly positioned to meet cybersecurity challenges. Cybersecurity training will also be provided to internal Information Services staff who have the responsibly to deploy, monitor, report, and maintain such cybersecurity tools. This is the fourth time the County has received this grant.

The specific legislative actions required are:

- 1. Authorize the County Executive, or his designee, to accept a \$50,000 grant from, and to execute a contract and any amendments thereto with, the New York State Division of Homeland Security and Emergency Services for the FY2020 Cyber Security Grant Program for the period of October 1, 2022 through August 31, 2023.
- 2. Amend the 2023 operating budget of the Department of Information Services by appropriating the sum of \$50,000 into internal services fund 9020, funds center 1903010000, Information Services Operations.
- 3. Authorize the County Executive to appropriate any subsequent years of the grant award in accordance with the grant terms, to reappropriate any unencumbered balances during the grant period according to the grantor requirements, and to make any necessary funding modifications within the grant guidelines to meet contractual commitments.

4. Should funding of this program be modified or terminated for any reason, the County Executive is hereby authorized to terminate or modify the program and, where applicable, to terminate or abolish some or all positions funded under such program. Any termination or abolishment of positions shall be in accordance with New York State Civil Service Law and, when applicable, the terms of any labor agreement affecting such positions.

This action is a Type II Action pursuant to 6 NYCRR § 617.5(c)(26) ("routine or continuing agency administration and management, not including new programs or major reordering of priorities that may affect the environment") and is not subject to further review under the State Environmental Quality Review Act.

This grant is 100% funded by the New York State Division of Homeland Security and Emergency Services. No net County support is required in the current Monroe County budget.

I recommend that this matter be referred to the appropriate committee(s) for favorable action by Your Honorable Body.

Adam J. Bello

Monroe County Executive

By Legislators Smith and Delenanty
Intro. No
RESOLUTION NO OF 2023
ACCEPTING GRANT FROM NEW YORK STATE DIVISION OF HOMELAND SECURITY AND EMERGENCY SERVICES FOR FY2020 CYBER SECURITY GRANT PROGRAM
BE IT RESOLVED BY THE LEGISLATURE OF THE COUNTY OF MONROE, as follows:
Section 1. The County Executive, or his designee, is hereby authorized to accept a \$50,000 grant from, and to execute a contract and any amendments thereto with, the New York State Division of Homeland Security and Emergency Services for the FY2020 Cyber Security Grant Program for the period of October 1, 2022 through August 31, 2023.
Section 2. The 2023 operating budget of the Department of Information Services is hereby amended by appropriating the sum of \$50,000 into internal services fund 9020, funds center 1903010000 Information Services Operations.
Section 3. The County Executive is hereby authorized to appropriate any subsequent years of the grant award in accordance with the grant terms, to reappropriate any unencumbered balances during the grant period according to the grantor requirements, and to make any necessary funding modifications within grant guidelines to meet contractual commitments.
Section 4. Should funding of this program be modified or terminated for any reason, the County Executive is hereby authorized to terminate or modify the program and, where applicable, to terminate or abolish some or all positions funded under such program. Any termination or abolishment of positions shall be in accordance with New York State Civil Service Law and, when applicable, the terms of any labor agreement affecting such positions.
Section 5. This resolution shall take effect in accordance with Section C2-7 of the Monroe County Charter.
Ways and Means Committee; August 22, 2023 - CV: 11-0 File No. 23-0262
ADOPTION: Date: Vote:
ACTION BY THE COUNTY EXECUTIVE
APPROVED: VETOED:
SIGNATURE: DATE:
EFFECTIVE DATE OF RESOLUTION:



ATTACHMENTS:

Description

Referral

Resolution

File Name R23-0263.pdf ITEM_12.pdf Type Referral Letter Resolution



Office of the County Executive

Monroe County, New York

Adam J. Bello
County Executive

OFFICIAL FILE COPY

No. 230263

Not to be removed from the Office of the Legislature Of Monroe County

Committee Assignment

ENV. & PUB. WORKS -L

To The Honorable Monroe County Legislature 407 County Office Building

Rochester, New York 14614

Subject:

Classification of Action and Determination of Significance Pursuant to the State Environmental Quality Review Act for Designation to Serve as Lead Agency, the Sale of County Owned Property

August 4, 2023

Located Along Crittenden Road in the Town of Brighton, State of New York

Honorable Legislators:

I recommend that Your Honorable Body determine whether the sale of County owned property located along Crittenden Road in the Town of Brighton may have a significant adverse impact on the environment pursuant to the State Environmental Quality Review Act ("SEQRA").

Parcel	Offeror	Offered Amount
Pembroke Avenue TA # 148.14-4-8 Town of Brighton	Rochester Gas and Electric Corp 3 City Center, 180 S. Clinton Ave Rochester, New York 14604	\$180,000
Pembroke Avenue TA # 148.14-4-9 Town of Brighton	Rochester Gas and Electric Corp 3 City Center, 180 S. Clinton Ave Rochester, New York 14604	
Pembroke Avenue TA # 148.14-4-10 Town of Brighton	Rochester Gas and Electric Corp 3 City Center, 180 S. Clinton Ave Rochester, New York 14604	
Pembroke Avenue TA # 148.14-4-11 Town of Brighton	Rochester Gas and Electric Corp 3 City Center, 180 S. Clinton Ave Rochester, New York 14604	
Pembroke Avenue TA # 148.14-4-12 Town of Brighton	Rochester Gas and Electric Corp 3 City Center, 180 S. Clinton Ave Rochester, New York 14604	
Pembroke Avenue TA # 148.14-4-13 Town of Brighton	Rochester Gas and Electric Corp 3 City Center, 180 S. Clinton Ave Rochester, New York 14604	
Pembroke Avenue TA # 148.14-4-14 Town of Brighton	Rochester Gas and Electric Corp 3 City Center, 180 S. Clinton Ave Rochester, New York 14604	

110 County Office Building • 39 West Main Street • Rochester, New York 14614 (585) 753-1000 • fax: (585) 753-1014 • www.monroecounty.gov • e-mail: countyexecutive@monroecounty.gov

Pembroke Avenue TA # 148.14-4-15 Town of Brighton	Rochester Gas and Electric Corp 3 City Center, 180 S. Clinton Ave Rochester, New York 14604
Compton Park TA # 148.14-4-25 Town of Brighton	Rochester Gas and Electric Corp 3 City Center, 180 S. Clinton Ave Rochester, New York 14604
Compton Park TA # 148.14-4-26 Town of Brighton	Rochester Gas and Electric Corp 3 City Center, 180 S. Clinton Ave Rochester, New York 14604
Compton Park TA # 148.14-4-27 Town of Brighton	Rochester Gas and Electric Corp 3 City Center, 180 S. Clinton Ave Rochester, New York 14604
Compton Park TA # 148.14-4-28 Town of Brighton	Rochester Gas and Electric Corp 3 City Center, 180 S. Clinton Ave Rochester, New York 14604
Compton Park TA # 148.14-4-29 Town of Brighton	Rochester Gas and Electric Corp 3 City Center, 180 S. Clinton Ave Rochester, New York 14604
Pembroke Avenue	Rochester Gas and Electric Corp
TA # 148.14-4-30	3 City Center, 180 S. Clinton Ave
Town of Brighton	Rochester, New York 14604
Pembroke Avenue	Rochester Gas and Electric Corp
TA # 148.14-4-31	3 City Center, 180 S. Clinton Ave
Town of Brighton	Rochester, New York 14604
Pembroke Avenue	Rochester Gas and Electric Corp
TA # 148.14-4-32	3 City Center, 180 S. Clinton Ave
Town of Brighton	Rochester, New York 14604
Pembroke Avenue	Rochester Gas and Electric Corp
TA # 148.14-4-33	3 City Center, 180 S. Clinton Ave
Town of Brighton	Rochester, New York 14604
Pembroke Avenue TA # 148.14-4-34 Town of Brighton	Rochester Gas and Electric Corp 3 City Center, 180 S. Clinton Ave Rochester, New York 14604
Pembroke Avenue	Rochester Gas and Electric Corp
TA # 148.14-4-35	3 City Center, 180 S. Clinton Ave
Town of Brighton	Rochester, New York 14604
Pembroke Avenue	Rochester Gas and Electric Corp
TA # 148.14-4-36	3 City Center, 180 S. Clinton Ave
Town of Brighton	Rochester, New York 14604
Pembroke Avenue	Rochester Gas and Electric Corp
TA # 148.14-4-37	3 City Center, 180 S. Clinton Ave
Town of Brighton	Rochester, New York 14604

> Compton Park TA # 148.14-4-38 Town of Brighton

Rochester Gas and Electric Corp 3 City Center, 180 S. Clinton Ave Rochester, New York 14604

Compton Park TA # 148.14-4-39 Town of Brighton Rochester Gas and Electric Corp 3 City Center, 180 S. Clinton Ave Rochester, New York 14604

Compton Park
TA # 148.14-4-40
Town of Brighton

Rochester Gas and Electric Corp 3 City Center, 180 S. Clinton Ave Rochester, New York 14604

Compton Park TA # 148.14-4-41 Town of Brighton Rochester Gas and Electric Corp 3 City Center, 180 S. Clinton Ave Rochester, New York 14604

Compton Park TA # 148.15-1-3 Town of Brighton Rochester Gas and Electric Corp 3 City Center, 180 S. Clinton Ave Rochester, New York 14604

Compton Park TA # 148.15-1-4 Town of Brighton Rochester Gas and Electric Corp 3 City Center, 180 S. Clinton Ave Rochester, New York 14604

Compton Park TA # 148.15-1-5 Town of Brighton Rochester Gas and Electric Corp 3 City Center, 180 S. Clinton Ave Rochester, New York 14604

Compton Park TA # 148.15-1-6 Town of Brighton Rochester Gas and Electric Corp 3 City Center, 180 S. Clinton Ave Rochester, New York 14604

Compton Park TA # 148.15-1-7 Town of Brighton Rochester Gas and Electric Corp 3 City Center, 180 S. Clinton Ave Rochester, New York 14604

Compton Park TA # 148.15-1-8 Town of Brighton

Rochester Gas and Electric Corp 3 City Center, 180 S. Clinton Ave Rochester, New York 14604

Compton Park TA # 148.15-1-10 Town of Brighton

Rochester Gas and Electric Corp 3 City Center, 180 S. Clinton Ave Rochester, New York 14604

Compton Park TA # 148.15-1-11 Town of Brighton Rochester Gas and Electric Corp 3 City Center, 180 S. Clinton Ave Rochester, New York 14604

Compton Park TA # 148.15-1-12 Town of Brighton Rochester Gas and Electric Corp 3 City Center, 180 S. Clinton Ave Rochester, New York 14604

Belaire Avenue TA # 148.15-1-13 Town of Brighton Rochester Gas and Electric Corp 3 City Center, 180 S. Clinton Ave Rochester, New York 14604

Belaire Avenue
TA # 148.15-1-14
Town of Brighton

Rochester Gas and Electric Corp
Rochester, New York 14604

Rochester Gas and Electric Corp
TA # 148.15-1-15
Town of Brighton

Rochester Gas and Electric Corp
Town of Brighton

Rochester, New York 14604

Rochester, New York 14604

Rochester Gas and Electric Corp
The # 140.15 1.16

TA # 148.15-1-16

Town of Brighton

3 City Center, 180 S. Clinton Ave
Rochester, New York 14604

Belaire Avenue Rochester Gas and Electric Corp
TA # 148.15-1-17 3 City Center, 180 S. Clinton Ave
Town of Brighton Rochester, New York 14604

Belaire Avenue Rochester Gas and Electric Corp
TA # 148.15-1-18 3 City Center, 180 S. Clinton Ave
Town of Brighton Rochester, New York 14604

Belaire Avenue Rochester Gas and Electric Corp
TA # 148.15-1-19 3 City Center, 180 S. Clinton Ave
Town of Brighton Rochester, New York 14604

Belaire Avenue Rochester Gas and Electric Corp
TA # 148.15-1-20 3 City Center, 180 S. Clinton Ave
Town of Brighton Rochester, New York 14604

Belaire Avenue Rochester Gas and Electric Corp
TA # 148.15-1-21 3 City Center, 180 S. Clinton Ave
Town of Brighton Rochester, New York 14604

Belaire Avenue Rochester Gas and Electric Corp
TA # 148.15-1-27 3 City Center, 180 S. Clinton Ave
Town of Brighton Rochester, New York 14604

Belaire Avenue Rochester Gas and Electric Corp
TA # 148.15-1-28 3 City Center, 180 S. Clinton Ave
Town of Brighton Rochester, New York 14604

Belaire Avenue Rochester Gas and Electric Corp
TA # 148.15-1-29 3 City Center, 180 S. Clinton Ave
Town of Brighton Rochester, New York 14604

Belaire Avenue Rochester Gas and Electric Corp
TA # 148.15-1-30 3 City Center, 180 S. Clinton Ave
Town of Brighton Rochester, New York 14604

Belaire Avenue Rochester Gas and Electric Corp
TA # 148.15-1-31 3 City Center, 180 S. Clinton Ave
Town of Brighton Rochester, New York 14604

Belaire Avenue Rochester Gas and Electric Corp
TA # 148.15-1-32 3 City Center, 180 S. Clinton Ave
Town of Brighton Rochester, New York 14604

Belaire Avenue	Rochester Gas and Electric Corp	
TA # 148.15-1-33	3 City Center, 180 S. Clinton Ave	
Town of Brighton	Rochester, New York 14604	
Belaire Avenue	Rochester Gas and Electric Corp	
TA # 148.15-1-34	3 City Center, 180 S. Clinton Ave	
Town of Brighton	Rochester, New York 14604	
Belaire Avenue	Rochester Gas and Electric Corp	
TA # 148.15-1-35	3 City Center, 180 S. Clinton Ave	
Town of Brighton	Rochester, New York 14604	
Belaire Avenue	Rochester Gas and Electric Corp	
TA # 148.15-1-36	3 City Center, 180 S. Clinton Ave	
Town of Brighton	Rochester, New York 14604	
Crittenden Road	Rochester Gas and Electric Corp	\$29,000
TA # 148.15-1-25	3 City Center, 180 S. Clinton Ave	
Town of Brighton	Rochester, New York 14604	
Crittenden Road	Rochester Gas and Electric Corp	\$29,000
TA # 148.15-1-26	3 City Center, 180 S. Clinton Ave	
Town of Brighton	Rochester, New York 14604	

The sale of County owned property located along Crittenden Road in the Town of Brighton has been preliminary classified as a Type 1 Action. The SEQRA regulations found at 6 NYCRR Part 617 requires that no agency shall carry out or approve an Action until it has complied with the requirements of SEQRA.

The specific legislative actions required are:

- 1. Determine that the sale of County owned tax foreclosure property located along Crittenden Road in the Town of Brighton is a Type 1 action.
- 2. Designate Monroe County as Lead Agency.
- 3. Make a determination of significance regarding the sale of County owned property along Crittenden Road located in the Town of Brighton pursuant to 6 NYCRR § 617.7.
- 4. Authorize the County Executive, or his designee, to take such actions to comply with the requirements of the State Environmental Quality Review Act, including without limitation, the execution of documents and the filing, distribution and publication of the documents required under the State Environmental Quality Review Act, and any other actions to implement the intent of this resolution'

This designation will have no impact on the revenues or expenditures of the current Monroe County budget.

I recommend that this matter be referred to the appropriate committee(s) for favorable action by Your Honorable Body.

Adam J. Bello

Monroe County Executive

Short Environmental Assessment Form Part 1 - Project Information

Instructions for Completing

Part 1 – Project Information. The applicant or project sponsor is responsible for the completion of Part 1. Responses become part of the application for approval or funding, are subject to public review, and may be subject to further verification. Complete Part 1 based on information currently available. If additional research or investigation would be needed to fully respond to any item, please answer as thoroughly as possible based on current information.

Complete all items in Part 1. You may also provide any additional information which you believe will be needed by or useful to the lead agency; attach additional pages as necessary to supplement any item.

Part 1 – Project and Sponsor Information				
Sale of 30 +/- acres to Rochester Gas & Electric				
Name of Action or Project:				
South of Crittendon Road				
Project Location (describe, and attach a location map):				
Brief Description of Proposed Action:				
RGE is seeking to purchase approximately 30 acres of land (55 separate tax map parcel numbers) from Monroe County (the Property). The Property is located adjacent to property owned by RGE and used for transmission purposes. The Property to be acquired may be used to potentially support substation and transmission upgrades in the future.				
Name of Applicant or Sponsor:	Telephone:			
Amy E. Grande E-Mail: amygrande@monroecounty.gov		nroecounty.gov		
Address:				
39 West Main Street				
City/PO:	State:	Zip Code: 14614		
Rochester	New York	1		
1. Does the proposed action only involve the legislative adoption of a plan, local law, ordinance, administrative rule, or regulation? If Yes, attach a narrative description of the intent of the proposed action and the environmental resources that may be affected in the municipality and proceed to Part 2. If no, continue to question 2. 2. Does the proposed action require a permit, approval or funding from any other government Agency? NO YES If Yes, list agency(s) name and permit or approval:				
3. a. Total acreage of the site of the proposed action? b. Total acreage to be physically disturbed? c. Total acreage (project site and any contiguous properties) owned or controlled by the applicant or project sponsor? 30.67 acres 0 acres				
4. Check all land uses that occur on, are adjoining or near the proposed action:				
	al 🔽 Residential (subur	rban)		
Forest Agriculture Aquatic Other(Spe	cify):			
Parkland	•			

B. Government Approvals

B. Government Approvals, Funding, or Sponsorship. ("Funding" includes grants, loans, tax relief, and any other forms of financial assistance.)			
Government Entity	If Yes: Identify Agency and Approval(s) Required	Application Date (Actual or projected)	
a. City Council, Town Board, ☐Yes ☑No or Village Board of Trustees			
b. City, Town or Village ☐Yes☑No Planning Board or Commission			<u></u>
c. City, Town or ☐Yes☑No Village Zoning Board of Appeals			
d. Other local agencies ☐Yes☑No			
e. County agencies ☑Yes□No	Referral to sell real property.		
f. Regional agencies Yes ZNo			
g. State agencies □Yes☑No		-	
h. Federal agencies ☐Yes☑No			
i. Coastal Resources. i. Is the project site within a Coastal Area, of	or the waterfront area of a Designated Inland W	aterway?	□Yes ☑ No
ii. Is the project site located in a community with an approved Local Waterfront Revitalization Program?iii. Is the project site within a Coastal Erosion Hazard Area?			☐ Yes☑No ☐ Yes☑No
C. Planning and Zoning			
C.1. Planning and zoning actions.			
Will administrative or legislative adoption, or amendment of a plan, local law, ordinance, rule or regulation be the only approval(s) which must be granted to enable the proposed action to proceed? If Yes, complete sections C, F and G. If No, proceed to question C.2 and complete all remaining sections and questions in Part 1			
C.2. Adopted land use plans.			
a. Do any municipally-adopted (city, town, vil where the proposed action would be located?		include the site	✓ Yes□No
If Yes, does the comprehensive plan include spewould be located?	ecific recommendations for the site where the p	roposed action	∠ Yes□No
b. Is the site of the proposed action within any l Brownfield Opportunity Area (BOA); design or other?) If Yes, identify the plan(s): NYS Heritage Area: West Erie Canal Corridor	local or regional special planning district (for exated State or Federal heritage area; watershed i	kample: Greenway; management plan;	Z Yes□No
		- 535-1	
c. Is the proposed action located wholly or part or an adopted municipal farmland protection If Yes, identify the plan(s):		pal open space plan,	□Yes ☑ No

	-
C.3. Zoning	<u></u>
a. Is the site of the proposed action located in a municipality with an adopted zoning law or ordinance. If Yes, what is the zoning classification(s) including any applicable overlay district? Residential Large Lot	☑ Yes ☐ No
b. Is the use permitted or allowed by a special or conditional use permit?	∠ Yes No
c. Is a zoning change requested as part of the proposed action? If Yes, i. What is the proposed new zoning for the site?	☐ Yes Z No
C.4. Existing community services.	
a. In what school district is the project site located? Rush-Henrietta School District	
b. What police or other public protection forces serve the project site? Brighton Police Department	
c. Which fire protection and emergency medical services serve the project site? West Brighton Fire Protection District	
d. What parks serve the project site? Lynch Woods Nature Park, Lehigh Valley Trail - Ext., Genesee Valley Park	
D. Project Details	
D.1. Proposed and Potential Development	
a. What is the general nature of the proposed action (e.g., residential, industrial, commercial, recreational; if mixed components)? Sale of real property	ed, include all
b. a. Total acreage of the site of the proposed action? b. Total acreage to be physically disturbed? c. Total acreage (project site and any contiguous properties) owned or controlled by the applicant or project sponsor? RGE owns 66.27 acres	
c. Is the proposed action an expansion of an existing project or use? i. If Yes, what is the approximate percentage of the proposed expansion and identify the units (e.g., acres, mile square feet)? % Units:	Yes No
d. Is the proposed action a subdivision, or does it include a subdivision?	☐Yes Z No
If Yes, i. Purpose or type of subdivision? (e.g., residential, industrial, commercial; if mixed, specify types)	
ii. Is a cluster/conservation layout proposed? iii. Number of lots proposed? iv. Minimum and maximum proposed lot sizes? Minimum Maximum	□Yes□No
e. Will the proposed action be constructed in multiple phases? i. If No, anticipated period of construction: ii. If Yes: • Total number of phases anticipated • Anticipated commencement date of phase 1 (including demolition) month year • Anticipated completion date of final phase month year • Generally describe connections or relationships among phases, including any contingencies where prog	☐ Yes ☑ No ress of one phase may
determine timing or duration of future phases:	

f Does the projec	ct include new resid	lential uses?			☐Yes ✓ No
	bers of units propo				
11 1 00, 5110 11 11411	One Family	Two Family	Three Family	Multiple Family (four or more)	
Initial Phase					
At completion					
of all phases					
a Does the propa	osed action include	new non-residenti	al construction (inch	iding expansions)?	☐Yes 🗷 No
If Yes,	5500 delion merade		w. vo.io	and orbanication,	
i. Total number	of structures				
		roposed structure:	height;	width; and length	
				square feet	
				Il result in the impoundment of any	☐Yes ZNo
n. Does the propo	sed action include	r supply recervois	ner activities that wh	agoon or other storage?	
If Yes,	s creation of a water	a suppry, reservoir	, pond, lake, waste i	agoon of other storage:	
	e impoundment:				97
ii If a water imp	oundment, the prin	cinal source of the	water:	Ground water Surface water stream	ns Other specify:
m. If a water imp	oundment, the prin	orpar boardo or mi			
iii. If other than v	water, identify the t	ype of impounded	contained liquids an	d their source.	
iv. Approximate	size of the propose	d impoundment.	Volume:	million gallons; surface area:	acres
v. Dimensions of	of the proposed dam	or impounding st	ructure:	height; length	
vi. Construction	method/materials	for the proposed d	am or impounding st	ructure (e.g., earth fill, rock, wood, con-	crete):
		-0.			
D.2. Project Op	erations				
		any excavation m	nining or dredging of	luring construction, operations, or both?	Yes / No
				s or foundations where all excavated	
materials will					
If Yes:	· · · · · · · · · · · · · · · · · · ·				
i. What is the p	urpose of the excav	ation or dredging?			
ii. How much ma	aterial (including ro	ck, earth, sedimen	ts, etc.) is proposed	to be removed from the site?	
 Volume 	(specify tons or cu	bic vards):			
	hat duration of time				
iii. Describe natu	ire and characteristi	cs of materials to	be excavated or dred	ged, and plans to use, manage or dispos	e of them.
-		-2-1			
in Will there be	onsite dewatering	or processing of a	xcavated materials?		☐Yes ☐No
If yes, descri	_	or processing or e			
11) 45, 45501					
v. What is the to	otal area to be dreds	ged or excavated?		acres	
	naximum area to be		e time?	acres	
			or dredging?	feet	
	avation require blas		0 0		∐Yes ☐No
	te reclamation goal	_			
1	-	•			
0.507555		3910	76-73		
b. Would the pro	posed action cause	or result in alterat	ion of, increase or de	ecrease in size of, or encroachment	☐Yes Z No
			each or adjacent area		
If Yes:	-				
i. Identify the v	wetland or waterboo	dy which would be	e affected (by name,	water index number, wetland map numb	oer or geographic
description):					-
			- 10		-

ii. Describe how the proposed action would affect that waterbody or wetland, e.g. excavation, fill, placement of structures, or alteration of channels, banks and shorelines. Indicate extent of activities, alterations and additions in square feet or acres:			
iii. Will the proposed action cause or result in disturbance to bottom sediments? If Yes, describe:	□Yes □No		
iv. Will the proposed action cause or result in the destruction or removal of aquatic vegetation? If Yes:	☐ Yes☐No		
acres of aquatic vegetation proposed to be removed:			
expected acreage of aquatic vegetation remaining after project completion:			
• purpose of proposed removal (e.g. beach clearing, invasive species control, boat access):			
proposed method of plant removal:	(83)		
if chemical/herbicide treatment will be used, specify product(s):			
v. Describe any proposed reclamation/mitigation following disturbance:			
c. Will the proposed action use, or create a new demand for water? If Yes:	☐ Yes Z No		
i. Total anticipated water usage/demand per day: gallons/day			
ii. Will the proposed action obtain water from an existing public water supply?If Yes:	☐Yes ☐No		
Name of district or service area:			
 Does the existing public water supply have capacity to serve the proposal? 	☐ Yes ☐ No		
Is the project site in the existing district?	☐ Yes ☐ No		
 Is expansion of the district needed? 	☐ Yes☐ No		
Do existing lines serve the project site?	☐ Yes☐ No		
iii. Will line extension within an existing district be necessary to supply the project? If Yes:	☐Yes ☐No		
Describe extensions or capacity expansions proposed to serve this project:			
Source(s) of supply for the district:			
iv. Is a new water supply district or service area proposed to be formed to serve the project site? If, Yes:	☐ Yes☐No		
Applicant/sponsor for new district:			
Date application submitted or anticipated:			
v. If a public water supply will not be used, describe plans to provide water supply for the project:			
vi. If water supply will be from wells (public or private), what is the maximum pumping capacity:	gallons/minute.		
d. Will the proposed action generate liquid wastes?	Yes No		
If Yes:			
 i. Total anticipated liquid waste generation per day: gallons/day ii. Nature of liquid wastes to be generated (e.g., sanitary wastewater, industrial; if combination, describe al 	1 components and		
approximate volumes or proportions of each):	r components and		
approximate votames of proportions of eacity.			
iii. Will the proposed action use any existing public wastewater treatment facilities? If Yes:	☐ Yes ☐No		
Name of wastewater treatment plant to be used:			
Name of district:	100		
Does the existing wastewater treatment plant have capacity to serve the project?	□Yes□No		
Is the project site in the existing district?	☐ Yes ☐No		
Is expansion of the district needed?	☐Yes ☐No		

Do existing sewer lines serve the project site?	□Yes□No
Will a line extension within an existing district be necessary to serve the project?	□Yes□No
If Yes:	
Describe extensions or capacity expansions proposed to serve this project:	
- Describe extensions of supurity expansions proposed to serve time project.	
iv. Will a new wastewater (sewage) treatment district be formed to serve the project site?	☐Yes ☐No
If Yes:	
Applicant/sponsor for new district:	
Date application submitted or anticipated:	
 What is the receiving water for the wastewater discharge? 	
v. If public facilities will not be used, describe plans to provide wastewater treatment for the project, including spe	cifying proposed
receiving water (name and classification if surface discharge or describe subsurface disposal plans):	
vi. Describe any plans or designs to capture, recycle or reuse liquid waste:	
	200 1178
e. Will the proposed action disturb more than one acre and create stormwater runoff, either from new point	☐Yes Z No
sources (i.e. ditches, pipes, swales, curbs, gutters or other concentrated flows of stormwater) or non-point	
source (i.e. sheet flow) during construction or post construction?	
If Yes:	
i. How much impervious surface will the project create in relation to total size of project parcel?	
Square feet or acres (impervious surface)	
Square feet or acres (parcel size)	
ii. Describe types of new point sources.	
iii. Where will the stormwater runoff be directed (i.e. on-site stormwater management facility/structures, adjacent	properties,
groundwater, on-site surface water or off-site surface waters)?	
If to surface waters, identify receiving water bodies or wetlands:	
If to surface waters, identify receiving water bodies or wetlands:	
Will stormwater runoff flow to adjacent properties?	□Yes□No
iv. Does the proposed plan minimize impervious surfaces, use pervious materials or collect and re-use stormwater's	P ☐ Yes ☐ No
f. Does the proposed action include, or will it use on-site, one or more sources of air emissions, including fuel	☐Yes ☑No
combustion, waste incineration, or other processes or operations?	
If Yes, identify:	
i. Mobile sources during project operations (e.g., heavy equipment, fleet or delivery vehicles)	
ii. Stationary sources during construction (e.g., power generation, structural heating, batch plant, crushers)	
iii. Stationary sources during operations (e.g., process emissions, large boilers, electric generation)	
g. Will any air emission sources named in D.2.f (above), require a NY State Air Registration, Air Facility Permit,	☐Yes ✓No
or Federal Clean Air Act Title IV or Title V Permit?	
If Yes:	□Vag□Na
i. Is the project site located in an Air quality non-attainment area? (Area routinely or periodically fails to meet	□Yes□No
ambient air quality standards for all or some parts of the year)	
ii. In addition to emissions as calculated in the application, the project will generate:	
•Tons/year (short tons) of Carbon Dioxide (CO ₂)	
•Tons/year (short tons) of Nitrous Oxide (N ₂ O)	
Tons/year (short tons) of Perfluorocarbons (PFCs)	
•Tons/year (short tons) of Sulfur Hexafluoride (SF ₆)	
Tons/year (short tons) of Carbon Dioxide equivalent of Hydroflourocarbons (HFCs)	
Tons/year (short tons) of Hazardous Air Pollutants (HAPs)	

h. Will the proposed action generate or emit methane (including, but not limited to, sewage treatment plants, landfills, composting facilities)? If Yes: i. Estimate methane generation in tons/year (metric):	∐Yes ∏ No
ii. Describe any methane capture, control or elimination measures included in project design (e.g., combustion to go electricity, flaring):	enerate heat or
 i. Will the proposed action result in the release of air pollutants from open-air operations or processes, such as quarry or landfill operations? If Yes: Describe operations and nature of emissions (e.g., diesel exhaust, rock particulates/dust): 	□Yes ✓ No
 j. Will the proposed action result in a substantial increase in traffic above present levels or generate substantial new demand for transportation facilities or services? If Yes: i. When is the peak traffic expected (Check all that apply):	☐Yes☑No
 iii. Parking spaces: Existing Proposed Net increase/decrease	☐Yes☐No access, describe: ☐Yes☐No ☐Yes☐No ☐Yes☐No ☐Yes☐No
 k. Will the proposed action (for commercial or industrial projects only) generate new or additional demand for energy? If Yes: i. Estimate annual electricity demand during operation of the proposed action: ii. Anticipated sources/suppliers of electricity for the project (e.g., on-site combustion, on-site renewable, via grid/other): iii. Will the proposed action require a new, or an upgrade, to an existing substation? 	☐Yes ☑No local utility, or ☐Yes ☐No
1. Hours of operation. Answer all items which apply. i. During Construction: ii. During Operations: • Monday - Friday: • Monday - Friday: • Saturday: • Saturday: • Sunday: • Sunday: • Holidays: • Holidays:	

 m. Will the proposed action produce noise that will exceed existing ambient noise levels during construction, operation, or both? If yes: i. Provide details including sources, time of day and duration: 	Yes \ No
ii. Will the proposed action remove existing natural barriers that could act as a noise barrier or screen? Describe:	□Yes□No
n. Will the proposed action have outdoor lighting?	☐ Yes ☑No
If yes: i. Describe source(s), location(s), height of fixture(s), direction/aim, and proximity to nearest occupied structures:	
ii. Will proposed action remove existing natural barriers that could act as a light barrier or screen? Describe:	□Yes□No
O. Does the proposed action have the potential to produce odors for more than one hour per day? If Yes, describe possible sources, potential frequency and duration of odor emissions, and proximity to nearest occupied structures:	☐ Yes ☑ No
p. Will the proposed action include any bulk storage of petroleum (combined capacity of over 1,100 gallons) or chemical products 185 gallons in above ground storage or any amount in underground storage? If Yes: i. Product(s) to be stored ii. Volume(s) per unit time (e.g., month, year) iii. Generally, describe the proposed storage facilities:	☐ Yes ☑ No
 q. Will the proposed action (commercial, industrial and recreational projects only) use pesticides (i.e., herbicides, insecticides) during construction or operation? If Yes: i. Describe proposed treatment(s): 	Yes No
	El Vas El Na
 ii. Will the proposed action use Integrated Pest Management Practices? r. Will the proposed action (commercial or industrial projects only) involve or require the management or disposal of solid waste (excluding hazardous materials)? If Yes: i. Describe any solid waste(s) to be generated during construction or operation of the facility: Construction:	Yes No Yes No
Operation:	
 iii. Proposed disposal methods/facilities for solid waste generated on-site: Construction: 	
• Operation:	

<u>-</u>						
s. Does the proposed action include construction or modification of a solid waste management facility? Yes No						
	If Yes:					
i. Type of management or handling of waste proposed for the site (e.g., recycling or transfer station, composting, landfill, or other disposal activities):						
ii. Anticipated rate of disposal/processing:						
Tons/month, if transfer or other non-co	ombustion/thermal treatme	nt, or				
Tons/hour, if combustion or thermal tr						
iii. If landfill, anticipated site life:						
t. Will the proposed action at the site involve the commerce	cial generation, treatment,	storage, or disposal of hazardo	ous 🗌 Yes 🗸 No			
waste?						
If Yes: i. Name(s) of all hazardous wastes or constituents to be	concreted handled or many	aged at facility:				
7. Name(s) of all nazardous wastes of constituents to be	generated, handled or man	aged at facility.				
ii. Generally describe processes or activities involving ha	azardous wastes or constitu	ents:				
0						
iii. Specify amount to be handled or generated to iv. Describe any proposals for on-site minimization, recy	ns/monur /cling or reuse of hazardou	s constituents:				
7. Describe any proposals for on-site minimization, recy	reining of rease of mazaraoa.	o constituento.				
v. Will any hazardous wastes be disposed at an existing	offsite hazardous waste fac	cility?	□Yes□No			
If Yes: provide name and location of facility:						
If No: describe proposed management of any hazardous w	uncted which will not be see	nt to a hazardous waste facility	u.			
ii No: describe proposed management of any nazardous v	vastes wither with flot he ser	it to a nazardous waste facility	y•			
10710						
E. Site and Setting of Proposed Action						
E.1. Land uses on and surrounding the project site						
	<u> </u>		<u> </u>			
a. Existing land uses. i. Check all uses that occur on, adjoining and near the	project site.					
☐ Urban ☐ Industrial ☑ Commercial ☑ Reside	ential (suburban) 🔲 Rui	ral (non-farm)				
☐ Forest ☐ Agriculture ☐ Aquatic ☐ Other	(specify): Recreational Park					
ii. If mix of uses, generally describe:						
b. Land uses and covertypes on the project site.						
Land use or	Current	Acreage After	Change			
Covertype	Acreage	Project Completion	(Acres +/-)			
Roads, buildings, and other paved or impervious						
	surfaces					
• Forested	15	15	0			
 Meadows, grasslands or brushlands (non-agricultural, including abandoned agricultural) 						
Agricultural						
(includes active orchards, field, greenhouse etc.)						
Surface water features						
(lakes, ponds, streams, rivers, etc.)						
Wetlands (freshwater or tidal)						
Non-vegetated (bare rock, earth or fill)						
• Other						
Describe:						

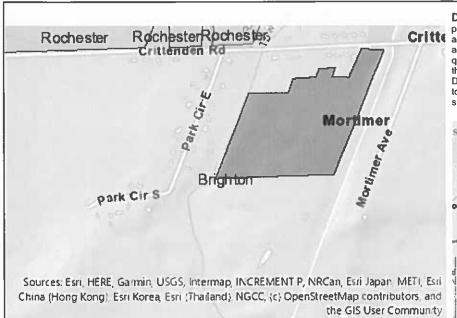
Are there any facilities serving children, the elderly, people with disabilities (e.g., schools, hospitals, licensed day care centers, or group homes) within 1500 feet of the project site?	. Is the project site presently used by members of the community for public recreation? i. If Yes: explain:	□Yes☑No
Does the project site contain an existing dam? Yes	Are there any facilities serving children, the elderly, people with disabilities (e.g., schools, hospitals, licensed day care centers, or group homes) within 1500 feet of the project site? Yes,	☐ Yes No
Yes: i. Dimensions of the dam and impoundment: Dam height: Dam length: Dam length: Dam length: Surface area: Su	i. Identity Facilities:	
Yes: i. Dimensions of the dam and impoundment: Dam height: Dam length: Dam		
i. Dimensions of the dam and impoundment: • Dam height: • Dam height: • Dam height: • Surface area: • Volume impounded: [Ballons OR acre-feet] ii. Dam's existing hazard classification: iii. Provide date and summarize results of last inspection: iii. Provide date and summarize results of last inspection: iii. Provide date and summarize results of last inspection: iii. Bas the project site ever been used as a municipal, commercial or industrial solid waste management facility? f ves: i. Has the project site adjoin property which is now, or was at one time, used as a solid waste management facility? f ves: i. Has the facility been formally closed? iii. Describe the location of the project site relative to the boundaries of the solid waste management facility: iiii. Describe any development constraints due to the prior solid waste activities: g. Have hazardous wastes been generated, treated and/or disposed of at the site, or does the project site adjoin property which is now or was at one time used to commercially treat, store and/or dispose of hazardous waste? f ves: i. Describe waste(s) handled and waste management activities, including approximate time when activities occurred: ii. Describe waste(s) handled and waste management activities, including approximate time when activities occurred: iii. Potential contamination history. Has there been a reported spill at the proposed project site, or have any remedial actions been conducted at or adjacent to the proposed site? f ves: i. Describe waste(s) handled and waste management activities, including approximate time when activities occurred: iii. Is site has been subject of RCRA corrective activities, describe control measures: iii. If site has been subject of RCRA corrective activities, describe control measures: iii. If site has been subject of RCRA corrective activities, describe control measures: iii. If site has been subject of RCRA corrective activities, describe control measures:	-	☐ Yes ✓ No
Dam height:		
Dam length: Surface area: Volume impounded: gallons OR acre-feet ii. Dam's existing hazard classification: iii. Provide date and summarize results of last inspection: Has the project site ever been used as a municipal, commercial or industrial solid waste management facility, or does the project site adjoin property which is now, or was at one time, used as a solid waste management facility? Yes: i. Has the facility been formally closed? If yes, cite sources/documentation: ii. Describe the location of the project site relative to the boundaries of the solid waste management facility: Iii. Describe any development constraints due to the prior solid waste activities: Have hazardous wastes been generated, treated and/or disposed of at the site, or does the project site adjoin property which is now or was at one time used to commercially treat, store and/or dispose of hazardous waste? Yes: i. Describe waste(s) handled and waste management activities, including approximate time when activities occurred: Potential contamination history. Has there been a reported spill at the proposed project site, or have any remedial actions been conducted at or adjacent to the proposed site? Yes: i. Is any portion of the site listed on the NYSDEC Spills Incidents database or Environmental Site Remediation database? Check all that apply: Yes — Spills Incidents database Provide DEC ID number(s): Histic has been subject of RCRA corrective activities, describe control measures: Iii. Is the project within 2000 feet of any site in the NYSDEC Environmental Site Remediation database? Spills Incidents database? Ves No fyes, provide DEC ID number(s):	The state of the s	
Surface area: gallons OR acre-feet Noume impounded: gallons OR acre-feet		
Volume impounded:		
ii. Dam's existing hazard classification: Provide date and summarize results of last inspection:		
Has the project site ever been used as a municipal, commercial or industrial solid waste management facility, or does the project site adjoin property which is now, or was at one time, used as a solid waste management facility? Yes: I Has the facility been formally closed? If yes, cite sources/documentation: II Describe the location of the project site relative to the boundaries of the solid waste management facility: II Describe any development constraints due to the prior solid waste activities: I Have hazardous wastes been generated, treated and/or disposed of at the site, or does the project site adjoin property which is now or was at one time used to commercially treat, store and/or dispose of hazardous waste? Yes: I Describe waste(s) handled and waste management activities, including approximate time when activities occurred: Potential contamination history. Has there been a reported spill at the proposed project site, or have any remedial actions been conducted at or adjacent to the proposed site? Yes: I Is any portion of the site listed on the NYSDEC Spills Incidents database or Environmental Site Remediation database? Check all that apply: Yes — Spills Incidents database Provide DEC ID number(s): His tite has been subject of RCRA corrective activities, describe control measures: It is site project within 2000 feet of any site in the NYSDEC Environmental Site Remediation database? Yes — No fyes, provide DEC ID number(s):		
Has the project site ever been used as a municipal, commercial or industrial solid waste management facility,		
or does the project site adjoin property which is now, or was at one time, used as a solid waste management facility? Yes: i. Has the facility been formally closed? • If yes, cite sources/documentation: ii. Describe the location of the project site relative to the boundaries of the solid waste management facility: iii. Describe any development constraints due to the prior solid waste activities: Have hazardous wastes been generated, treated and/or disposed of at the site, or does the project site adjoin property which is now or was at one time used to commercially treat, store and/or dispose of hazardous waste? Yes: i. Describe waste(s) handled and waste management activities, including approximate time when activities occurred: Potential contamination history. Has there been a reported spill at the proposed project site, or have any remedial actions been conducted at or adjacent to the proposed site? fyes: i. Is any portion of the site listed on the NYSDEC Spills Incidents database or Environmental Site Remediation database? Check all that apply: Yes — Spills Incidents database Provide DEC ID number(s): Yes — Environmental Site Remediation database Provide DEC ID number(s): His its has been subject of RCRA corrective activities, describe control measures: iii. Is the project within 2000 feet of any site in the NYSDEC Environmental Site Remediation database? Yes — In site Project within 2000 feet of any site in the NYSDEC Environmental Site Remediation database? Yes — Provide DEC ID number(s):	In 110 vide date and summarize results of last inspection.	
or does the project site adjoin property which is now, or was at one time, used as a solid waste management facility? Yes: i. Has the facility been formally closed? • If yes, cite sources/documentation: ii. Describe the location of the project site relative to the boundaries of the solid waste management facility: iii. Describe any development constraints due to the prior solid waste activities: Have hazardous wastes been generated, treated and/or disposed of at the site, or does the project site adjoin property which is now or was at one time used to commercially treat, store and/or dispose of hazardous waste? Yes: i. Describe waste(s) handled and waste management activities, including approximate time when activities occurred: Potential contamination history. Has there been a reported spill at the proposed project site, or have any remedial actions been conducted at or adjacent to the proposed site? Yes: i. Is any portion of the site listed on the NYSDEC Spills Incidents database or Environmental Site Remediation database? Check all that apply: Yes — Spills Incidents database Provide DEC ID number(s): Neither database If site has been subject of RCRA corrective activities, describe control measures: ii. Is the project within 2000 feet of any site in the NYSDEC Environmental Site Remediation database? Yes — Provide DEC ID number(s):		
i. Has the facility been formally closed? If yes, cite sources/documentation: ii. Describe the location of the project site relative to the boundaries of the solid waste management facility: iii. Describe any development constraints due to the prior solid waste activities: iii. Describe any development constraints due to the prior solid waste activities: iii. Describe any development constraints due to the prior solid waste activities: iii. Have hazardous wastes been generated, treated and/or disposed of at the site, or does the project site adjoin property which is now or was at one time used to commercially treat, store and/or dispose of hazardous waste? ives: i. Describe waste(s) handled and waste management activities, including approximate time when activities occurred: Potential contamination history. Has there been a reported spill at the proposed project site, or have any remedial actions been conducted at or adjacent to the proposed site? It is any portion of the site listed on the NYSDEC Spills Incidents database or Environmental Site	or does the project site adjoin property which is now, or was at one time, used as a solid waste management fact	
If yes, cite sources/documentation: Describe the location of the project site relative to the boundaries of the solid waste management facility: Describe any development constraints due to the prior solid waste activities: Have hazardous wastes been generated, treated and/or disposed of at the site, or does the project site adjoin property which is now or was at one time used to commercially treat, store and/or dispose of hazardous waste? Yes: Describe waste(s) handled and waste management activities, including approximate time when activities occurred: Potential contamination history. Has there been a reported spill at the proposed project site, or have any remedial actions been conducted at or adjacent to the proposed site? Yes: i. Is any portion of the site listed on the NYSDEC Spills Incidents database or Environmental Site	- · · ·	☐Yes☐ No
ii. Describe the location of the project site relative to the boundaries of the solid waste management facility: iii. Describe any development constraints due to the prior solid waste activities: iii. Describe any development constraints due to the prior solid waste activities: iii. Have hazardous wastes been generated, treated and/or disposed of at the site, or does the project site adjoin property which is now or was at one time used to commercially treat, store and/or dispose of hazardous waste? Yes: ii. Describe waste(s) handled and waste management activities, including approximate time when activities occurred: Potential contamination history. Has there been a reported spill at the proposed project site, or have any remedial actions been conducted at or adjacent to the proposed site? Yes: i. Is any portion of the site listed on the NYSDEC Spills Incidents database or Environmental Site Provide DEC ID number(s): Yes — Spills Incidents database Provide DEC ID number(s): Neither database If site has been subject of RCRA corrective activities, describe control measures: iii. Is the project within 2000 feet of any site in the NYSDEC Environmental Site Remediation database? Yes — No	·	
Have hazardous wastes been generated, treated and/or disposed of at the site, or does the project site adjoin property which is now or was at one time used to commercially treat, store and/or dispose of hazardous waste? It is now or was at one time used to commercially treat, store and/or dispose of hazardous waste? It is now or was at one time used to commercially treat, store and/or dispose of hazardous waste? It is now or was at one time used to commercially treat, store and/or dispose of hazardous waste? It is now or was at one time used to commercially treat, store and/or dispose of hazardous waste? It is now or was at one time used to commercially treat, store and/or dispose of hazardous waste? It is now or was at one time used to commercially treat, store and/or dispose of hazardous waste? It is now or was at one time used to commercially treat, store and/or dispose of hazardous waste? It is now or was at one time used to commercially treat, store and/or dispose of hazardous waste? It is now or was at one time used to commercially treat, store and/or dispose of hazardous waste? It is now or was at one time used to commercially treat, store and/or dispose of hazardous waste? It is now or was at one time used to commercially treat, store and/or dispose of hazardous waste? It is any portion of the site listed on the NYSDEC Spills Incidents database or Environmental Site provide DEC ID number(s): It is any portion of the site listed on the NYSDEC Environmental Site Remediation database? It is any portion of the site listed on the NYSDEC Environmental Site Remediation database? It is any portion of the site listed on the NYSDEC Environmental Site Remediation database? It is any portion of the site listed on the NYSDEC Environmental Site Remediation database? It is any portion of the site listed on the NYSDEC Environmental Site Remediation database? It is any portion of the site listed on the NYSDEC Environmental Site Remediation database? It is any portion of the site listed on the NYSDEC Envir		
Have hazardous wastes been generated, treated and/or disposed of at the site, or does the project site adjoin property which is now or was at one time used to commercially treat, store and/or dispose of hazardous waste? f Yes: i. Describe waste(s) handled and waste management activities, including approximate time when activities occurred: n. Potential contamination history. Has there been a reported spill at the proposed project site, or have any remedial actions been conducted at or adjacent to the proposed site? f Yes: i. Is any portion of the site listed on the NYSDEC Spills Incidents database or Environmental Site Remediation database? Check all that apply: Yes – Spills Incidents database Provide DEC ID number(s): Neither database i. If site has been subject of RCRA corrective activities, describe control measures: iii. Is the project within 2000 feet of any site in the NYSDEC Environmental Site Remediation database? Yes No	,,	
Have hazardous wastes been generated, treated and/or disposed of at the site, or does the project site adjoin property which is now or was at one time used to commercially treat, store and/or dispose of hazardous waste? fYes: i. Describe waste(s) handled and waste management activities, including approximate time when activities occurred: Potential contamination history. Has there been a reported spill at the proposed project site, or have any remedial actions been conducted at or adjacent to the proposed site? fYes: i. Is any portion of the site listed on the NYSDEC Spills Incidents database or Environmental Site Remediation database? Check all that apply: Yes – Spills Incidents database Provide DEC ID number(s): Neither database i. If site has been subject of RCRA corrective activities, describe control measures: iii. Is the project within 2000 feet of any site in the NYSDEC Environmental Site Remediation database? Yes No		
property which is now or was at one time used to commercially treat, store and/or dispose of hazardous waste? f Yes: i. Describe waste(s) handled and waste management activities, including approximate time when activities occurred: Potential contamination history. Has there been a reported spill at the proposed project site, or have any remedial actions been conducted at or adjacent to the proposed site? f Yes: i. Is any portion of the site listed on the NYSDEC Spills Incidents database or Environmental Site	iii. Describe any development constraints due to the prior solid waste activities:	
Potential contamination history. Has there been a reported spill at the proposed project site, or have any remedial actions been conducted at or adjacent to the proposed site? f Yes: i. Is any portion of the site listed on the NYSDEC Spills Incidents database or Environmental Site Remediation database? Check all that apply: Yes – Spills Incidents database Provide DEC ID number(s): Neither database ii. If site has been subject of RCRA corrective activities, describe control measures: iii. Is the project within 2000 feet of any site in the NYSDEC Environmental Site Remediation database? Yes No	property which is now or was at one time used to commercially treat, store and/or dispose of hazardous waste?	□Yes ☑ No
remedial actions been conducted at or adjacent to the proposed site? f Yes: i. Is any portion of the site listed on the NYSDEC Spills Incidents database or Environmental Site Remediation database? Check all that apply: Yes – Spills Incidents database Provide DEC ID number(s): Neither database If site has been subject of RCRA corrective activities, describe control measures: iii. Is the project within 2000 feet of any site in the NYSDEC Environmental Site Remediation database? Yes No Yes No	i. Describe waste(s) handled and waste management activities, including approximate time when activities occur	red:
remedial actions been conducted at or adjacent to the proposed site? f Yes: i. Is any portion of the site listed on the NYSDEC Spills Incidents database or Environmental Site Remediation database? Check all that apply: Yes - Spills Incidents database Provide DEC ID number(s): Neither database i. If site has been subject of RCRA corrective activities, describe control measures: iii. Is the project within 2000 feet of any site in the NYSDEC Environmental Site Remediation database? Yes No Yes No		
i. Is any portion of the site listed on the NYSDEC Spills Incidents database or Environmental Site Remediation database? Check all that apply: Yes – Spills Incidents database Provide DEC ID number(s): Provide DEC ID number(s): Neither database If site has been subject of RCRA corrective activities, describe control measures: iii. Is the project within 2000 feet of any site in the NYSDEC Environmental Site Remediation database? Yes No Yes No	remedial actions been conducted at or adjacent to the proposed site?	☐Yes ✓ No
☐ Yes - Environmental Site Remediation database Provide DEC ID number(s): ☐ Neither database If site has been subject of RCRA corrective activities, describe control measures: ii. Is the project within 2000 feet of any site in the NYSDEC Environmental Site Remediation database? ☐ Yes☐ No fyes, provide DEC ID number(s):	i. Is any portion of the site listed on the NYSDEC Spills Incidents database or Environmental Site	□Yes□No
Neither database If site has been subject of RCRA corrective activities, describe control measures: It is the project within 2000 feet of any site in the NYSDEC Environmental Site Remediation database? Yes No f yes, provide DEC ID number(s):	☐ Yes – Spills Incidents database Provide DEC ID number(s):	
ii. Is the project within 2000 feet of any site in the NYSDEC Environmental Site Remediation database? Yes No fyes, provide DEC ID number(s):		
f yes, provide DEC ID number(s):	If site has been subject of RCRA corrective activities, describe control measures:	
v. If yes to (i), (ii) or (iii) above, describe current status of site(s):	ii. Is the project within 2000 feet of any site in the NYSDEC Environmental Site Remediation database? fyes, provide DEC ID number(s):	□Yes□No
	iv. If yes to (i), (ii) or (iii) above, describe current status of site(s):	

v. Is the project site subject to an institutional control limiting property uses?	□Yes□No		
If yes, DEC site ID number:			
Describe the type of institutional control (e.g., deed restriction or easement):			
Describe any use limitations:			
Describe any engineering controls: Control Con	□Vas□Na		
Will the project affect the institutional or engineering controls in place?	☐ Yes ☐ No		
Explain:	-		
E.2. Natural Resources On or Near Project Site			
a. What is the average depth to bedrock on the project site? greater than 30 feet			
b. Are there bedrock outcroppings on the project site?	☐ Yes ✓ No		
If Yes, what proportion of the site is comprised of bedrock outcroppings?0%			
c. Predominant soil type(s) present on project site: Aluvial deposits sand w/Cl & Silt 80 %			
c. Predominant soil type(s) present on project site: Aluvial deposits sand w/Cl & Silt Clay with some sand 20 %			
Olay with sofile sailed 25 /0			
d. What is the average depth to the water table on the project site? Average: >10 feet	<u> </u>		
e. Drainage status of project site soils: Well Drained: % of site			
Moderately Well Drained: % of site			
Poorly Drained% of site			
f. Approximate proportion of proposed action site with slopes: 0-10%: % of site	.		
☐ 10-15%:% of site			
☐ 15% or greater:% of site			
g. Are there any unique geologic features on the project site?	☐ Yes No		
If Yes, describe:			
h. Surface water features.			
i. Does any portion of the project site contain wetlands or other waterbodies (including streams, rivers,	✓ Yes No		
ponds or lakes)?			
ii. Do any wetlands or other waterbodies adjoin the project site?	∠ Yes No		
If Yes to either <i>i</i> or <i>ii</i> , continue. If No, skip to E.2.i.			
iii. Are any of the wetlands or waterbodies within or adjoining the project site regulated by any federal,	✓ Yes □No		
state or local agency?			
iv. For each identified regulated wetland and waterbody on the project site, provide the following information: • Streams: Name Classification			
 Lakes or Ponds: Name Wetlands: Name Classification Approximate Size 			
Wetland No. (if regulated by DEC)			
v. Are any of the above water bodies listed in the most recent compilation of NYS water quality-impaired	Yes No		
waterbodies?			
If yes, name of impaired water body/bodies and basis for listing as impaired:			
i. Is the project site in a designated Floodway?	✓ Yes N o		
j. Is the project site in the 100-year Floodplain?	Z Yes □No		
k. Is the project site in the 500-year Floodplain?	✓ Yes No		
l. Is the project site located over, or immediately adjoining, a primary, principal or sole source aquifer?	☐Yes Z No		
If Yes: i. Name of aquifer:			
FI A THERAW WE STOLENGE WEST	The state of the s		

			t.	
	dentify the predominant wildlife species th		site: deer	
-	leer	skunk		
-		<u></u>		
n. D	oes the project site contain a designated sig	nificant natural community?		Yes No
If Y				
i_r]	Describe the habitat/community (compositi	on, function, and basis for de	esignation):	
11	Source(s) of description or evaluation:			
	Extent of community/habitat:			
32	• Currently:		acres	
	 Following completion of project as pro 	oposed:	acres	
	• Gain or loss (indicate + or -):	<u></u>	acres	
a D	pes project site contain any species of plan	t or onimal that is listed by th	ne federal government or NVS as	☐ Yes ✓ No
0. D	dangered or threatened, or does it contain	i or animai inai is iisieu oy ii any areas identified as hahita	t for an endangered or threatened spec	
	•	iny ureus recininee as naona	rior an endangered of uncertained spec	
If Y	es: Species and listing (endangered or threatened):			
450	Species and listing foliamileton of the autology			
	<u> </u>			
	oes the project site contain any species of	plant or animal that is listed	by NYS as rare, or as a species of	☐Yes ☑ No
S	pecial concern?			
If Y				
\tilde{L}	Species and listing:			
				
	the project site or adjoining area currently			□Yes ☑ No
lf y	s, give a brief description of how the prope	osed action may affect that us	se:	
10.7	*			
E.3.	Designated Public Resources On or Ne	ar Project Site		
	the project site, or any portion of it, locate		district certified pursuant to	☐Yes Z No
	griculture and Markets Law, Article 25-A		•	
	es, provide county plus district name/num			
b A	re agricultural lands consisting of highly p	roductive soils present?		☐Yes Z No
	If Yes: acreage(s) on project site?	roductive sons present.		
	Source(s) of soil rating(s):			
	Poes the project site contain all or part of, c	r is it substantially contiguo	us to a registered National	☐Yes Z No
	latural Landmark?	or is it substantially configuor	is to, a registered reational	1030110
If Y				
		Biological Community	☐ Geological Feature	
ii.	Provide brief description of landmark, inc	luding values behind designa	tion and approximate size/extent:	
				<u> </u>
d. Is	the project site located in or does it adjoin	a state listed Critical Enviro	onmental Area?	Z Yes No
If Y				
	CEA name: Not named	- W	-2.22	
	Basis for designation: Environmentally sensi			
iii.	Designating agency and date: Agency: Ro	chester, City of, Date: 3-14-86		

e. Does the project site contain, or is it substantially contiguous to, a bu which is listed on the National or State Register of Historic Places, or Office of Parks, Recreation and Historic Preservation to be eligible for If Yes:	r that has been determined by the Commissi-	
i. Nature of historic/archaeological resource: Archaeological Site	☐ Historic Building or District	
iii. Brief description of attributes on which listing is based:		
f. Is the project site, or any portion of it, located in or adjacent to an are archaeological sites on the NY State Historic Preservation Office (SF	ea designated as sensitive for IPO) archaeological site inventory?	Z Yes □No
g. Have additional archaeological or historic site(s) or resources been in If Yes: i. Describe possible resource(s): ii. Basis for identification:		Yes No
h. Is the project site within fives miles of any officially designated and scenic or aesthetic resource? If Yes: i. Identify resource:	publicly accessible federal, state, or local	☐Yes Ø No
ii. Nature of, or basis for, designation (e.g., established highway overletc.):	ook, state or local park, state historic trail or	scenic byway,
 i. Is the project site located within a designated river corridor under the Program 6 NYCRR 666? If Yes: 		☐ Yes ✓ No
i. Identify the name of the river and its designation:ii. Is the activity consistent with development restrictions contained in	6NYCRR Part 666?	☐ Yes ☐No
F. Additional Information Attach any additional information which may be needed to clarify you If you have identified any adverse impacts which could be associated measures which you propose to avoid or minimize them.		npacts plus any
G. Verification I certify that the information provided is true to the best of my knowled.	edge.	
Applicant/Sponsor Name Patrick T. Gooch	Date 2023.07.21	
Signature # 150	Title Senior Planner	

PRINT FORM



Disclaimer: The EAF Mapper is a screening tool intended to assist project sponsors and reviewing agencies in preparing an environmental assessment form (EAF). Not all questions asked in the EAF are answered by the EAF Mapper. Additional information on any EAF question can be obtained by consulting the EAF Workbooks. Although the EAF Mapper provides the most up-to-date digital data available to DEC, you may also need to contact local or other data sources in order to obtain data not provided by the Mapper. Digital data is not a substitute for agency determinations.



Sources: Esri, HERE, Garmin, USGS, Intermap, INCREMENT P RCan, Esri Japan, METI, Esri China (Hong Kong), Esri Kolea, Esri Thailand), NGCC. (c) OpenStreetMap contributors and the GIS User Contributor, Esri, HERE, Garmin, MCA, USGS, NPS

B.i.i [Coastal or Waterfront Area]	No
B.i.ii [Local Waterfront Revitalization Area]	No
C.2.b. [Special Planning District]	Yes - Digital mapping data are not available for all Special Planning Districts Refer to EAF Workbook.
C.2.b. [Special Planning District - Name]	NYS Heritage Areas:West Erie Canal Corridor
E.1.h [DEC Spills or Remediation Site - Potential Contamination History]	Digital mapping data are not available or are incomplete. Refer to EAF Workbook.
E.1.h.i [DEC Spills or Remediation Site - Listed]	Digital mapping data are not available or are incomplete. Refer to EAF Workbook.
E.1.h.i [DEC Spills or Remediation Site - Environmental Site Remediation Database]	Digital mapping data are not available or are incomplete. Refer to EAF Workbook.
E.1.h.iii [Within 2,000' of DEC Remediation Site]	No
E.2.g [Unique Geologic Features]	No
E.2.h.i [Surface Water Features]	Yes
E.2.h.ii [Surface Water Features]	Yes
E.2.h.iii [Surface Water Features]	Yes - Digital mapping information on local and federal wetlands and waterbodies is known to be incomplete. Refer to EAF Workbook.
E.2.h.iv [Surface Water Features - Wetlands Name]	Federal Waters
E.2.h.v [Impaired Water Bodies]	No
E.2.i. [Floodway]	Yes
E.2.j. [100 Year Floodplain]	Yes
E.2.k. [500 Year Floodplain]	Yes
E.2.I. [Aquifers]	No
E.2.n. [Natural Communities]	No

E.Z.O. [Endangered of Threatened Opedies]	INO
E.2.p. [Rare Plants or Animals]	No
E.3.a. [Agricultural District]	No
E.3.c. [National Natural Landmark]	No
E.3.d [Critical Environmental Area]	Yes
E.3.d [Critical Environmental Area - Name]	Not named
E.3.d.ii [Critical Environmental Area - Reason]	Environmentally sensitive
E.3.d.iii [Critical Environmental Area – Date and Agency]	Agency:Rochester, City of, Date:3-14-86
E.3.e. [National or State Register of Historic Places or State Eligible Sites]	Digital mapping data are not available or are incomplete. Refer to EAF Workbook.
E.3.f. [Archeological Sites]	Yes
E.3.i. [Designated River Corridor]	No

Full Environmental Assessment Form Part 2 - Identification of Potential Project Impacts

_	Agency Use Unity (It applicable
Project :	Crittenden Road Property Sale
Date:	07/11/2023

Part 2 is to be completed by the lead agency. Part 2 is designed to help the lead agency inventory all potential resources that could be affected by a proposed project or action. We recognize that the lead agency's reviewer(s) will not necessarily be environmental professionals. So, the questions are designed to walk a reviewer through the assessment process by providing a series of questions that can be answered using the information found in Part 1. To further assist the lead agency in completing Part 2, the form identifies the most relevant questions in Part 1 that will provide the information needed to answer the Part 2 question. When Part 2 is completed, the lead agency will have identified the relevant environmental areas that may be impacted by the proposed activity.

If the lead agency is a state agency and the action is in any Coastal Area, complete the Coastal Assessment Form before proceeding with this assessment.

Tips for completing Part 2:

- Review all of the information provided in Part 1.
- Review any application, maps, supporting materials and the Full EAF Workbook.
- Answer each of the 18 questions in Part 2.
- If you answer "Yes" to a numbered question, please complete all the questions that follow in that section.
- If you answer "No" to a numbered question, move on to the next numbered question.
- Check appropriate column to indicate the anticipated size of the impact.
- Proposed projects that would exceed a numeric threshold contained in a question should result in the reviewing agency checking the box "Moderate to large impact may occur."
- The reviewer is not expected to be an expert in environmental analysis.
- If you are not sure or undecided about the size of an impact, it may help to review the sub-questions for the general question and consult the workbook.
- When answering a question consider all components of the proposed activity, that is, the "whole action".
- Consider the possibility for long-term and cumulative impacts as well as direct impacts.
- Answer the question in a reasonable manner considering the scale and context of the project.

1. Impact on Land Proposed action may involve construction on, or physical alteration of, the land surface of the proposed site. (See Part 1. D.1) If "Yes", answer questions a - j. If "No", move on to Section 2.	✓NO		YES
	Relevant Part I Question(s)	No, or small impact may occur	Moderate to large impact may occur
a. The proposed action may involve construction on land where depth to water table is less than 3 feet.	E2d	0	0
b. The proposed action may involve construction on slopes of 15% or greater.	E2f		
c. The proposed action may involve construction on land where bedrock is exposed, or generally within 5 feet of existing ground surface.	E2a	0	
d. The proposed action may involve the excavation and removal of more than 1,000 tons of natural material.	D2a	0	
e. The proposed action may involve construction that continues for more than one year or in multiple phases.	D1e		
f. The proposed action may result in increased erosion, whether from physical disturbance or vegetation removal (including from treatment by herbicides).	D2e, D2q	0	
g. The proposed action is, or may be, located within a Coastal Erosion hazard area.	Bli		
h. Other impacts:		О	0

2. Impact on Geological Features The proposed action may result in the modification or destruction of, or inhibit access to, any unique or unusual land forms on the site (e.g., cliffs, dunes, minerals, fossils, caves). (See Part 1. E.2.g) If "Yes", answer questions a - c. If "No", move on to Section 3.	it ☑ NO ☐ YES		
If Tes, unswer questions a -c. If Two, move on to section c.	Relevant Part I Question(s)	No, or small impact may occur	Moderate to large impact may occur
a. Identify the specific land form(s) attached:	E2g	0	
b. The proposed action may affect or is adjacent to a geological feature listed as a registered National Natural Landmark. Specific feature:	E3c	0	0
c. Other impacts:			
3. Impacts on Surface Water The proposed action may affect one or more wetlands or other surface water bodies (e.g., streams, rivers, ponds or lakes). (See Part 1. D.2, E.2.h) If "Yes", answer questions a - l. If "No", move on to Section 4.			
	Relevant Part I Question(s)	No, or small impact may occur	Moderate to large impact may occur
a. The proposed action may create a new water body.	D2b, D1h		
b. The proposed action may result in an increase or decrease of over 10% or more than a 10 acre increase or decrease in the surface area of any body of water.	D2b		
c. The proposed action may involve dredging more than 100 cubic yards of material from a wetland or water body.	D2a	a	0
d. The proposed action may involve construction within or adjoining a freshwater or tidal wetland, or in the bed or banks of any other water body.	E2h		0
e. The proposed action may create turbidity in a waterbody, either from upland erosion, runoff or by disturbing bottom sediments.	D2a, D2h	п	0
f. The proposed action may include construction of one or more intake(s) for withdrawal of water from surface water.	D2c	0	
g. The proposed action may include construction of one or more outfall(s) for discharge of wastewater to surface water(s).	D2d	a	0
h. The proposed action may cause soil erosion, or otherwise create a source of stormwater discharge that may lead to siltation or other degradation of receiving water bodies.	D2e	0	
i. The proposed action may affect the water quality of any water bodies within or downstream of the site of the proposed action.	E2h		0
j. The proposed action may involve the application of pesticides or herbicides in or around any water body.	D2q, E2h		
k. The proposed action may require the construction of new, or expansion of existing, wastewater treatment facilities.	D1a, D2d		

1. Other impacts:			
4. Impact on groundwater The proposed action may result in new or additional use of ground water, or may have the potential to introduce contaminants to ground water or an aquife (See Part 1. D.2.a, D.2.c, D.2.d, D.2.p, D.2.q, D.2.t) If "Yes", answer questions a - h. If "No", move on to Section 5.	√NO		YES
	Relevant Part I Question(s)	No, or small impact may occur	Moderate to large impact may occur
a. The proposed action may require new water supply wells, or create additional demand on supplies from existing water supply wells.	D2c	0	
b. Water supply demand from the proposed action may exceed safe and sustainable withdrawal capacity rate of the local supply or aquifer. Cite Source:	D2c	0	а
c. The proposed action may allow or result in residential uses in areas without water and sewer services.	D1a, D2c		
d. The proposed action may include or require wastewater discharged to groundwater.	D2d, E21		0
e. The proposed action may result in the construction of water supply wells in locations where groundwater is, or is suspected to be, contaminated.	D2c, E1f, E1g, E1h	0	
f. The proposed action may require the bulk storage of petroleum or chemical products over ground water or an aquifer.	D2p, E2l		
g. The proposed action may involve the commercial application of pesticides within 100 feet of potable drinking water or irrigation sources.	E2h, D2q, E2l, D2c	а	
h. Other impacts:		O	
5. Impact on Flooding The proposed action may result in development on lands subject to flooding. (See Part 1. E.2) If "Yes", answer questions a - g. If "No", move on to Section 6.	✓NO		YES
	Relevant Part I Question(s)	No, or small impact may occur	Moderate to large impact may occur
a. The proposed action may result in development in a designated floodway.	E2i		
b. The proposed action may result in development within a 100 year floodplain.	E2j		0
c. The proposed action may result in development within a 500 year floodplain.	E2k	0	0
d. The proposed action may result in, or require, modification of existing drainage patterns.	D2b, D2e		
e. The proposed action may change flood water flows that contribute to flooding.	D2b, E2i, E2j, E2k	G.	0
f. If there is a dam located on the site of the proposed action, is the dam in need of repair, or upgrade?	Ele		

g. Other impacts:		0	D
6. Impacts on Air The proposed action may include a state regulated air emission source. (See Part 1. D.2.f., D.2.h, D.2.g) If "Yes", answer questions a - f. If "No", move on to Section 7.	✓NO		YES
	Relevant Part I Question(s)	No, or small impact may occur	Moderate to large impact may occur
 a. If the proposed action requires federal or state air emission permits, the action may also emit one or more greenhouse gases at or above the following levels: i. More than 1000 tons/year of carbon dioxide (CO₂) ii. More than 3.5 tons/year of nitrous oxide (N₂O) iii. More than 1000 tons/year of carbon equivalent of perfluorocarbons (PFCs) iv. More than .045 tons/year of sulfur hexafluoride (SF₆) v. More than 1000 tons/year of carbon dioxide equivalent of hydrochloroflourocarbons (HFCs) emissions vi. 43 tons/year or more of methane 	D2g D2g D2g D2g D2g D2g		
b. The proposed action may generate 10 tons/year or more of any one designated hazardous air pollutant, or 25 tons/year or more of any combination of such hazardous air pollutants.	D2g		o .
c. The proposed action may require a state air registration, or may produce an emissions rate of total contaminants that may exceed 5 lbs. per hour, or may include a heat source capable of producing more than 10 million BTU's per hour.	D2f, D2g		Ö
d. The proposed action may reach 50% of any of the thresholds in "a" through "c", above.	D2g		0
e. The proposed action may result in the combustion or thermal treatment of more than 1 ton of refuse per hour.	D2s	0	
f. Other impacts:			
7. Impact on Plants and Animals The proposed action may result in a loss of flora or fauna. (See Part 1. E.2. m If "Yes", answer questions a - j. If "No", move on to Section 8.	nq.)	□NO	✓ YES
	Relevant Part I Question(s)	No, or small impact may occur	Moderate to large impact may occur
a. The proposed action may cause reduction in population or loss of individuals of any threatened or endangered species, as listed by New York State or the Federal government, that use the site, or are found on, over, or near the site.	E20		
b. The proposed action may result in a reduction or degradation of any habitat used by any rare, threatened or endangered species, as listed by New York State or the federal government.	E2o	Ø	
c. The proposed action may cause reduction in population, or loss of individuals, of any species of special concern or conservation need, as listed by New York State or the Federal government, that use the site, or are found on, over, or near the site.	E2p	Ø	
d. The proposed action may result in a reduction or degradation of any habitat used by any species of special concern and conservation need, as listed by New York State or the Federal government.	E2p	Ø	

e. The proposed action may diminish the capacity of a registered National Natural Landmark to support the biological community it was established to protect.			
f. The proposed action may result in the removal of, or ground disturbance in, any portion of a designated significant natural community. Source:	E2n	☑	
g. The proposed action may substantially interfere with nesting/breeding, foraging, or over-wintering habitat for the predominant species that occupy or use the project site.	E2m	Ø	
h. The proposed action requires the conversion of more than 10 acres of forest, grassland or any other regionally or locally important habitat. Habitat type & information source:	E1b		
i. Proposed action (commercial, industrial or recreational projects, only) involves use of herbicides or pesticides.	D2q	Ø	
j. Other impacts:		Ø	
8. Impact on Agricultural Resources The proposed action may impact agricultural resources. (See Part 1. E.3.a. a If "Yes", answer questions a - h. If "No", move on to Section 9.	and b.)	✓NO	YES
1) 105 ; unbiter questions a n. 1) 110 ; more on to besiton >:			
if ites , answer questions a m. if ite , more on to seemen?	Relevant Part I Question(s)	No, or small impact may occur	Moderate to large impact may occur
a. The proposed action may impact soil classified within soil group 1 through 4 of the NYS Land Classification System.	Part I	small impact	to large impact may
a. The proposed action may impact soil classified within soil group 1 through 4 of the	Part I Question(s)	small impact may occur	to large impact may occur
a. The proposed action may impact soil classified within soil group 1 through 4 of the NYS Land Classification System. b. The proposed action may sever, cross or otherwise limit access to agricultural land	Part I Question(s)	small impact may occur	to large impact may occur
 a. The proposed action may impact soil classified within soil group 1 through 4 of the NYS Land Classification System. b. The proposed action may sever, cross or otherwise limit access to agricultural land (includes cropland, hayfields, pasture, vineyard, orchard, etc). c. The proposed action may result in the excavation or compaction of the soil profile of 	Part I Question(s) E2c, E3b E1a, Elb	small impact may occur	to large impact may occur
 a. The proposed action may impact soil classified within soil group 1 through 4 of the NYS Land Classification System. b. The proposed action may sever, cross or otherwise limit access to agricultural land (includes cropland, hayfields, pasture, vineyard, orchard, etc). c. The proposed action may result in the excavation or compaction of the soil profile of active agricultural land. d. The proposed action may irreversibly convert agricultural land to non-agricultural uses, either more than 2.5 acres if located in an Agricultural District, or more than 10 	Part I Question(s) E2c, E3b E1a, Elb	small impact may occur	to large impact may occur
 a. The proposed action may impact soil classified within soil group 1 through 4 of the NYS Land Classification System. b. The proposed action may sever, cross or otherwise limit access to agricultural land (includes cropland, hayfields, pasture, vineyard, orchard, etc). c. The proposed action may result in the excavation or compaction of the soil profile of active agricultural land. d. The proposed action may irreversibly convert agricultural land to non-agricultural uses, either more than 2.5 acres if located in an Agricultural District, or more than 10 acres if not within an Agricultural District. e. The proposed action may disrupt or prevent installation of an agricultural land 	Part I Question(s) E2c, E3b E1a, Elb E3b E1b, E3a	small impact may occur	to large impact may occur
 a. The proposed action may impact soil classified within soil group 1 through 4 of the NYS Land Classification System. b. The proposed action may sever, cross or otherwise limit access to agricultural land (includes cropland, hayfields, pasture, vineyard, orchard, etc). c. The proposed action may result in the excavation or compaction of the soil profile of active agricultural land. d. The proposed action may irreversibly convert agricultural land to non-agricultural uses, either more than 2.5 acres if located in an Agricultural District, or more than 10 acres if not within an Agricultural District. e. The proposed action may disrupt or prevent installation of an agricultural land management system. f. The proposed action may result, directly or indirectly, in increased development 	Part I Question(s) E2c, E3b E1a, Elb E3b E1b, E3a El a, E1b C2c, C3,	small impact may occur	to large impact may occur
 a. The proposed action may impact soil classified within soil group 1 through 4 of the NYS Land Classification System. b. The proposed action may sever, cross or otherwise limit access to agricultural land (includes cropland, hayfields, pasture, vineyard, orchard, etc). c. The proposed action may result in the excavation or compaction of the soil profile of active agricultural land. d. The proposed action may irreversibly convert agricultural land to non-agricultural uses, either more than 2.5 acres if located in an Agricultural District, or more than 10 acres if not within an Agricultural District. e. The proposed action may disrupt or prevent installation of an agricultural land management system. f. The proposed action may result, directly or indirectly, in increased development potential or pressure on farmland. g. The proposed project is not consistent with the adopted municipal Farmland 	Part I Question(s) E2c, E3b E1a, Elb E3b E1b, E3a El a, E1b C2c, C3, D2c, D2d	small impact may occur	to large impact may occur

9. Impact on Aesthetic Resources The land use of the proposed action are obviously different from, or are in sharp contrast to, current land use patterns between the proposed project and a scenic or aesthetic resource. (Part 1. E.1.a, E.1.b, E.3.h.) If "Yes", answer questions a - g. If "No", go to Section 10.	✓ NO) [YES
If Tes, answer questions u - g. If No, go to Section To.	Relevant Part I Question(s)	No, or small impact may occur	Moderate to large impact may occur
a. Proposed action may be visible from any officially designated federal, state, or local scenic or aesthetic resource.	E3h	_	0
b. The proposed action may result in the obstruction, elimination or significant screening of one or more officially designated scenic views.	E3h, C2b	О	0
c. The proposed action may be visible from publicly accessible vantage points: i. Seasonally (e.g., screened by summer foliage, but visible during other seasons) ii. Year round	E3h	0	0
d. The situation or activity in which viewers are engaged while viewing the proposed	E3h		
action is:	E2q,		
i. Routine travel by residents, including travel to and from work	-	0	
ii. Recreational or tourism based activities	Elc		0
e. The proposed action may cause a diminishment of the public enjoyment and appreciation of the designated aesthetic resource.	E3h	0	0
f. There are similar projects visible within the following distance of the proposed project: 0-1/2 mile ½ -3 mile 3-5 mile 5+ mile	D1a, E1a, D1f, D1g		₿
g. Other impacts:			
10. Impact on Historic and Archeological Resources The proposed action may occur in or adjacent to a historic or archaeological resource. (Part 1. E.3.e, f. and g.) If "Yes", answer questions a - e. If "No", go to Section 11.	√ N(YES
	Relevant	No, or	Moderate
	Part I Question(s)	small impact may occur	to large impact may occur
a. The proposed action may occur wholly or partially within, or substantially contiguous to, any buildings, archaeological site or district which is listed on the National or State Register of Historical Places, or that has been determined by the Commissioner of the NYS Office of Parks, Recreation and Historic Preservation to be eligible for listing on the State Register of Historic Places.	E3e	٥	
b. The proposed action may occur wholly or partially within, or substantially contiguous to, an area designated as sensitive for archaeological sites on the NY State Historic Preservation Office (SHPO) archaeological site inventory.	E3f	0	
c. The proposed action may occur wholly or partially within, or substantially contiguous to, an archaeological site not included on the NY SHPO inventory. Source:	E3g		а

If any of the above [a-d] are answered "Moderate to large impact may coccur", continue with the following questions to help support conclusions in Part 3: i. The proposed action may result in the destruction or alteration of all or part of the site or property. ii. The proposed action may result in the alteration of the property's setting or integrity. iii. The proposed action may result in the introduction of visual elements which are out of character with the site or property, or may alter its setting. II. Impact on Open Space and Recreation The proposed action may result in a loss of recreational opportunities or a reduction of an open space resource as designated in any adopted municipal open space plan. (See Part 1, C.2.c, E.1.c., E.2.q.) If "Yes", answer questions a - e. If "No", go to Section 12. Relevant Part 1 Question(s) If "Yes", answer questions a via the loss of a current or future recreational resource. The proposed action may result in the loss of a current or future recreational resource. The proposed action may result in the loss of a current or future recreational resource. The proposed action may result in loss of an area now used informally by the community as an open space resource. The proposed action may result in loss of an area now used informally by the community as an open space resource. The proposed action may result in loss of an area now used informally by the community as an open space resource. The proposed action may result in a reduction in the quantity of the resource or characteristic which was the basis for designation of the CEA. The proposed action may result in a reduction in the quantity of the resource or characteristic which was the basis for designation of the CEA. The proposed action may result in a reduction in the quantity of the resource or characteristic which was the basis for designation of the CEA.	d. Other impacts:		0	
of the site or property. ii. The proposed action may result in the alteration of the property's setting or integrity. iii. The proposed action may result in the introduction of visual elements which are out of character with the site or property, or may alter its setting. 11. Impact on Open Space and Recreation The proposed action may result in a loss of recreational opportunities or a reduction of an open space resource as designated in any adopted municipal open space plan. (See Part 1. C.2.c, E.1.c., E.2.q.) If "Pes", answer questions a - e. If "No", go to Section 12. Relevant Part I Question(s) Relevant Part I Question(s) Relevant Part I Question(s) Part I Question(s) Relevant Part I Question(s) Moderate to large impact may occur D2c, Elb E2h, E2p, E				
II. The proposed action may result in the introduction of visual elements which are out of character with the site or property, or may alter its setting. III. Impact on Open Space and Recreation The proposed action may result in a loss of recreational opportunities or a reduction of an open space plan. (See Part 1. C.2.c, E.1.c., E.2.q.) If "Yes", answer questions a - e. If "No", go to Section 12. Relevant Part 1 Question(s) Moderate to large impact may occur a. The proposed action may result in an impairment of natural functions, or "ecosystem services", provided by an undeveloped area, including but not limited to stormwater storage, nutrient cycling, wildlife habitat. b. The proposed action may result in the loss of a current or future recreational resource. c. The proposed action may result in loss of an area now used informally by the community as an open space resource. d. The proposed action may result in loss of an area now used informally by the community as an open space resource. e. Other impacts: 12. Impact on Critical Environmental Areas The proposed action may result in a reduction in the quantity of the resource or characteristic which was the basis for designation of the CEA. b. The proposed action may result in a reduction in the quantity of the resource or characteristic which was the basis for designation of the CEA. b. The proposed action may result in a reduction in the quantity of the resource or characteristic which was the basis for designation of the CEA.			О	0
iii. The proposed action may result in the introduction of visual elements which are out of character with the site or property, or may alter its setting. 11. Impact on Open Space and Recreation The proposed action may result in a loss of recreational opportunities or a reduction of an open space resource as designated in any adopted municipal open space plan. (See Part 1. C.2.c, E.1.c., E.2.q.) If "Yes", answer questions a - e. If "No", go to Section 12. Relevant Part 1 Question(s) Relevant Part 1 Question(s) By Moderate to large impact may occur a. The proposed action may result in an impairment of natural functions, or "ecosystem services", provided by an undeveloped area, including but not limited to stormwater storage, nutrient cycling, wildlife habitat. b. The proposed action may result in the loss of a current or future recreational resource. c. The proposed action may eliminate open space or recreational resource in an area with few such resources. d. The proposed action may result in loss of an area now used informally by the community as an open space resource. e. Other impacts: 12. Impact on Critical Environmental Areas The proposed action may be located within or adjacent to a critical environmental area (CEA). (See Part 1. E.3.d.) If "Yes", answer questions a - c. If "No", go to Section 13. Relevant Part 1 Question(s) Relevant Part 1 Question(s) Moderate for a reduction in the quantity of the resource or characteristic which was the basis for designation of the CEA. b. The proposed action may result in a reduction in the quantity of the resource or characteristic which was the basis for designation of the CEA.		E3g, E1a,		
The proposed action may result in a loss of recreational opportunities or a reduction of an open space resource as designated in any adopted municipal open space plan. (See Part I. C.2.c, E.1.c., E.2.q.) If "Yes", answer questions a - e. If "No", go to Section 12. Relevant Part I Question(s) a. The proposed action may result in an impairment of natural functions, or "ecosystem services", provided by an undeveloped area, including but not limited to stormwater storage, nutrient cycling, wildlife habitat. b. The proposed action may result in the loss of a current or future recreational resource. c. The proposed action may result in loss of an area now used informally by the community as an open space resource. d. The proposed action may result in loss of an area now used informally by the community as an open space resource. e. Other impacts: 12. Impact on Critical Environmental Areas The proposed action may be located within or adjacent to a critical environmental area (CEA). (See Part I. E.3.d) If "Yes", answer questions a - c. If "No", go to Section 13. Relevant Part I Question(s) No, or YES No YES The proposed action may result in a reduction in the quantity of the resource or characteristic which was the basis for designation of the CEA. b. The proposed action may result in a reduction in the quantity of the resource or characteristic which was the basis for designation of the CEA.		E3e, E3f, E3g, E3h,		
Relevant Part I Question(s) a. The proposed action may result in an impairment of natural functions, or "ecosystem services", provided by an undeveloped area, including but not limited to stormwater storage, nutrient cycling, wildlife habitat. b. The proposed action may result in the loss of a current or future recreational resource. c. The proposed action may eliminate open space or recreational resource in an area with few such resources. d. The proposed action may result in loss of an area now used informally by the community as an open space resource. e. Other impacts: 12. Impact on Critical Environmental Areas The proposed action may be located within or adjacent to a critical environmental area (CEA). (See Part 1. E.3.d) If "Yes", answer questions a - c. If "No", go to Section 13. Relevant Part I Question(s) No, or small impact may be located within or adjacent to a critical environmental area (CEA). (See Part 1. E.3.d) If "Yes", answer questions a - c. If "No", go to Section 13. Relevant Part I Question(s) No, or small impact may may be located within or adjacent to a critical environmental area (CEA). (See Part 1. E.3.d) If "Part I Question(s) The proposed action may result in a reduction in the quantity of the resource or characteristic which was the basis for designation of the CEA. b. The proposed action may result in a reduction in the quality of the resource or characteristic which was the basis for designation of the CEA.	The proposed action may result in a loss of recreational opportunities or a reduction of an open space resource as designated in any adopted municipal open space plan. (See Part 1. C.2.c, E.1.c., E.2.q.)	√ N0	o 🗌	YES
services", provided by an undeveloped area, including but not limited to stormwater storage, nutrient cycling, wildlife habitat. E2h, E2m, E2o, E2m, E2o, E2n, E2p b. The proposed action may result in the loss of a current or future recreational resource. C2a, E1c, C2c, E2q c. The proposed action may eliminate open space or recreational resource in an area with few such resources. d. The proposed action may result in loss of an area now used informally by the community as an open space resource. e. Other impacts: 12. Impact on Critical Environmental Areas The proposed action may be located within or adjacent to a critical environmental area (CEA). (See Part 1. E.3.d) If "Yes", answer questions a - c. If "No", go to Section 13. Relevant Part I Question(s) Relevant Part I Question(s) Moderate impact may occur a. The proposed action may result in a reduction in the quantity of the resource or characteristic which was the basis for designation of the CEA. b. The proposed action may result in a reduction in the quality of the resource or characteristic which was the basis for designation of the CEA.		Part I	small impact	to large impact may
c. The proposed action may eliminate open space or recreational resource in an area with few such resources. d. The proposed action may result in loss of an area now used informally by the community as an open space resource. e. Other impacts: 12. Impact on Critical Environmental Areas The proposed action may be located within or adjacent to a critical environmental area (CEA). (See Part 1. E.3.d) If "Yes", answer questions a - c. If "No", go to Section 13. Relevant Part I Question(s) Relevant Part I Question(s) Relevant Part I Question(s) Moderate to large impact may occur a. The proposed action may result in a reduction in the quantity of the resource or characteristic which was the basis for designation of the CEA. b. The proposed action may result in a reduction in the quality of the resource or characteristic which was the basis for designation of the CEA.	services", provided by an undeveloped area, including but not limited to stormwater	E2h, E2m, E2o,	0	
with few such resources. d. The proposed action may result in loss of an area now used informally by the community as an open space resource. e. Other impacts: 12. Impact on Critical Environmental Areas The proposed action may be located within or adjacent to a critical environmental area (CEA). (See Part 1. E.3.d) If "Yes", answer questions a - c. If "No", go to Section 13. Relevant Part I Question(s) Relevant Part I Question(s) Impact may occur a. The proposed action may result in a reduction in the quantity of the resource or characteristic which was the basis for designation of the CEA. b. The proposed action may result in a reduction in the quality of the resource or characteristic which was the basis for designation of the CEA.	b. The proposed action may result in the loss of a current or future recreational resource.		0	0
e. Other impacts: Community as an open space resource. Counter impacts: Counter im			0	0
12. Impact on Critical Environmental Areas The proposed action may be located within or adjacent to a critical environmental area (CEA). (See Part 1. E.3.d) If "Yes", answer questions a - c. If "No", go to Section 13. Relevant Part I Question(s) Relevant Inpact may occur a. The proposed action may result in a reduction in the quantity of the resource or characteristic which was the basis for designation of the CEA. b. The proposed action may result in a reduction in the quality of the resource or characteristic which was the basis for designation of the CEA.		C2c, E1c	0	
The proposed action may be located within or adjacent to a critical environmental area (CEA). (See Part 1. E.3.d) If "Yes", answer questions a - c. If "No", go to Section 13. Relevant Part I Question(s) a. The proposed action may result in a reduction in the quantity of the resource or characteristic which was the basis for designation of the CEA. B. The proposed action may result in a reduction in the quality of the resource or characteristic which was the basis for designation of the CEA.	e. Other impacts:		0	0
a. The proposed action may result in a reduction in the quantity of the resource or characteristic which was the basis for designation of the CEA. B. The proposed action may result in a reduction in the quality of the resource or characteristic which was the basis for designation of the CEA. Relevant Part I Question(s) impact impact may occur E3d E3d E3d E3d D D D D D D D D D D D D D	The proposed action may be located within or adjacent to a critical environmental area (CEA). (See Part 1. E.3.d)	✓ No	0	YES
characteristic which was the basis for designation of the CEA. b. The proposed action may result in a reduction in the quality of the resource or characteristic which was the basis for designation of the CEA.		Part I	small impact	to large impact may
characteristic which was the basis for designation of the CEA.		E3d	П	0
c. Other impacts:		E3d	0	0
	c. Other impacts:		0	

13. Impact on Transportation The proposed action may result in a change to existing transportation systems (See Part 1. D.2.j) If "Yes", answer questions a - f. If "No", go to Section 14.	i. NO) <u>\</u>	YES
y res , answer questions a j. y rio , go to seemen rin	Relevant Part I Question(s)	No, or small impact may occur	Moderate to large impact may occur
a. Projected traffic increase may exceed capacity of existing road network.	D2j	✓	
b. The proposed action may result in the construction of paved parking area for 500 or more vehicles.	D2j	Ø	
c. The proposed action will degrade existing transit access.	D2j		
d. The proposed action will degrade existing pedestrian or bicycle accommodations.	D2j		
e. The proposed action may alter the present pattern of movement of people or goods.	D2j		
f. Other impacts:		Ø	
	<u> </u>		
14. Impact on Energy The proposed action may cause an increase in the use of any form of energy. (See Part 1. D.2.k) If "Yes", answer questions a - e. If "No", go to Section 15.	No	D [YES
	Relevant Part I Question(s)	No, or small impact may occur	Moderate to large impact may occur
a. The proposed action will require a new, or an upgrade to an existing, substation.	D2k		
b. The proposed action will require the creation or extension of an energy transmission or supply system to serve more than 50 single or two-family residences or to serve a commercial or industrial use.	D1f, D1q, D2k	0	0,
or supply system to serve more than 50 single or two-family residences or to serve a	1 '	0	0
or supply system to serve more than 50 single or two-family residences or to serve a commercial or industrial use.	Diq, D2k		
or supply system to serve more than 50 single or two-family residences or to serve a commercial or industrial use. c. The proposed action may utilize more than 2,500 MWhrs per year of electricity. d. The proposed action may involve heating and/or cooling of more than 100,000 square	D1q, D2k D2k	0	0
or supply system to serve more than 50 single or two-family residences or to serve a commercial or industrial use. c. The proposed action may utilize more than 2,500 MWhrs per year of electricity. d. The proposed action may involve heating and/or cooling of more than 100,000 square feet of building area when completed.	D1q, D2k D2k	0	0
or supply system to serve more than 50 single or two-family residences or to serve a commercial or industrial use. c. The proposed action may utilize more than 2,500 MWhrs per year of electricity. d. The proposed action may involve heating and/or cooling of more than 100,000 square feet of building area when completed. e. Other Impacts: 15. Impact on Noise, Odor, and Light The proposed action may result in an increase in noise, odors, or outdoor light (See Part 1. D.2.m., n., and o.)	D1q, D2k D2k D1g	0	0
or supply system to serve more than 50 single or two-family residences or to serve a commercial or industrial use. c. The proposed action may utilize more than 2,500 MWhrs per year of electricity. d. The proposed action may involve heating and/or cooling of more than 100,000 square feet of building area when completed. e. Other Impacts: 15. Impact on Noise, Odor, and Light The proposed action may result in an increase in noise, odors, or outdoor light (See Part 1. D.2.m., n., and o.) If "Yes", answer questions a - f. If "No", go to Section 16.	D1q, D2k D2k D1g Ating. NO Relevant Part I Question(s)	0	0
or supply system to serve more than 50 single or two-family residences or to serve a commercial or industrial use. c. The proposed action may utilize more than 2,500 MWhrs per year of electricity. d. The proposed action may involve heating and/or cooling of more than 100,000 square feet of building area when completed. e. Other Impacts: 15. Impact on Noise, Odor, and Light The proposed action may result in an increase in noise, odors, or outdoor light (See Part 1. D.2.m., n., and o.)	D1q, D2k D2k D1g Ating. NO	No, or small impact	YES Moderate to large impact may
or supply system to serve more than 50 single or two-family residences or to serve a commercial or industrial use. c. The proposed action may utilize more than 2,500 MWhrs per year of electricity. d. The proposed action may involve heating and/or cooling of more than 100,000 square feet of building area when completed. e. Other Impacts: 15. Impact on Noise, Odor, and Light The proposed action may result in an increase in noise, odors, or outdoor light (See Part 1. D.2.m., n., and o.) If "Yes", answer questions a - f. If "No", go to Section 16. a. The proposed action may produce sound above noise levels established by local	D1q, D2k D2k D1g Ating. NO Relevant Part I Question(s)	No, or small impact may occur	YES Moderate to large impact may occur

e. The proposed action may result in lighting creating sky-glow brighter than existing area conditions.	D2n, E1a		
f. Other impacts:			0
16. Impact on Human Health The proposed action may have an impact on human health from exposure to new or existing sources of contaminants. (See Part 1.D.2.q., E.1. d. f. g. an If "Yes", answer questions a - m. If "No", go to Section 17.	od h.)	D	YES
	Relevant Part I Question(s)	No,or small impact may cccur	Moderate to large impact may occur
a. The proposed action is located within 1500 feet of a school, hospital, licensed day care center, group home, nursing home or retirement community.	Eld	0	
b. The site of the proposed action is currently undergoing remediation.	Elg, Elh	0	0
c. There is a completed emergency spill remediation, or a completed environmental site remediation on, or adjacent to, the site of the proposed action.	Elg, Elh	0	0
d. The site of the action is subject to an institutional control limiting the use of the property (e.g., easement or deed restriction).	Elg, Elh	а	0
e. The proposed action may affect institutional control measures that were put in place to ensure that the site remains protective of the environment and human health.	Elg, Elh	0	0
f. The proposed action has adequate control measures in place to ensure that future generation, treatment and/or disposal of hazardous wastes will be protective of the environment and human health.	D2t	0	0
g. The proposed action involves construction or modification of a solid waste management facility.	D2q, E1f	0	0
h. The proposed action may result in the unearthing of solid or hazardous waste.	D2q, E1f	0	0
i. The proposed action may result in an increase in the rate of disposal, or processing, of solid waste.	D2r, D2s	0	0
j. The proposed action may result in excavation or other disturbance within 2000 feet of a site used for the disposal of solid or hazardous waste.	Elf, Elg Elh	а	
k. The proposed action may result in the migration of explosive gases from a landfill site to adjacent off site structures.	Elf, Elg	О	0
The proposed action may result in the release of contaminated leachate from the project site.	D2s, E1f, D2r		0
m. Other impacts:			

d. The proposed action may result in light shining onto adjoining properties.

D2n

17. Consistency with Community Plans The proposed action is not consistent with adopted land use plans. (See Part 1. C.1, C.2. and C.3.)	NO	✓ Y	'ES
If "Yes", answer questions a - h. If "No", go to Section 18.	Relevant Part I Question(s)	No, or small impact may occur	Moderate to large impact may occur
a. The proposed action's land use components may be different from, or in sharp contrast to, current surrounding land use pattern(s).	C2, C3, D1a E1a, E1b	Ø	
b. The proposed action will cause the permanent population of the city, town or village in which the project is located to grow by more than 5%.	C2	Ø	
c. The proposed action is inconsistent with local land use plans or zoning regulations.	C2, C2, C3	Z	
d. The proposed action is inconsistent with any County plans, or other regional land use plans.	C2, C2	Ø	
e. The proposed action may cause a change in the density of development that is not supported by existing infrastructure or is distant from existing infrastructure.	C3, D1c, D1d, D1f, D1d, Elb	Z	
f. The proposed action is located in an area characterized by low density development that will require new or expanded public infrastructure.	C4, D2c, D2d D2j		
g. The proposed action may induce secondary development impacts (e.g., residential or commercial development not included in the proposed action)	C2a	Ø	
h. Other:		Ø	
18. Consistency with Community Character The proposed project is inconsistent with the existing community character. (See Part 1. C.2, C.3, D.2, E.3)	√ NC)	/ES
The proposed project is inconsistent with the existing community character.	Relevant Part I Question(s)	No, or small impact may occur	Moderate to large impact may occur
The proposed project is inconsistent with the existing community character. (See Part 1. C.2, C.3, D.2, E.3)	Relevant Part I	No, or small impact	Moderate to large impact may
The proposed project is inconsistent with the existing community character. (See Part 1. C.2, C.3, D.2, E.3) If "Yes", answer questions a - g. If "No", proceed to Part 3. a. The proposed action may replace or eliminate existing facilities, structures, or areas	Relevant Part I Question(s)	No, or small impact may occur	Moderate to large impact may occur
The proposed project is inconsistent with the existing community character. (See Part 1. C.2, C.3, D.2, E.3) If "Yes", answer questions a - g. If "No", proceed to Part 3. a. The proposed action may replace or eliminate existing facilities, structures, or areas of historic importance to the community. b. The proposed action may create a demand for additional community services (e.g.	Relevant Part I Question(s) E3e, E3f, E3g	No, or small impact may occur	Moderate to large impact may occur
The proposed project is inconsistent with the existing community character. (See Part 1. C.2, C.3, D.2, E.3) If "Yes", answer questions a - g. If "No", proceed to Part 3. a. The proposed action may replace or eliminate existing facilities, structures, or areas of historic importance to the community. b. The proposed action may create a demand for additional community services (e.g. schools, police and fire) c. The proposed action may displace affordable or low-income housing in an area where	Relevant Part I Question(s) E3e, E3f, E3g C4 C2, C3, D1f	No, or small impact may occur	Moderate to large impact may occur
The proposed project is inconsistent with the existing community character. (See Part 1. C.2, C.3, D.2, E.3) If "Yes", answer questions a - g. If "No", proceed to Part 3. a. The proposed action may replace or eliminate existing facilities, structures, or areas of historic importance to the community. b. The proposed action may create a demand for additional community services (e.g. schools, police and fire) c. The proposed action may displace affordable or low-income housing in an area where there is a shortage of such housing. d. The proposed action may interfere with the use or enjoyment of officially recognized	Relevant Part I Question(s) E3e, E3f, E3g C4 C2, C3, D1f D1g, E1a	No, or small impact may occur	Moderate to large impact may occur
The proposed project is inconsistent with the existing community character. (See Part 1. C.2, C.3, D.2, E.3) If "Yes", answer questions a - g. If "No", proceed to Part 3. a. The proposed action may replace or eliminate existing facilities, structures, or areas of historic importance to the community. b. The proposed action may create a demand for additional community services (e.g. schools, police and fire) c. The proposed action may displace affordable or low-income housing in an area where there is a shortage of such housing. d. The proposed action may interfere with the use or enjoyment of officially recognized or designated public resources. e. The proposed action is inconsistent with the predominant architectural scale and	Relevant Part I Question(s) E3e, E3f, E3g C4 C2, C3, D1f D1g, E1a C2, E3	No, or small impact may occur	Moderate to large impact may occur

PRINT FULL FORM

Project : Crittenden Road Property Sale

Date: 07/11/2023

Full Environmental Assessment Form Part 3 - Evaluation of the Magnitude and Importance of Project Impacts and Determination of Significance

Part 3 provides the reasons in support of the determination of significance. The lead agency must complete Part 3 for every question in Part 2 where the impact has been identified as potentially moderate to large or where there is a need to explain why a particular element of the proposed action will not, or may, result in a significant adverse environmental impact.

Based on the analysis in Part 3, the lead agency must decide whether to require an environmental impact statement to further assess the proposed action or whether available information is sufficient for the lead agency to conclude that the proposed action will not have a significant adverse environmental impact. By completing the certification on the next page, the lead agency can complete its determination of significance.

Reasons Supporting This Determination:

To complete this section:

- Identify the impact based on the Part 2 responses and describe its magnitude. Magnitude considers factors such as severity, size or extent of an impact.
- Assess the importance of the impact. Importance relates to the geographic scope, duration, probability of the impact
 occurring, number of people affected by the impact and any additional environmental consequences if the impact were to
 occur.
- The assessment should take into consideration any design element or project changes.
- Repeat this process for each Part 2 question where the impact has been identified as potentially moderate to large or where
 there is a need to explain why a particular element of the proposed action will not, or may, result in a significant adverse
 environmental impact.
- Provide the reason(s) why the impact may, or will not, result in a significant adverse environmental impact
- For Conditional Negative Declarations identify the specific condition(s) imposed that will modify the proposed action so that no significant adverse environmental impacts will result.
- Attach additional sheets, as needed.

This action is for the sale of 55 parcels totaling approximately 30+/- acres. This property sale is adjacent to, or substantially contiguous to, the Lehigh Valley Trail Ext. running north/south from the Erie Canal to the Monroe County owned Lehigh Valley Trail running east/west and the Town of Brighton's Lynch Woods Nature Park. Additionally, the Monroe County owned and managed Genesee Valley Park and Genesee Valley Golf Course is approximately 466+/- feet from this action.

On Part 2 of the FEAF, question #7 indicated that the proposed action may result in a loss of flora or fauna. Currently, these parcels are largely undeveloped. The sale of the parcels may result in development which may cause a loss of flora and fauna on site as the property "will potentially support future substation and transmission upgrades that are in development at this time." Substation and Transmission upgrades may result in clear cutting, filling, and ongoing maintenance to vegetation to the site. The site is not known to host: rare, threatened, or endangered species as listed by New York State or the federal government; any species of special concern or conservation need or any habitat used by the same, as listed by New York State or the federal government. Accordingly, it is not anticipated that any loss of flora or fauna will have no or small impact to the environment.

Question #7(d), Impact on Transportation indicated the proposed action may result in a change to existing transportation systems. The Lehigh Valley Trail Ext. is a non-motorized trail that connects cyclists, pedestrians, and hikers to portions of the City of Rochester and the Town's of Brighton and Henrietta. By connections to other existing trails or mixed use paths, users can connect with many Monroe County communities via the Erie Canal Trail, Lehigh Valley Trail, Auburn Trail, Lake Ontario State Parkway Trail, the Genesee Riverway Trail, the Genesee Greenway Trail, and others. Accordingly, "future substation and transmission upgrades that are in development at this time" may impact the user experience, due to temporary construction debris, delay, or permanent change due to land use changes from forested and early-successional vegetation to developed or commercial land uses. Although, this sale may lead to potential substation and transmission upgrades that may impact the Lehigh Valley Trail the impact is expected to be small and/or temporary in nature.

Question #17, Consistency with Community Plans indicated that the potential development of these parcels for commercial or industrial use is not consistent with the adopted land use plans of the Town of Brighton. The majority of parcels are currently zoned Residential Large Lot (RLL) and future land use maps from "Envision Brighton 2028 - Comprehensive Plan" identify that this area, potentially parcels a part of this sale are identified as Town Parks and Open Space. Specifically, question 17(g) indicates that the proposed action may induce secondary impacts such as clearing of trees and vegetation, access roads, and commercial development in an area currently zoned residential large lot and proposed in a future land use map as Town Parks and Open Space. Although the area is envisioned as Town Park and Open Space, substations and transmission lines for utilities are ubiquitous in Monroe County and the Town of Brighton and are often intermixed into residential, rural, suburban, and commercial land uses. The development of such, may have small impacts to the community and be inconsistent with community plans, however these impacts may be further ameliorated by buffers, barriers, and site design that allow utilities or industrial uses to fit in to existing land uses or be in close proximity to dissimilar land uses.

Determination of Significance - Type 1 and Unlisted Actions					
SEQR Status:	✓ Type 1	Unlisted			
Identify portions of	EAF completed for this	Project: Part 1	Part 2	✓ Part 3	

Upon review of the information recorded on this EAF, as noted, plus this additional support information Monroe County's Geographic Information Services (GIS) and data sets from the Genesee Transportation Council (GTC). New York State, the Federal Government, and other publicly available datasets.
and considering both the magnitude and importance of each identified potential impact, it is the conclusion of the Monroe County as lead agency that:
A. This project will result in no significant adverse impacts on the environment, and, therefore, an environmental impact statement need not be prepared. Accordingly, this negative declaration is issued.
B. Although this project could have a significant adverse impact on the environment, that impact will be avoided or substantially mitigated because of the following conditions which will be required by the lead agency:
There will, therefore, be no significant adverse impacts from the project as conditioned, and, therefore, this conditioned negative declaration is issued. A conditioned negative declaration may be used only for UNLISTED actions (see 6 NYCRR 617.7(d)).
C. This Project may result in one or more significant adverse impacts on the environment, and an environmental impact statement must be prepared to further assess the impact(s) and possible mitigation and to explore alternatives to avoid or reduce those impacts. Accordingly, this positive declaration is issued.
Name of Action: Crittenden Road Property Sale
Name of Lead Agency: Monroe County
Name of Responsible Officer in Lead Agency: Adam J. Bello
Title of Responsible Officer: County Executive
Signature of Responsible Officer in Lead Agency: Date:
Signature of Preparer (if different from Responsible Officer) Date: 07/11/2023
For Further Information:
Contact Person: Monroe County
Address: 39 West Main Street, Rochester, NY
Telephone Number: 753-1000
E-mail:
For Type 1 Actions and Conditioned Negative Declarations, a copy of this Notice is sent to:
Chief Executive Officer of the political subdivision in which the action will be principally located (e.g., Town / City / Village of) Other involved agencies (if any) Applicant (if any) Environmental Notice Bulletin: http://www.dec.ny.gov/enb/enb.html
Environmental Profise Burletin. http://www.dec.ny.gov/eno/ene.num



Bv	Legislators	Johns	and	McCabe

Intro. No	
RESOLUTION NO.	OF 2023

CLASSIFICATION OF ACTION AND DETERMINATION OF SIGNIFICANCE PURSUANT TO STATE ENVIRONMENTAL QUALITY REVIEW ACT FOR DESIGNATION TO SERVE AS LEAD AGENCY, SALE OF COUNTY OWNED PROPERTY LOCATED ALONG CRITTENDEN ROAD IN TOWN OF BRIGHTON, STATE OF NEW YORK

BE IT RESOLVED BY THE LEGISLATURE OF THE COUNTY OF MONROE, as follows:

Section 1. The Monroe County Legislature determines that the sale of the following County owned tax foreclosure property located along Crittenden Road in the Town of Brighton is a Type I action.

<u>Parcel</u>	Offeror	Offered Amount
Pembroke Avenue TA # 148.14-4-8 Town of Brighton	Rochester Gas and Electric Corp 3 City Center, 180 S. Clinton Ave Rochester, New York 14604	\$180,000
Pembroke Avenue TA # 148.14-4-9 Town of Brighton	Rochester Gas and Electric Corp 3 City Center, 180 S. Clinton Ave Rochester, New York 14604	
Pembroke Avenue TA # 148.14-4-10 Town of Brighton	Rochester Gas and Electric Corp 3 City Center, 180 S. Clinton Ave Rochester, New York 14604	
Pembroke Avenue TA # 148.14-4-11 Town of Brighton	Rochester Gas and Electric Corp 3 City Center, 180 S. Clinton Ave Rochester, New York 14604	
Pembroke Avenue TA # 148.14-4-12 Town of Brighton	Rochester Gas and Electric Corp 3 City Center, 180 S. Clinton Ave Rochester, New York 14604	
Pembroke Avenue TA # 148.14-4-13 Town of Brighton	Rochester Gas and Electric Corp 3 City Center, 180 S. Clinton Ave Rochester, New York 14604	
Pembroke Avenue TA # 148.14-4-14 Town of Brighton	Rochester Gas and Electric Corp 3 City Center, 180 S. Clinton Ave Rochester, New York 14604	
Pembroke Avenue TA # 148.14-4-15 Town of Brighton	Rochester Gas and Electric Corp 3 City Center, 180 S. Clinton Ave Rochester, New York 14604	

Compton Park Rochester Gas and Electric Corp TA # 148,14-4-25 3 City Center, 180 S. Clinton Ave. Town of Brighton Rochester, New York 14604 Rochester Gas and Electric Corp Compton Park TA # 148.14-4-26 3 City Center, 180 S. Clinton Ave. Town of Brighton Rochester, New York 14604 Rochester Gas and Electric Corp Compton Park 3 City Center, 180 S. Clinton Ave TA # 148.14-4-27 Town of Brighton Rochester, New York 14604 Compton Park Rochester Gas and Electric Corp TA # 148.14-4-28 3 City Center, 180 S. Clinton Ave. Town of Brighton Rochester, New York 14604 Compton Park Rochester Gas and Electric Corp 3 City Center, 180 S. Clinton Ave. TA # 148.14-4-29 Town of Brighton Rochester, New York 14604 Pembroke Avenue Rochester Gas and Electric Corp 3 City Center, 180 S. Clinton Ave TA # 148.14-4-30 Town of Brighton Rochester, New York 14604 Pembroke Avenue Rochester Gas and Electric Corp TA # 148.14-4-31 3 City Center, 180 S. Clinton Ave Town of Brighton Rochester, New York 14604 Pembroke Avenue Rochester Gas and Electric Corp TA # 148.14-4-32 3 City Center, 180 S. Clinton Ave. Town of Brighton Rochester, New York 14604 Rochester Gas and Electric Corp Pembroke Avenue TA # 148.14-4-33 3 City Center, 180 S. Clinton Ave Rochester, New York 14604 Town of Brighton Pembroke Avenue Rochester Gas and Electric Corp TA # 148.14-4-34 3 City Center, 180 S. Clinton Ave Town of Brighton Rochester, New York 14604 Pembroke Avenue Rochester Gas and Electric Corp TA # 148.14-4-35 3 City Center, 180 S. Clinton Ave Rochester, New York 14604 Town of Brighton Pembroke Avenue Rochester Gas and Electric Corp TA # 148.14-4-36 3 City Center, 180 S. Clinton Ave Town of Brighton Rochester, New York 14604 Pembroke Avenue Rochester Gas and Electric Corp TA # 148.14-4-37 3 City Center, 180 S. Clinton Ave Rochester, New York 14604 Town of Brighton

Rochester Gas and Electric Corp Compton Park TA # 148.14-4-38 3 City Center, 180 S. Clinton Ave. Town of Brighton Rochester, New York 14604 Rochester Gas and Electric Corp Compton Park TA # 148.14-4-39 3 City Center, 180 S. Clinton Ave Rochester, New York 14604 Town of Brighton Compton Park Rochester Gas and Electric Corp TA # 148.14-4-40 3 City Center, 180 S. Clinton Ave. Rochester, New York 14604 Town of Brighton Compton Park Rochester Gas and Electric Corp TA # 148.14-4-41 3 City Center, 180 S. Clinton Ave Town of Brighton Rochester, New York 14604 Compton Park Rochester Gas and Electric Corp TA # 148.15-1-3 3 City Center, 180 S. Clinton Ave Town of Brighton Rochester, New York 14604 Compton Park Rochester Gas and Electric Corp 3 City Center, 180 S. Clinton Ave TA # 148.15-1-4 Rochester, New York 14604 Town of Brighton Compton Park Rochester Gas and Electric Corp TA # 148.15-1-5 3 City Center, 180 S. Clinton Ave Rochester, New York 14604 Town of Brighton Compton Park Rochester Gas and Electric Corp TA # 148.15-1-6 3 City Center, 180 S. Clinton Ave. Town of Brighton Rochester, New York 14604 Compton Park Rochester Gas and Electric Corp TA # 148.15-1-7 3 City Center, 180 S. Clinton Ave Rochester, New York 14604 Town of Brighton Compton Park Rochester Gas and Electric Corp 3 City Center, 180 S. Clinton Ave TA # 148.15-1-8 Town of Brighton Rochester, New York 14604 Compton Park Rochester Gas and Electric Corp TA # 148.15-1-10 3 City Center, 180 S. Clinton Ave Rochester, New York 14604 Town of Brighton Compton Park Rochester Gas and Electric Corp TA # 148.15-1-11 3 City Center, 180 S. Clinton Ave Rochester, New York 14604 Town of Brighton Compton Park Rochester Gas and Electric Corp TA # 148.15-1-12 3 City Center, 180 S. Clinton Ave Town of Brighton Rochester, New York 14604

Rochester Gas and Electric Corp Belaire Avenue TA # 148.15-1-13 3 City Center, 180 S. Clinton Ave Rochester, New York 14604 Town of Brighton Belaire Avenue Rochester Gas and Electric Corp TA # 148.15-1-14 3 City Center, 180 S. Clinton Ave Rochester, New York 14604 Town of Brighton Belaire Avenue Rochester Gas and Electric Corp TA # 148.15-1-15 3 City Center, 180 S. Clinton Ave Rochester, New York 14604 Town of Brighton Rochester Gas and Electric Corp Belaire Avenue TA # 148.15-1-16 3 City Center, 180 S. Clinton Ave Rochester, New York 14604 Town of Brighton Belaire Avenue Rochester Gas and Electric Corp TA # 148.15-1-17 3 City Center, 180 S. Clinton Ave Rochester, New York 14604 Town of Brighton Belaire Avenue Rochester Gas and Electric Corp 3 City Center, 180 S. Clinton Ave. TA # 148.15-1-18 Town of Brighton Rochester, New York 14604 Rochester Gas and Electric Corp Belaire Avenue TA # 148.15-1-19 3 City Center, 180 S. Clinton Ave Rochester, New York 14604 Town of Brighton Belaire Avenue Rochester Gas and Electric Corp TA # 148.15-1-20 3 City Center, 180 S. Clinton Ave Town of Brighton Rochester, New York 14604 Belaire Avenue Rochester Gas and Electric Corp TA # 148.15-1-21 3 City Center, 180 S. Clinton Ave Rochester, New York 14604 Town of Brighton Rochester Gas and Electric Corp Belaire Avenue 3 City Center, 180 S. Clinton Ave TA # 148.15-1-27 Rochester, New York 14604 Town of Brighton Belaire Avenue Rochester Gas and Electric Corp 3 City Center, 180 S. Clinton Ave TA # 148.15-1-28 Town of Brighton Rochester, New York 14604 Belaire Avenue Rochester Gas and Electric Corp TA # 148.15-1-29 3 City Center, 180 S. Clinton Ave Rochester, New York 14604 Town of Brighton Belaire Avenue Rochester Gas and Electric Corp 3 City Center, 180 S. Clinton Ave TA # 148.15-1-30 Rochester, New York 14604 Town of Brighton

Belaire Avenue TA # 148.15-1-31 Town of Brighton	Rochester Gas and Electric Corp 3 City Center, 180 S. Clinton Ave Rochester, New York 14604	
Belaire Avenue TA # 148.15-1-32 Town of Brighton	Rochester Gas and Electric Corp 3 City Center, 180 S. Clinton Ave Rochester, New York 14604	
Belaire Avenue TA # 148.15-1-33 Town of Brighton	Rochester Gas and Electric Corp 3 City Center, 180 S. Clinton Ave Rochester, New York 14604	
Belaire Avenue TA # 148.15-1-34 Town of Brighton	Rochester Gas and Electric Corp 3 City Center, 180 S. Clinton Ave Rochester, New York 14604	
Belaire Avenue TA # 148.15-1-35 Town of Brighton	Rochester Gas and Electric Corp 3 City Center, 180 S. Clinton Ave Rochester, New York 14604	
Belaire Avenue TA # 148.15-1-36 Town of Brighton	Rochester Gas and Electric Corp 3 City Center, 180 S. Clinton Ave Rochester, New York 14604	
Crittenden Road TA # 148.15-1-25 Town of Brighton	Rochester Gas and Electric Corp 3 City Center, 180 S. Clinton Ave Rochester, New York 14604	\$29,000
Crittenden Road TA # 148.15-1-26 Town of Brighton	Rochester Gas and Electric Corp 3 City Center, 180 S. Clinton Ave Rochester, New York 14604	\$29,000

Section 2. The Monroe County Legislature determines that Monroe County is hereby designated as Lead Agency.

Section 3. The Monroe County Legislature has reviewed and considered the Full Environmental Assessment Form dated July 21, 2023, and has considered the potential environmental impacts of the sale of County owned property along Crittenden Road located in the Town of Brighton pursuant to the requirements of State Environmental Quality Review Act and has found that the proposed action will not result in any significant adverse environmental impacts. The Monroe County Legislature hereby issues and adopts the Negative Declaration attached hereto and made a part hereof and determines that an environmental impact statement is not required.

Section 4. The County Executive, or his designee, is hereby authorized to take such actions to comply with the requirements of the State Environmental Quality Review Act, including without limitation, the execution of documents and the filing, distribution, and publication of the documents required under the State Environmental Quality Review Act, and any other actions to implement the intent of this resolution.

Section 5. This resolution shall take effect in accordance with Section C2-7 of the Monroe County Charter.

Environment and Public Works C File No. 23-0263	ommittee; August 21, 2023 - CV: 7-0
ADOPTION: Date:	Vote:
A	CTION BY THE COUNTY EXECUTIVE
APPROVED:	VETOED:
SIGNATURE:	DATE:
EEEECTIVE DATE OF RESOLI	ITION.

Full Environmental Assessment Form Part 1 - Project and Setting

Instructions for Completing Part 1

Part 1 is to be completed by the applicant or project sponsor. Responses become part of the application for approval or funding, are subject to public review, and may be subject to further verification.

Complete Part 1 based on information currently available. If additional research or investigation would be needed to fully respond to any item, please answer as thoroughly as possible based on current information; indicate whether missing information does not exist, or is not reasonably available to the sponsor; and, when possible, generally describe work or studies which would be necessary to update or fully develop that information.

Applicants/sponsors must complete all items in Sections A & B. In Sections C, D & E, most items contain an initial question that must be answered either "Yes" or "No". If the answer to the initial question is "Yes", complete the sub-questions that follow. If the answer to the initial question is "No", proceed to the next question. Section F allows the project sponsor to identify and attach any additional information. Section G requires the name and signature of the applicant or project sponsor to verify that the information contained in Part 1 is accurate and complete.

A. Project and Applicant/Sponsor Information.

Name of Action or Project:		
Sale of 30 +/- acres to Rochester Gas & Electric		
Project Location (describe, and attach a general location map):		
South of Crittendon Road		
Brief Description of Proposed Action (include purpose or need):		
RGE is seeking to purchase approximately 30 acres of land (55 separate tax map parce located adjacent to property owned by RGE and used for transmission purposes. The F substation and transmission upgrades in the future.	el numbers) from Monroe Coun Property to be acquired may be	ty (the Property). The Property is used to potentially support
Name of Applicant/Sponsor:	Telephone:	
Rochester Gas & Electric	E-Mail:	
Address: 3 City Center, 180 S. Clinton Ave.		
City/PO: Rochester	State: NY	Zip Code: 14604
Project Contact (if not same as sponsor; give name and title/role):	Telephone:	
Jason Cronin	E-Mail:	
Address:		
City/PO:	State:	Zip Code:
Property Owner (if not same as sponsor):	Telephone:	
	E-Mail:	
Address:		
City/PO:	State:	Zip Code:
		

B. Government Approvals

B. Government Approvals, Funding, or Sporassistance.)	nsorship. ("Funding" includes grants, loans, ta	x relief, and any other	forms of financial
Government Entity	If Yes: Identify Agency and Approval(s) Required	Application (Actual or p	
a. City Council, Town Board, Yes No or Village Board of Trustees			
b. City, Town or Village Yes No Planning Board or Commission			
c. City, Town or Yes No Village Zoning Board of Appeals			
d. Other local agencies ☐Yes☑No			
e. County agencies ✓ Yes No	Referral to sell real property.		
f. Regional agencies Yes No			
g. State agencies Yes No			
h. Federal agencies Yes No			
i. Coastal Resources. i. Is the project site within a Coastal Area,	or the waterfront area of a Designated Inland W	aterway?	□Yes ZNo
ii. Is the project site located in a community iii. Is the project site within a Coastal Erosion	with an approved Local Waterfront Revitalizat 1 Hazard Area?	ion Program?	Yes No
C. Planning and Zoning			
C.1. Planning and zoning actions.			
Will administrative or legislative adoption, or a only approval(s) which must be granted to ena If Yes, complete sections C, F and G. If No, proceed to question C.2 and complete sections C.2 and complete sections C.2.	mendment of a plan, local law, ordinance, rule ble the proposed action to proceed? mplete all remaining sections and questions in F		☐ Yes ☑No
C.2. Adopted land use plans.			
a. Do any municipally adopted (city, town, vi	lage or county) comprehensive land use plan(s	include the site	✓Yes□No
If Yes, does the comprehensive plan include sp would be located?		proposed action	✓Yes□No
or other?) If Yes, identify the plan(s):	local or regional special planning district (for enated State or Federal heritage area; watershed to	xample: Greenway; management plan;	✓ Yes No
NYS Heritage Area. West Erie Canal Corridor			
c. Is the proposed action located wholly or par or an adopted municipal farmland protection If Yes, identify the plan(s):	tially within an area listed in an adopted munic n plan?	pal open space plan,	Yes☑No

M	Q
14	4

	(4, (
C.3. Zoning	
a. Is the site of the proposed action located in a municipality with an adopted zoning law or ordinance. If Yes, what is the zoning classification(s) including any applicable overlay district? Residential Large Lot	☑ Yes □ No
b. Is the use permitted or allowed by a special or conditional use permit?	☑ Yes ☐ No
c. Is a zoning change requested as part of the proposed action? If Yes, i. What is the proposed new zoning for the site?	☐ Yes ☑ No
C.4. Existing community services.	
a. In what school district is the project site located? Rush-Henrietta School District	
b. What police or other public protection forces serve the project site? Brighton Police Department	
c. Which fire protection and emergency medical services serve the project site? West Brighton Fire Protection District	
d. What parks serve the project site? Lynch Woods Nature Park, Lehigh Valley Trail - Ext., Genesee Valley Park	
D. Project Details	
D.1. Proposed and Potential Development	
a. What is the general nature of the proposed action (e.g., residential, industrial, commercial, recreational; if mixed components)? Sale of real property	ed, include all
b. a. Total acreage of the site of the proposed action? b. Total acreage to be physically disturbed? c. Total acreage (project site and any contiguous properties) owned or controlled by the applicant or project sponsor? RGE owns 66 27 acres	
c. Is the proposed action an expansion of an existing project or use? i. If Yes, what is the approximate percentage of the proposed expansion and identify the units (e.g., acres, mile square feet)? Units:	☐ Yes☑No es, housing units,
d. Is the proposed action a subdivision, or does it include a subdivision? If Yes, i. Purpose or type of subdivision? (e.g., residential, industrial, commercial; if mixed, specify types)	□Yes ZNo
ii. Is a cluster/conservation layout proposed? iii. Number of lots proposed? iv. Minimum and maximum proposed lot sizes? Minimum Maximum	Yes No
e. Will the proposed action be constructed in multiple phases? i. If No, anticipated period of construction: ii. If Yes: Total number of phases anticipated Anticipated commencement date of phase 1 (including demolition) Anticipated completion date of final phase Generally describe connections or relationships among phases, including any contingencies where prog	☐ Yes ☑ No ress of one phase may
determine timing or duration of future phases:	++++++++

				1910
f. Does the project include new resid				□Yes☑No
If Yes, show numbers of units propo		Ti Family	Matricle Comits (Company	>
One Family	Two Family	Three Family	Multiple Family (four or m	ore)
Initial Phase				
At completion				
of all phases				
g. Does the proposed action include	new non-residenti	al construction (incl	uding expansions)?	☐Yes Z No
If Yes,			•	
i. Total number of structures				a l
ii. Dimensions (in feet) of largest p		height;	width; and le square feet	ngth
iii. Approximate extent of building	•			
h. Does the proposed action include	construction or ot	her activities that wi	Il result in the impoundment of	any □Yes ☑No
liquids, such as creation of a water	er supply, reservou	r, pono, lake, waste	lagoon or other storage?	
i. Purpose of the impoundment:				
ii. If a water impoundment, the prin	cipal source of the	water:	Ground water Surface wa	ter streams Other specify:
iii. If other than water, identify the t	ype of impounded	contained liquids ar	nd their source.	
tu A propriemate sign of the propose	d impoundment	Volume:	million gallons; surfac	e area: acres
iv. Approximate size of the proposev. Dimensions of the proposed dan	a impoundment. Lar impounding st		height; length	carea. acres
vi. Construction method/materials	for the proposed d	am or impounding s		ood, concrete):
				1000-00
		-9		
D.2. Project Operations				FE 11/2-11
a. Does the proposed action include	any excavation, m	ining or dradging	during construction operations	or both? Yes No
(Not including general site prepar				
(Not including general site prepar materials will remain onsite)				
(Not including general site prepar materials will remain onsite) If Yes:	ation, grading or i	nstallation of utilitie		
(Not including general site prepar materials will remain onsite) If Yes: i. What is the purpose of the excav	ation, grading or it	nstallation of utilitie	s or foundations where all exca	
(Not including general site prepar materials will remain onsite) If Yes: i. What is the purpose of the excav ii. How much material (including ro	ration, grading or in ration or dredging? tock, earth, sedimen	nstallation of utilitie	s or foundations where all exca	
(Not including general site prepar materials will remain onsite) If Yes: i. What is the purpose of the excav ii. How much material (including ro Volume (specify tons or cu Over what duration of time	ration, grading or in ration or dredging? rock, earth, sedimen abic yards):	nstallation of utilitie	s or foundations where all excar to be removed from the site?	vated
(Not including general site prepar materials will remain onsite) If Yes: i. What is the purpose of the excav ii. How much material (including ro Volume (specify tons or cu	ration, grading or in ration or dredging? rock, earth, sedimen abic yards):	nstallation of utilitie	s or foundations where all excar to be removed from the site?	vated
(Not including general site prepar materials will remain onsite) If Yes: i. What is the purpose of the excav ii. How much material (including ro Volume (specify tons or cu Over what duration of time	ration, grading or in ration or dredging? rock, earth, sedimen abic yards):	nstallation of utilitie	s or foundations where all excar to be removed from the site?	vated
(Not including general site prepar materials will remain onsite) If Yes: i. What is the purpose of the excavii. How much material (including ro Volume (specify tons or cu Over what duration of time iii. Describe nature and characteristic	ration, grading or in ration or dredging? tock, earth, sedimentable yards): 1:? ics of materials to	nstallation of utilitie ts, etc.) is proposed be excavated or drec	s or foundations where all excar to be removed from the site?	or dispose of them.
(Not including general site prepar materials will remain onsite) If Yes: i. What is the purpose of the excavii. How much material (including rown of the excaviii. How much material (including rown of the excaviii. Describe nature and characteristiii. Describe nature and characteristiiv. Will there be onsite dewatering	ration, grading or in ration or dredging? tock, earth, sedimentable yards): 1:? ics of materials to	nstallation of utilitie ts, etc.) is proposed be excavated or drec	s or foundations where all excar to be removed from the site?	vated
(Not including general site prepar materials will remain onsite) If Yes: i. What is the purpose of the excavii. How much material (including ro Volume (specify tons or cu Over what duration of time iii. Describe nature and characteristic	ration, grading or in ration or dredging? tock, earth, sedimentable yards): 1:? ics of materials to	nstallation of utilitie ts, etc.) is proposed be excavated or drec	s or foundations where all excar to be removed from the site?	or dispose of them.
(Not including general site prepar materials will remain onsite) If Yes: i. What is the purpose of the excavii. How much material (including ro Volume (specify tons or cu Over what duration of time iii. Describe nature and characteristiciv. Will there be onsite dewatering If yes, describe.	ration, grading or in ration or dredging? rock, earth, sedimentable yards): er? ics of materials to or processing of e	nstallation of utilitie ts, etc.) is proposed be excavated or drec xcavated materials?	s or foundations where all excar to be removed from the site?	or dispose of them.
(Not including general site prepar materials will remain onsite) If Yes: i. What is the purpose of the excavii. How much material (including ro Volume (specify tons or cu Over what duration of time iii. Describe nature and characteristicity. Will there be onsite dewatering If yes, describe. v. What is the total area to be dredevi. What is the maximum area to be	ration, grading or in ration or dredging? rck, earth, sedimentable yards): es? ics of materials to or processing of e ged or excavated?	nstallation of utilitie ts, etc.) is proposed be excavated or drec xcavated materials?	s or foundations where all excar to be removed from the site? dged, and plans to use, manage of	or dispose of them.
(Not including general site prepar materials will remain onsite) If Yes: i. What is the purpose of the excavii. How much material (including ro Volume (specify tons or cu Over what duration of time iii. Describe nature and characteristicity. Vill there be onsite dewatering If yes, describe. v. What is the total area to be dreduvi. What is the maximum area to be vii. What would be the maximum described.	ration, grading or in ration or dredging? rock, earth, sedimentable yards): e? ics of materials to or processing of e ged or excavated? e worked at any on epth of excavation	nstallation of utilitie ts, etc.) is proposed be excavated or drec xcavated materials?	s or foundations where all excar to be removed from the site?	or dispose of them. Yes No
(Not including general site prepar materials will remain onsite) If Yes: i. What is the purpose of the excavii. How much material (including ro Volume (specify tons or cu Over what duration of time iii. Describe nature and characteristicity. Will there be onsite dewatering If yes, describe. v. What is the total area to be dreduvi. What is the maximum area to be vii. What would be the maximum deviii. Will the excavation require blass.	ration, grading or in ration or dredging? rock, earth, sedimentable yards): entering: rics of materials to or processing of entering or excavated? entering:	nstallation of utilitie ts, etc.) is proposed be excavated or drec xcavated materials?	s or foundations where all excar to be removed from the site? dged, and plans to use, manage of	or dispose of them.
(Not including general site prepar materials will remain onsite) If Yes: i. What is the purpose of the excavii. How much material (including ro Volume (specify tons or cu Over what duration of time iii. Describe nature and characteristicity. Vill there be onsite dewatering If yes, describe. v. What is the total area to be dreduvi. What is the maximum area to be vii. What would be the maximum described.	ration, grading or in ration or dredging? rock, earth, sedimentable yards): entering: rics of materials to or processing of entering or excavated? entering:	nstallation of utilitie ts, etc.) is proposed be excavated or drec xcavated materials?	s or foundations where all excar to be removed from the site? dged, and plans to use, manage of	or dispose of them. Yes No
(Not including general site prepar materials will remain onsite) If Yes: i. What is the purpose of the excavii. How much material (including ro Volume (specify tons or cu Over what duration of time iii. Describe nature and characteristic iv. Will there be onsite dewatering If yes, describe. v. What is the total area to be dredged, with what would be the maximum deviii. Will the excavation require blast	ration, grading or in ration or dredging? rock, earth, sedimentable yards): entering: rics of materials to or processing of entering or excavated? entering:	nstallation of utilitie ts, etc.) is proposed be excavated or drec xcavated materials?	s or foundations where all excar to be removed from the site? dged, and plans to use, manage of	or dispose of them. Yes No
(Not including general site prepar materials will remain onsite) If Yes: i. What is the purpose of the excavii. How much material (including ro Volume (specify tons or cu Over what duration of time iii. Describe nature and characteristicity. Will there be onsite dewatering If yes, describe. v. What is the total area to be dreduvi. What is the maximum area to be vii. What would be the maximum deviii. Will the excavation require blass.	ration, grading or in ration or dredging? rock, earth, sedimentable yards): entering: rics of materials to or processing of entering or excavated? entering:	nstallation of utilitie ts, etc.) is proposed be excavated or drec xcavated materials?	s or foundations where all excar to be removed from the site? dged, and plans to use, manage of	or dispose of them. Yes No
(Not including general site prepar materials will remain onsite) If Yes: i. What is the purpose of the excavii. How much material (including ro Volume (specify tons or cu Over what duration of time iii. Describe nature and characteristici. iv. Will there be onsite dewatering If yes, describe. v. What is the total area to be dredivi. What is the maximum area to be vii. What would be the maximum deviii. Will the excavation require blas ix. Summarize site reclamation goal	ration, grading or in ration or dredging? rock, earth, sedimentable yards): energy of exercises to or processing of energy or excavated? energy or excavated? energy or excavation of excavation string? s and plan:	nstallation of utilitie ts, etc.) is proposed be excavated or drec xcavated materials? e time? or dredging?	to be removed from the site? Iged, and plans to use, manage of acres acres feet	or dispose of them. Yes No Yes No
(Not including general site prepar materials will remain onsite) If Yes: i. What is the purpose of the excavii. How much material (including rown of the excaviii. How much material (including rown of the excaviii. Describe nature and characteristic iv. Will there be onsite dewatering If yes, describe. v. What is the total area to be dredivi. What is the maximum area to be vii. What would be the maximum deviii. Will the excavation require blastix. Summarize site reclamation goal	ration, grading or in ration or dredging? rock, earth, sedimentable yards): endogeneral sedimentable yards): endogeneral sedimentable or processing of endogeneral sedimentable or processing of endogeneral sedimentable or processing of excavation sting? endogeneral sedimentable sedimentable or processing of endogeneral sedimentable sedimentab	ts, etc.) is proposed be excavated or drec xcavated materials? e time? or dredging?	s or foundations where all excar to be removed from the site? lged, and plans to use, manage of acres acres feet	or dispose of them. Yes No Yes No
(Not including general site prepar materials will remain onsite) If Yes: i. What is the purpose of the excavii. How much material (including rown of the excavii). How much material (including rown of the excavii). Over what duration of time iii. Describe nature and characteristic iv. Will there be onsite dewatering If yes, describe. v. What is the total area to be dreding iv. What is the maximum area to be vii. What would be the maximum deviii. Will the excavation require blastix. Summarize site reclamation goal into any existing wetland, waterty	ration, grading or in ration or dredging? rock, earth, sedimentable yards): endogeneral sedimentable yards): endogeneral sedimentable or processing of endogeneral sedimentable or processing of endogeneral sedimentable or processing of excavation sting? endogeneral sedimentable sedimentable or processing of endogeneral sedimentable sedimentab	ts, etc.) is proposed be excavated or drec xcavated materials? e time? or dredging?	s or foundations where all excar to be removed from the site? lged, and plans to use, manage of acres acres feet	or dispose of them. Yes No Yes No
(Not including general site prepar materials will remain onsite) If Yes: i. What is the purpose of the excavii. How much material (including rown of the excavii. How much material (including rown of the excavii. Over what duration of time iii. Describe nature and characteristic iv. Will there be onsite dewatering If yes, describe. v. What is the total area to be dredivi. What is the maximum area to be vii. What would be the maximum deviii. Will the excavation require blastix. Summarize site reclamation goal	ration, grading or in ration or dredging? rock, earth, sedimentable bic yards): endogerate or processing of endogerate or excavated? endogerate or excavated? endogerate or excavation of excavation sting? s and plan:	ts, etc.) is proposed be excavated or drec xcavated materials? e time? or dredging?	s or foundations where all excar to be removed from the site? lged, and plans to use, manage of acres acres feet ecrease in size of, or encroachme?	or dispose of them. ☐ Yes☐No ☐ Yes☐No ☐ Yes☐No ☐ Yes☐No

12-11

i. Describe how the proposed action would affect that waterbody or wetland, e.g. excavation, fill, placeme alteration of channels, banks and shorelines. Indicate extent of activities, alterations and additions in squ	ent of structures, or uare feet or acres.
i. Will the proposed action cause or result in disturbance to bottom sediments? If Yes, describe:	☐ Yes ☐No
Will the proposed action cause or result in the destruction or removal of aquatic vegetation? If Yes:	☐ Yes☐No
acres of aquatic vegetation proposed to be removed:	
expected acreage of aquatic vegetation remaining after project completion:	
purpose of proposed removal (e.g. beach clearing, invasive species control, boat access):	
proposed method of plant removal:	
if chemical/herbicide treatment will be used, specify product(s):	
Describe any proposed reclamation/mitigation following disturbance:	11 11 11 11 11 11 11 11 11 11 11 11 11
Will the proposed action use, or create a new demand for water?	☐Yes ZNo
′es:	
Total anticipated water usage/demand per day: gallons/day	
Will the proposed action obtain water from an existing public water supply?	☐ Yes ☐No
es:	
Name of district or service area:	
Does the existing public water supply have capacity to serve the proposal?	☐ Yes☐ No
Is the project site in the existing district?	☐ Yes☐ N
Is expansion of the district needed?	☐ Yes☐ N
Do existing lines serve the project site?	☐ Yes ☐ N
Will line extension within an existing district be necessary to supply the project? Yes:	☐Yes ☐No
Describe extensions or capacity expansions proposed to serve this project:	
Source(s) of supply for the district:	
Is a new water supply district or service area proposed to be formed to serve the project site? Yes:	☐ Yes☐No
Applicant/sponsor for new district:	
Date application submitted or anticipated:	
Proposed source(s) of supply for new district:	
. If a public water supply will not be used, describe plans to provide water supply for the project:	
If water supply will be from wells (public or private), what is the maximum pumping capacity:	gallons/minute.
Will the proposed action generate liquid wastes?	☐ Yes ZNo
Yes:	
Total anticipated liquid waste generation per day: gallons/day Nature of liquid wastes to be generated (e.g., sanitary wastewater, industrial; if combination, describe a	Il components and
approximate volumes or proportions of each):	sampanana ana
approximate retained of proportions of warry	
Will the proposed action use any existing public wastewater treatment facilities? If Yes:	☐Yes ☐No
 Name of wastewater treatment plant to be used: Name of district: 	
Does the existing wastewater treatment plant have capacity to serve the project?	☐ Yes ☐No
Is the project site in the existing district?	□Yes□No
Is expansion of the district needed?	□Yes□No

		17.18
•	Do existing sewer lines serve the project site?	□Yes□No
•	Will a line extension within an existing district be necessary to serve the project?	☐ Yes ☐ No
	If Yes:	
	Describe extensions or capacity expansions proposed to serve this project:	
iv. Wil If Y	l a new wastewater (sewage) treatment district be formed to serve the project site?	□Yes□No
•	Applicant/sponsor for new district:	
•	Date application submitted or anticipated:	
•	What is the receiving water for the wastewater discharge?	
v lf p rec	ublic facilities will not be used, describe plans to provide wastewater treatment for the project, including spec eiving water (name and classification if surface discharge or describe subsurface disposal plans):	ifying proposed
vi. Des	scribe any plans or designs to capture, recycle or reuse liquid waste:	
91-0		
sou	the proposed action disturb more than one acre and create stormwater runoff, either from new point rees (i.e. ditches, pipes, swales, curbs, gutters or other concentrated flows of stormwater) or non-point tree (i.e. sheet flow) during construction or post construction?	☐Yes ☑No
i. Ho	w much impervious surface will the project create in relation to total size of project parcel? Square feet or acres (impervious surface) Square feet or acres (parcel size)	
ii. De	scribe types of new point sources.	
iii. Wh	nere will the stormwater runoff be directed (i.e. on-site stormwater management facility/structures, adjacent p oundwater, on-site surface water or off-site surface waters)?	roperties,
•	If to surface waters, identify receiving water bodies or wetlands:	
iv. Do	Will stormwater runoff flow to adjacent properties? es the proposed plan minimize impervious surfaces, use pervious materials or collect and re-use stormwater?	☐ Yes☐ No ☐ Yes☐ No
com	es the proposed action include, or will it use on-site, one or more sources of air emissions, including fuel abustion, waste incineration, or other processes or operations? , identify:	☐Yes ☑No
<i>i</i> . M	obile sources during project operations (e.g., heavy equipment, fleet or delivery vehicles)	
ii. St	ationary sources during construction (e.g., power generation, structural heating, batch plant, crushers)	1900-73
iii. St	ationary sources during operations (e.g., process emissions, large boilers, electric generation)	14 14 14 14 14 14 14 14 14 14 14 14 14 1
or F	I any air emission sources named in D.2.f (above), require a NY State Air Registration, Air Facility Permit, ederal Clean Air Act Title IV or Title V Permit?	☐Yes ☑No
If Yes	ne project site located in an Air quality non-attainment area? (Area routinely or periodically fails to meet	□Yes□No
amt	pient air quality standards for all or some parts of the year)	
ı. In a	ddition to emissions as calculated in the application, the project will generate:	
•	Tons year (short tons) of Carbon Dioxide (CO ₂)	
•	Tons/year (short tons) of Nitrous Oxide (N2O)	
•	Tons/year (short tons) of Perfluorocarbons (PFCs)	
•	Tons/year (short tons) of Sulfur Hexafluoride (SF ₆) Tons/year (short tons) of Carbon Dioxide equivalent of Hydroflourocarbons (HFCs)	
•	Tons/year (short tons) of Carbon Dioxide equivalent of Hydrothodiocarbons (M Cs) Tons/year (short tons) of Hazardous Air Pollutants (HAPs)	
•	Tons/year (short tons) or mazardous Air Fondants (MAFs)	

	<u></u>	19:12
	(including, but not limited to, sewage treatment plants,	Yes No
landfills, composting facilities)?		
If Yes: i. Estimate methane generation in tons/year (metric):		1
ii. Describe any methane centure, control or eliminati	ion measures included in project design (e.g., combustion to go	enerate heat or
electricity, flaring):	on monage in project according (1.8.)	
ciccuriony, maining).	2 Aller 19 17 1 1 1 1 1 1 1 1 1 1 1 1 1 1 1 1 1	
i Will the proposed action recult in the release of air r	pollutants from open-air operations or processes, such as	☐Yes / No
quarry or landfill operations?	Miles and the second of the se	_
If Yes: Describe operations and nature of emissions (e	e.g., diesel exhaust, rock particulates dust):	Ì
Adapting the stage of the stage	100 t 100	
	assa in traffic above present levels or generate substantial	Yes No
new demand for transportation facilities or services	ease in traffic above present levels or generate substantial	LI resignitio
If Yes:	i	
i. When is the peak traffic expected (Check all that	apply): Morning Evening Weekend	i
☐ Randomly between hours of to		
ii. For commercial activities only, projected number	of truck trips/day and type (e.g., semi trailers and dump truck	s):
iii. Parking spaces: Existing	Proposed Net increase decrease	
iv. Does the proposed action include any shared use	parking?	□Yes□No
v. If the proposed action includes any modification	of existing roads, creation of new roads or change in existing	access, describe:
vi. Are public/private transportation service(s) or fac-	ilities available within 1/2 mile of the proposed site?	☐Yes☐No
vii Will the proposed action include access to public	transportation or accommodations for use of hybrid, electric	☐Yes☐No
or other alternative fueled vehicles?	rian or bicycle accommodations for connections to existing	☐Yes ☐ No
pedestrian or bicycle routes?	Half of bicycle accontinuous for confidences to externing	
pedesitian of dicycle routes.		
	rial projects only) generate new or additional demand	☐Yes ✓ No
for energy?		
If Yes: i. Estimate annual electricity demand during operation	on of the proposed action:	
t. Estimate annual electricity demand during operation	on of the proposed actions	
ii. Anticipated sources/suppliers of electricity for the	project (e.g., on-site combustion, on-site renewable, via grid/	local utility, or
other):	• • • •	
iii. Will the proposed action require a new, or an upgr	rade, to an existing substation?	☐Yes☐No
1. Hours of operation. Answer all items which apply.		
i. During Construction:	ii. During Operations:	
Monday - Friday:		
Saturday:		
Sunday:		
Holidays:	Tolidays.	.,,

	19.14
. Will the proposed action produce noise that will exceed existing ambient noise levels during construction,	☐ Yes ☑ No
operation, or both?	
yes:	
Provide details including sources, time of day and duration:	
Will the proposed action remove existing natural barriers that could act as a noise barrier or screen?	☐ Yes ☐ No
Describe:	
Will the proposed action have outdoor lighting?	☐ Yes ☑ No
f yes:	
Describe source(s), location(s), height of fixture(s), direction/aim, and proximity to nearest occupied structures	3 :
Will proposed action remove existing natural barriers that could act as a light barrier or screen?	□ Yes □ No
Describe:	
Does the proposed action have the potential to produce odors for more than one hour per day?	☐ Yes ☑ No
If Yes, describe possible sources, potential frequency and duration of odor emissions, and proximity to neares occupied structures:	
Will the proposed action include any bulk storage of petroleum (combined capacity of over 1,100 gallons) or chemical products 185 gallons in above ground storage or any amount in underground storage?	☐ Yes ☑ No
Yes:	
i. Product(s) to be stored i. Volume(s) per unit time (e.g., month, year)	
i. Volume(s) per unit time (e.g., month, year) i. Generally, describe the proposed storage facilities:	
. Contractly, accounts in proposed distance in the contract in	
Will the proposed action (commercial, industrial and recreational projects only) use pesticides (i.e., herbicides, insecticides) during construction or operation?	, Yes No
Yes: i. Describe proposed treatment(s):	
7. Describe proposed treatment(s).	
ii. Will the proposed action use Integrated Pest Management Practices?	Yes No
Will the proposed action (commercial or industrial projects only) involve or require the management or dispose of solid waste (excluding hazardous materials)?	at [res wino
Yes: i. Describe any solid waste(s) to be generated during construction or operation of the facility:	
Construction: tons per (unit of time)	
• Operation : tons per (unit of time)	
i. Describe any proposals for on-site minimization, recycling or reuse of materials to avoid disposal as solid wa	aste:
Construction:	
Operation:	
i. Proposed disposal methods/facilities for solid waste generated on-site:	
Construction:	
• Operation:	
abatamata.	

			1941)	
s. Does the proposed action include construction or modi	fication of a solid waste ma	nagement facility?	Yes No	
 i. Type of management or handling of waste proposed other disposal activities): 	for the site (e.g., recycling o	or transfer station, composting	, landfill, or	
ii. Anticipated rate of disposal processing: Tons month, if transfer or other non-o	combustion/thermal treatme	nt, or		
Tons/hour, if combustion or thermal treatment				
iii. If landfill, anticipated site life: t. Will the proposed action at the site involve the commer	years	storage or disposal of hezerde	us Ves ZNo	
t. Will the proposed action at the site involve the commer waste?	ciai generation, treatment, s	Storage, or disposal of mazardo	103 [] 1 03 [] 140	
If Yes: i. Name(s) of all hazardous wastes or constituents to be	gangested handled or many	ared at facility:		
7. Name(s) of all nazardous wastes of constituents to be	generated, nationed or many	aged at facility		
ii. Generally describe processes or activities involving h	azardous wastes or constitu	ients:		
iii. Specify amount to be handled or generated to	ons/month			
iv. Describe any proposals for on-site minimization, rec	yeling or reuse of hazardou	s constituents:	165**	
	land and district the state of	113. 0	☐Yes ☐ No	
v. Will any hazardous wastes be disposed at an existing If Yes: provide name and location of facility:	offsite hazardous waste fac	cuity?	□ te2□140	
If No: describe proposed management of any hazardous	wastes which will not be se	nt to a hazardous waste facility	y:	
E. Site and Setting of Proposed Action				
E.1. Land uses on and surrounding the project site				
a. Existing land uses.				
i. Check all uses that occur on, adjoining and near the Urban Industrial Commercial Resid	project site lential (suburban) 🔲 Rui	ral (non-farm)		
	(specify): Recreational Park	and Linear Trail		
ii. If mix of uses, generally describe:				
b. Land uses and covertypes on the project site.				
Land use or Covertype	Current Acreage	Acreage After Project Completion	Change (Acres +/-)	
Roads, buildings, and other paved or impervious				
surfaces		46	0	
Forested Meadows, grasslands or brushlands (non-	15	15		
agricultural, including abandoned agricultural)	15	15	0	
Agricultural (includes active orchards, field, greenhouse etc.)				
Surface water features				
(lakes, ponds, streams, rivers, etc.)				
Wetlands (freshwater or tidal)				
Non-vegetated (bare rock, earth or fill)				
Other Describe:				
Describer				

	19.16
Is the project site presently used by members of the community for public recreation?	□Yes☑No
i. If Yes: explain:	DVZN-
Are there any facilities serving children, the elderly, people with disabilities (e.g., schools, hospitals, licensed	☐ Yes ✓ No
day care centers, or group homes) within 1500 feet of the project site? Yes,	
i. Identify Facilities:	
. Identity I actinics.	
Does the project site contain an existing dam?	Yes No
Yes.	
i. Dimensions of the dam and impoundment:	
Dam height:	
Dam length: feet	
Surface area: acres	
Volume impounded: gallons OR acre-feet	
i. Dam's existing hazard classification:	
ii. Provide date and summarize results of last inspection:	
Has the project site ever been used as a municipal, commercial or industrial solid waste management facility,	☐ Yes ☑ No
or does the project site adjoin property which is now, or was at one time, used as a solid waste management fa	
Yes:	-
. Has the facility been formally closed?	☐ Yes☐ No
If yes, cite sources/documentation:	
i. Describe the location of the project site relative to the boundaries of the solid waste management facility:	
Agreement of the control of the cont	
4889-2-1-1	
ii. Describe any development constraints due to the prior solid waste activities:	
ii. Describe any development constraints due to the prior solid waste activities:	
Have hazardous wastes been generated, treated and/or disposed of at the site, or does the project site adjoin	☐ Yes ☑ No
Have hazardous wastes been generated, treated and/or disposed of at the site, or does the project site adjoin property which is now or was at one time used to commercially treat, store and/or dispose of hazardous waste? Yes:	•
Have hazardous wastes been generated, treated and/or disposed of at the site, or does the project site adjoin property which is now or was at one time used to commercially treat, store and/or dispose of hazardous waste? Yes:	•
Have hazardous wastes been generated, treated and/or disposed of at the site, or does the project site adjoin property which is now or was at one time used to commercially treat, store and/or dispose of hazardous waste? Yes:	•
Have hazardous wastes been generated, treated and/or disposed of at the site, or does the project site adjoin property which is now or was at one time used to commercially treat, store and/or dispose of hazardous waste? Yes: Describe waste(s) handled and waste management activities, including approximate time when activities occur	•
Have hazardous wastes been generated, treated and/or disposed of at the site, or does the project site adjoin property which is now or was at one time used to commercially treat, store and/or dispose of hazardous waste? Yes: Describe waste(s) handled and waste management activities, including approximate time when activities occur. Potential contamination history. Has there been a reported spill at the proposed project site, or have any	nred:
Have hazardous wastes been generated, treated and/or disposed of at the site, or does the project site adjoin property which is now or was at one time used to commercially treat, store and/or dispose of hazardous waste? Yes: Describe waste(s) handled and waste management activities, including approximate time when activities occur. Potential contamination history. Has there been a reported spill at the proposed project site, or have any remedial actions been conducted at or adjacent to the proposed site?	orred: □Yes☑ No
Have hazardous wastes been generated, treated and/or disposed of at the site, or does the project site adjoin property which is now or was at one time used to commercially treat, store and/or dispose of hazardous waste? Yes: Describe waste(s) handled and waste management activities, including approximate time when activities occur. Potential contamination history. Has there been a reported spill at the proposed project site, or have any remedial actions been conducted at or adjacent to the proposed site? Yes: i. Is any portion of the site listed on the NYSDEC Spills Incidents database or Environmental Site	nred:
Have hazardous wastes been generated, treated and/or disposed of at the site, or does the project site adjoin property which is now or was at one time used to commercially treat, store and/or dispose of hazardous waste? Yes: Describe waste(s) handled and waste management activities, including approximate time when activities occur. Potential contamination history. Has there been a reported spill at the proposed project site, or have any remedial actions been conducted at or adjacent to the proposed site? Yes: Is any portion of the site listed on the NYSDEC Spills Incidents database or Environmental Site Remediation database? Check all that apply:	Yes No
Have hazardous wastes been generated, treated and/or disposed of at the site, or does the project site adjoin property which is now or was at one time used to commercially treat, store and/or dispose of hazardous waste? Yes: Describe waste(s) handled and waste management activities, including approximate time when activities occurred activities occurred actions been conducted at or adjacent to the proposed site? Yes: Is any portion of the site listed on the NYSDEC Spills Incidents database or Environmental Site Remediation database? Check all that apply: Yes – Spills Incidents database Provide DEC ID number(s):	Yes☑No
Have hazardous wastes been generated, treated and/or disposed of at the site, or does the project site adjoin property which is now or was at one time used to commercially treat, store and/or dispose of hazardous waste? Yes: Describe waste(s) handled and waste management activities, including approximate time when activities occur. Potential contamination history. Has there been a reported spill at the proposed project site, or have any remedial actions been conducted at or adjacent to the proposed site? Yes: Is any portion of the site listed on the NYSDEC Spills Incidents database or Environmental Site Remediation database? Check all that apply:	Yes☑No
Have hazardous wastes been generated, treated and/or disposed of at the site, or does the project site adjoin property which is now or was at one time used to commercially treat, store and/or dispose of hazardous waste? Yes: Describe waste(s) handled and waste management activities, including approximate time when activities occur. Potential contamination history. Has there been a reported spill at the proposed project site, or have any remedial actions been conducted at or adjacent to the proposed site? Yes: i. Is any portion of the site listed on the NYSDEC Spills Incidents database or Environmental Site Remediation database? Check all that apply: Yes - Spills Incidents database Provide DEC ID number(s): Neither database	Yes☑No
Have hazardous wastes been generated, treated and/or disposed of at the site, or does the project site adjoin property which is now or was at one time used to commercially treat, store and/or dispose of hazardous waste? Yes: Describe waste(s) handled and waste management activities, including approximate time when activities occur remedial actions been conducted at or adjacent to the proposed site? Yes: Is any portion of the site listed on the NYSDEC Spills Incidents database or Environmental Site Remediation database? Check all that apply: Yes - Spills Incidents database Provide DEC ID number(s): Neither database Provide DEC ID number(s):	Yes☑No
Have hazardous wastes been generated, treated and/or disposed of at the site, or does the project site adjoin property which is now or was at one time used to commercially treat, store and/or dispose of hazardous waste? Yes: Describe waste(s) handled and waste management activities, including approximate time when activities occur. Potential contamination history. Has there been a reported spill at the proposed project site, or have any remedial actions been conducted at or adjacent to the proposed site? Yes: i. Is any portion of the site listed on the NYSDEC Spills Incidents database or Environmental Site Remediation database? Check all that apply: Yes - Spills Incidents database Yes - Environmental Site Remediation database Neither database If site has been subject of RCRA corrective activities, describe control measures:	Yes☑No
Have hazardous wastes been generated, treated and/or disposed of at the site, or does the project site adjoin property which is now or was at one time used to commercially treat, store and/or dispose of hazardous waste? Yes: Describe waste(s) handled and waste management activities, including approximate time when activities occur. Potential contamination history. Has there been a reported spill at the proposed project site, or have any remedial actions been conducted at or adjacent to the proposed site? Yes: It is any portion of the site listed on the NYSDEC Spills Incidents database or Environmental Site Remediation database? Check all that apply: Yes - Spills Incidents database Provide DEC ID number(s): Yes - Environmental Site Remediation database Provide DEC ID number(s):	Yes No

		12.17
v. Is the project site subject to an institutional contro	l limiting property uses?	☐ Yes☐No
If yes, DEC site ID number:	tor makely 10 to 4 - 1 - 1 - 1 - 1 - 1 - 1 - 1 - 1 - 1 -	
 Describe the type of institutional control (e.g.) 	g., deed restriction or easement):	
Describe any use limitations:		
 Describe any engineering controls: Will the project affect the institutional or en 	gineering controls in place?	☐Yes☐No
Explain:	Buttering controls in passes	
E.2. Natural Resources On or Near Project Site		
a. What is the average depth to bedrock on the project	t site? greater than 30 feet	
b. Are there bedrock outcroppings on the project site?	?	Yes No
If Yes, what proportion of the site is comprised of bed	drock outcroppings? 0%	
c. Predominant soil type(s) present on project site:	Aluvial deposits sand w/CI & Silt 80 9	6
o. Prodominant oon type(s) protont on projection	Clay with some sand 20 °	•
		0
d. What is the average depth to the water table on the	project site? Average: >10 feet	
e. Drainage status of project site soils: Well Draine	ed: % of site	
	Well Drained: % of site	
Poorly Drai	ned % of site	
f. Approximate proportion of proposed action site wil	th slopes: 0-10%; % of site	
••	10-15% % of site	
	15% or greater: % of site	
g. Are there any unique geologic features on the proje	ect site?	Yes No
If Yes, describe:		
Support for the state of the st	the state of the s	
h. Surface water features.		
i. Does any portion of the project site contain wetlan	nds or other waterbodies (including streams, rivers,	✓ Yes No
ponds or lakes)? ii. Do any wetlands or other waterbodies adjoin the p	project site?	✓ Yes No
If Yes to either i or ii, continue. If No, skip to E.2.i.	noject site:	
iii. Are any of the wetlands or waterbodies within or	adjoining the project site regulated by any federal.	✓ Yes No
state or local agency?	aujoning the project beet regarded	
iv. For each identified regulated wetland and waterb	ody on the project site, provide the following information:	
Streams: Name	Classification	
Lakes or Ponds: Name	Classification Approximate Size	
Wetlands: Name Wetland No. (if regulated by DEC)	Approximate Size	
v. Are any of the above water bodies listed in the mo	ost recent compilation of NYS water quality-impaired	Yes No
waterbodies?		_
If yes, name of impaired water body/bodies and basis	s for listing as impaired:	and the first
The state of the s		
i. Is the project site in a designated Floodway?		✓ Yes No
j. Is the project site in the 100-year Floodplain?		✓ Yes N o
k. Is the project site in the 500-year Floodplain?		✓ Yes No
I. Is the project site located over, or immediately adjound	pining, a primary, principal or sole source aquifer?	Yes No
If Yes:		
i. Name of aquifer:		

		1918
m. Identify the predominant wildlife species that occupy or use the p	roject site:	
deer skunk		
n. Does the project site contain a designated significant natural comm	nunity?	Yes ZNo
If Yes:		
i Describe the habitat/community (composition, function, and basis	s for designation):	
ii. Source(s) of description or evaluation:	is a cut of	mysellinen valene kien insenen il. 1997 korantai salene vali 1997 (r. 1949). 1994 (r. 1949). 1
iii. Extent of community/habitat:	# 0 # 0 P	
Currently: Following completion of project as proposed:	acres	
Gain or loss (indicate + or -):	acres	
,	N. J. C. I. J. S. NIVC	☐ Yes ✓ No
 Does project site contain any species of plant or animal that is liste endangered or threatened, or does it contain any areas identified as 	ed by the rederal government or NYS as	
	matrial for all challegered of uncalched spe-	0103.
If Yes i Species and listing (endangered or threatened):		
bpecies and fishing (change of integration)		
A CONTRACTOR OF THE CONTRACTOR		110000000
p. Does the project site contain any species of plant or animal that is special concern?	listed by NYS as rare, or as a species of	☐ Yes ✓ No
If Yes:		
i Species and listing		
	Variable Control of the Control of t	
q. Is the project site or adjoining area currently used for hunting, trap	pring, fishing or shell fishing?	☐Yes Z No
If yes, give a brief description of how the proposed action may affect	that use:	
E.3. Designated Public Resources On or Near Project Site	1. 1.1	- Vac (A)
a. Is the project site, or any portion of it, located in a designated agric Agriculture and Markets Law, Article 25-AA, Section 303 and 30	cultural district certified pursuant to	☐Yes Z No
If Yes, provide county plus district name/number:	rt:	
b. Are agricultural lands consisting of highly productive soils present	1?	☐Yes Z No
i. If Yes: acreage(s) on project site?		
ii. Source(s) of soil rating(s):		
c. Does the project site contain all or part of, or is it substantially con	ntiguous to, a registered National	☐Yes Z No
Natural Landmark?		
If Yes: /. Nature of the natural landmark: Biological Community	Geological Feature	
7. Pature of the natural landmark. — Diological Community	- Geological Louisia	

✓ Yes No

ii. Provide brief description of landmark, including values behind designation and approximate size extent:

d. Is the project site located in or does it adjoin a state listed Critical Environmental Area?

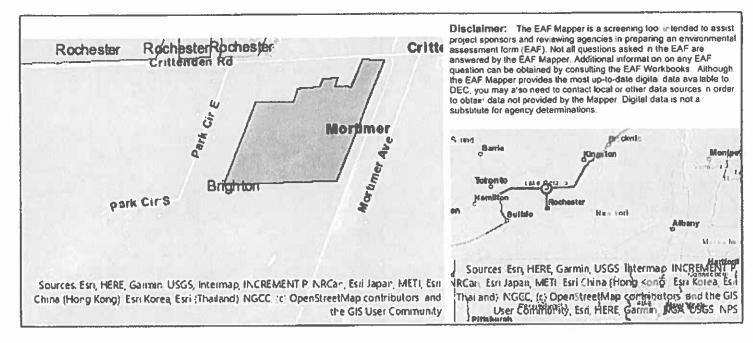
iii. Designating agency and date: Agency: Rochester, City of, Date: 3-14-86

i. CEA name: Not named

ii. Basis for designation: Environmentally sensitive

If Yes:

		13.19
e. Does the project site contain, or is it substantially contiguous to, a bu which is listed on the National or State Register of Historic Places, o Office of Parks, Recreation and Historic Preservation to be eligible for	r that has been determined by the Commission	Yes No oner of the NYS aces?
If Yes: i. Nature of historic/archaeological resource: Archaeological Site ii. Name:	Historic Building or District	d and the angelian profile
iii. Brief description of attributes on which listing is based:		The second secon
f. Is the project site, or any portion of it, located in or adjacent to an are archaeological sites on the NY State Historic Preservation Office (SI	ea designated as sensitive for IPO) archaeological site inventory?	☑ Yes No
g. Have additional archaeological or historic site(s) or resources been in If Yes:	dentified on the project site?	☐ Yes ☑ No
i. Describe possible resource(s): ii. Basis for identification:	de-department manufacturing and material is the second of	-/
h. Is the project site within fives miles of any officially designated and scenic or aesthetic resource? If Yes: i. Identify resource:	publicly accessible federal, state, or local	☐Yes Ø No
ii. Nature of, or basis for, designation (e.g., established highway overletc.):	look, state or local park, state historic trail or	scenic byway,
iii. Distance between project and resource:	miles	
i. Is the project site located within a designated river corridor under the Program 6 NYCRR 666? If Yes: Output Description:	e Wild, Scenic and Recreational Rivers	Yes No
i. Identify the name of the river and its designation: ii. Is the activity consistent with development restrictions contained in	n 6NYCRR Part 666?	☐ Yes ☐No
F. Additional Information Attach any additional information which may be needed to clarify you If you have identified any adverse impacts which could be associated measures which you propose to avoid or minimize them.		npacts plus any
G. Verification I certify that the information provided is true to the best of my know.	ledge.	
Applicant/Sponsor Name Patrick T. Gooch	Date 2023.07 21	
Signature	Title Senior Planner	



B.i.i [Coastal or Waterfront Area]	No
B.i.ii [Local Waterfront Revitalization Area]	No
C.2.b. [Special Planning District]	Yes - Digital mapping data are not available for all Special Planning Districts Refer to EAF Workbook.
C.2.b. [Special Planning District - Name]	NYS Heritage Areas:West Erie Canal Corridor
E.1.h [DEC Spills or Remediation Site - Potential Contamination History]	Digital mapping data are not available or are incomplete. Refer to EAF Workbook.
E.1.h.i [DEC Spills or Remediation Site - Listed]	Digital mapping data are not available or are incomplete. Refer to EAF Workbook.
E.1.h.i [DEC Spills or Remediation Site - Environmental Site Remediation Database]	Digital mapping data are not available or are incomplete. Refer to EAF Workbook.
E.1.h.iii [Within 2,000' of DEC Remediation Site]	No
E.2.g [Unique Geologic Features]	No
E.2.h.i [Surface Water Features]	Yes
E.2.h.ii [Surface Water Features]	Yes
E.2.h.iii [Surface Water Features]	Yes - Digital mapping information on local and federal wetlands and waterbodies is known to be incomplete. Refer to EAF Workbook.
E.2.h.iv [Surface Water Features - Wetlands Name]	Federal Waters
E.2.h.v [Impaired Water Bodies]	No
E.2.i. [Floodway]	Yes
E.2.j. [100 Year Floodplain]	Yes
E.2.k. [500 Year Floodplain]	Yes
E.2.I. [Aquifers]	No
E.2.n. [Natural Communities]	No

E. Z.O. [Enidangorou or introduction opedios]	16.6/
E.2,p. [Rare Plants or Animals]	No
E.3.a. [Agricultural District]	No
E.3.c. [National Natural Landmark]	No
E.3.d (Critical Environmental Area)	Yes
E.3.d [Critical Environmental Area - Name]	Not named
E.3.d.ii [Critical Environmental Area - Reason]	Environmentally sensitive
E.3.d.iii [Critical Environmental Area - Date and Agency]	Agency:Rochester, City of, Date:3-14-86
E.3.e. [National or State Register of Historic Places or State Eligible Sites]	Digital mapping data are not available or are incomplete. Refer to EAF Workbook.
E.3.f. [Archeological Sites]	Yes
E.3.i. [Designated River Corridor]	No

Full Environmental Assessment Form Part 2 - Identification of Potential Project Impacts

Agency Use Only [If applicable]
Project: Crittenden Road Propuny Sale
Date: 07/11/2023

Part 2 is to be completed by the lead agency. Part 2 is designed to help the lead agency inventory all potential resources that could be affected by a proposed project or action. We recognize that the lead agency's reviewer(s) will not necessarily be environmental professionals. So, the questions are designed to walk a reviewer through the assessment process by providing a series of questions that can be answered using the information found in Part 1. To further assist the lead agency in completing Part 2, the form identifies the most relevant questions in Part 1 that will provide the information needed to answer the Part 2 question. When Part 2 is completed, the lead agency will have identified the relevant environmental areas that may be impacted by the proposed activity.

If the lead agency is a state agency and the action is in any Coastal Area, complete the Coastal Assessment Form before proceeding with this assessment.

Tips for completing Part 2:

- Review all of the information provided in Part 1.
- Review any application, maps, supporting materials and the Full EAF Workbook.
- Answer each of the 18 questions in Part 2.
- If you answer "Yes" to a numbered question, please complete all the questions that follow in that section.
- If you answer "No" to a numbered question, move on to the next numbered question.
- Check appropriate column to indicate the anticipated size of the impact.
- Proposed projects that would exceed a numeric threshold contained in a question should result in the reviewing agency checking the box "Moderate to large impact may occur."
- The reviewer is not expected to be an expert in environmental analysis.
- If you are not sure or undecided about the size of an impact, it may help to review the sub-questions for the general question and consult the workbook.
- When answering a question consider all components of the proposed activity, that is, the "whole action".
- Consider the possibility for long-term and cumulative impacts as well as direct impacts.
- Answer the question in a reasonable manner considering the scale and context of the project.

1. Impact on Land Proposed action may involve construction on, or physical alteration of, the land surface of the proposed site. (See Part 1. D.1) If "Yes", answer questions a - j. If "No", move on to Section 2.	(See Part 1. D.1)		□YES	
	Relevant Part I Question(s)	No, or small impact may occur	Moderate to large impact may occur	
a. The proposed action may involve construction on land where depth to water table is less than 3 feet.	E2d	U	О	
b. The proposed action may involve construction on slopes of 15% or greater.	E2f	D	0	
c. The proposed action may involve construction on land where bedrock is exposed, or generally within 5 feet of existing ground surface.	E2a	u	0	
d. The proposed action may involve the excavation and removal of more than 1,000 tons of natural material.	D2a	П	D	
 The proposed action may involve construction that continues for more than one year or in multiple phases. 	Dle		O .	
f. The proposed action may result in increased erosion, whether from physical disturbance or vegetation removal (including from treatment by herbicides).	D2e, D2q	О	u	
g. The proposed action is, or may be, located within a Coastal Erosion hazard area.	Bli	0	0	
h. Other impacts:		Ö	0	

		1	0.07
2. Impact on Geological Features The proposed action may result in the modification or destruction of, or inhibit access to, any unique or unusual land forms on the site (e.g., cliffs, dunes, minerals, fossils, caves). (See Part 1. E.2.g) If "Yes", answer questions a - c. If "No", move on to Section 3.	1 🛮 NO		YES
	Relevant Part I Question(s)	No, or small impact may occur	Moderate to large impact may occur
a. Identify the specific land form(s) attached:	E2g	ű	Ü
b. The proposed action may affect or is adjacent to a geological feature listed as a registered National Natural Landmark. Specific feature:	E3c		u
c. Other impacts:		G:	0
3. Impacts on Surface Water The proposed action may affect one or more wetlands or other surface water bodies (e.g., streams, rivers, ponds or lakes). (See Part 1. D.2, E.2.h) If "Yes", answer questions a - l. If "No", move on to Section 4.	∠ NO		YES
	Relevant Part I Question(s)	No, or small impact may occur	Moderate to large impact may occur
a. The proposed action may create a new water body.	D2b, D1h		0
b. The proposed action may result in an increase or decrease of over 10% or more than a 10 acre increase or decrease in the surface area of any body of water.	D2b	Đ	D
c. The proposed action may involve dredging more than 100 cubic yards of material from a wetland or water body.	D2a	0	
d. The proposed action may involve construction within or adjoining a freshwater or tidal wetland, or in the bed or banks of any other water body.	E2h	0	В
e. The proposed action may create turbidity in a waterbody, either from upland erosion, runoff or by disturbing bottom sediments.	D2a, D2h		
f. The proposed action may include construction of one or more intake(s) for withdrawal of water from surface water.	D2c	D	0
g. The proposed action may include construction of one or more outfall(s) for discharge of wastewater to surface water(s).	D2d	0	0
h. The proposed action may cause soil erosion, or otherwise create a source of stormwater discharge that may lead to siltation or other degradation of receiving water bodies.	D2e	O	0
i. The proposed action may affect the water quality of any water bodies within or downstream of the site of the proposed action.	E2h	n	
j. The proposed action may involve the application of pesticides or herbicides in or around any water body.	D2q, E2h		0
k. The proposed action may require the construction of new, or expansion of existing, wastewater treatment facilities.	D1a, D2d	o	0

			13.34
1. Other impacts:		a	
4. Impact on groundwater The proposed action may result in new or additional use of ground water, or may have the potential to introduce contaminants to ground water or an aquife (See Part 1. D.2.a, D.2.c, D.2.d, D.2.p, D.2.q, D.2.t) If "Yes", answer questions a - h. If "No", move on to Section 5.	✓NO er.		YES
	Relevant Part I Question(s)	No, or small impact may occur	Moderate to large impact may occur
a. The proposed action may require new water supply wells, or create additional demand on supplies from existing water supply wells.	D2c	۵	D
b. Water supply demand from the proposed action may exceed safe and sustainable withdrawal capacity rate of the local supply or aquifer. Cite Source:	D2c	O	a
c. The proposed action may allow or result in residential uses in areas without water and sewer services.	D1a, D2c	0	
d. The proposed action may include or require wastewater discharged to groundwater.	D2d, E2l	<u> </u>	0
e. The proposed action may result in the construction of water supply wells in locations where groundwater is, or is suspected to be, contaminated.	D2c, E1f, E1g, E1h	a	0
f. The proposed action may require the bulk storage of petroleum or chemical products over ground water or an aquifer.	D2p, E2l	0	G
g. The proposed action may involve the commercial application of pesticides within 100 feet of potable drinking water or irrigation sources.	E2h, D2q, E2l, D2c	a	O
h. Other impacts:		O	0
5. Impact on Flooding The proposed action may result in development on lands subject to flooding. (See Part 1. E.2) If "Yes", answer questions a - g. If "No", move on to Section 6.	✓ NO		YES
	Relevant Part 1 Question(s)	No, or small impact may occur	Moderate to large impact may occur
a. The proposed action may result in development in a designated floodway.	E2i	0	a
b. The proposed action may result in development within a 100 year floodplain.	E2j	0	0
c. The proposed action may result in development within a 500 year floodplain.	E2k	a	0
d. The proposed action may result in, or require, modification of existing drainage patterns.	D2b, D2e	o	а
e. The proposed action may change flood water flows that contribute to flooding.	D2b, E2i, E2j, E2k	0	0

Ele

f. If there is a dam located on the site of the proposed action, is the dam in need of repair, or upgrade?

			19.05
g. Other impacts:		0	
6. Impacts on Air The proposed action may include a state regulated air emission source. (See Part 1. D.2.f., D.2.h, D.2.g) If "Yes", answer questions a - f. If "No", move on to Section 7.	ØNO		YES
	Relevant Part I Question(s)	No, or small impact may occur	Moderate to large impact may occur
 a. If the proposed action requires federal or state air emission permits, the action may also emit one or more greenhouse gases at or above the following levels: i. More than 1000 tons/year of carbon dioxide (CO₂) ii. More than 3.5 tons/year of nitrous oxide (N₂O) iii. More than 1000 tons/year of carbon equivalent of perfluorocarbons (PFCs) iv. More than .045 tons/year of sulfur hexafluoride (SF₆) v. More than 1000 tons/year of carbon dioxide equivalent of hydrochloroflourocarbons (HFCs) emissions vi. 43 tons/year or more of methane 	D2g D2g D2g D2g D2g D2g	ە مەمەم	
b. The proposed action may generate 10 tons/year or more of any one designated hazardous air pollutant, or 25 tons/year or more of any combination of such hazardous air pollutants.	D2g		
c. The proposed action may require a state air registration, or may produce an emissions rate of total contaminants that may exceed 5 lbs. per hour, or may include a heat source capable of producing more than 10 million BTU's per hour.	D2f, D2g	0	0
d. The proposed action may reach 50% of any of the thresholds in "a" through "c", above.	D2g	0	0
e. The proposed action may result in the combustion or thermal treatment of more than 1 ton of refuse per hour.	D2s	0	0
f. Other impacts:		а	0
7. Impact on Plants and Animals The proposed action may result in a loss of flora or fauna. (See Part 1. E.2. r If "Yes", answer questions a - j. If "No", move on to Section 8.	mq.)	NO	✓ YES
	Relevant Part I Question(s)	No, or small impact may occur	Moderate to large impact may occur
a. The proposed action may cause reduction in population or loss of individuals of any threatened or endangered species, as listed by New York State or the Federal government, that use the site, or are found on, over, or near the site.	E2o	Ø	
b. The proposed action may result in a reduction or degradation of any habitat used by any rare, threatened or endangered species, as listed by New York State or the federal government.	E2o	Ø	
c. The proposed action may cause reduction in population, or loss of individuals, of any species of special concern or conservation need, as listed by New York State or the Federal government, that use the site, or are found on, over, or near the site.	E2p	Ø	
d. The proposed action may result in a reduction or degradation of any habitat used by any species of special concern and conservation need, as listed by New York State or the Federal government.	E2p	Z	

			12.26
e. The proposed action may diminish the capacity of a registered National Natural Landmark to support the biological community it was established to protect.	E3c	Ø	
f. The proposed action may result in the removal of, or ground disturbance in, any portion of a designated significant natural community. Source:	E2n	12 1	
g. The proposed action may substantially interfere with nesting/breeding, foraging, or over-wintering habitat for the predominant species that occupy or use the project site.	E2m	1 7	
h. The proposed action requires the conversion of more than 10 acres of forest, grassland or any other regionally or locally important habitat. Habitat type & information source:	Elb	Ø	
i. Proposed action (commercial, industrial or recreational projects, only) involves use of herbicides or pesticides.	D2q	Ø	
j. Other impacts:		Ø	
	<u></u>		
8. Impact on Agricultural Resources The proposed action may impact agricultural resources. (See Part 1. E.3.a. a	and b.)	√ NO	□ YES
	•		
If "Yes", answer questions a - h. If "No", move on to Section 9.	Relevant Part 1 Question(s)	No, or small impact may occur	Moderate to large impact may
	Relevant Part I	No, or small impact	Moderate to large impact may
If "Yes", answer questions a - h. If "No", move on to Section 9. a. The proposed action may impact soil classified within soil group 1 through 4 of the	Relevant Part 1 Question(s)	No, or small impact may occur	Moderate to large impact may occur
a. The proposed action may impact soil classified within soil group 1 through 4 of the NYS Land Classification System. b. The proposed action may sever, cross or otherwise limit access to agricultural land	Relevant Part 1 Question(s) E2c, E3b	No, or small impact may occur	Moderate to large impact may occur
 a. The proposed action may impact soil classified within soil group 1 through 4 of the NYS Land Classification System. b. The proposed action may sever, cross or otherwise limit access to agricultural land (includes cropland, hayfields, pasture, vineyard, orchard, etc). c. The proposed action may result in the excavation or compaction of the soil profile of 	Relevant Part 1 Question(s) E2c, E3b E1a, Elb	No, or small impact may occur	Moderate to large impact may occur
 a. The proposed action may impact soil classified within soil group 1 through 4 of the NYS Land Classification System. b. The proposed action may sever, cross or otherwise limit access to agricultural land (includes cropland, hayfields, pasture, vineyard, orchard, etc). c. The proposed action may result in the excavation or compaction of the soil profile of active agricultural land. d. The proposed action may irreversibly convert agricultural land to non agricultural uses, either more than 2.5 acres if located in an Agricultural District, or more than 10 	Relevant Part 1 Question(s) E2c, E3b E1a, Elb	No, or small impact may occur	Moderate to large impact may occur
 a. The proposed action may impact soil classified within soil group 1 through 4 of the NYS Land Classification System. b. The proposed action may sever, cross or otherwise limit access to agricultural land (includes cropland, hayfields, pasture, vineyard, orchard, etc). c. The proposed action may result in the excavation or compaction of the soil profile of active agricultural land. d. The proposed action may irreversibly convert agricultural land to non agricultural uses, either more than 2.5 acres if located in an Agricultural District, or more than 10 acres if not within an Agricultural District. e. The proposed action may disrupt or prevent installation of an agricultural land 	Relevant Part 1 Question(s) E2c, E3b E1a, Elb E3b E1b, E3a	No, or small impact may occur	Moderate to large impact may occur

h. Other impacts:

9. Impact on Aesthetic Resources The land use of the proposed action are obviously different from, or are in sharp contrast to, current land use patterns between the proposed project and a scenic or aesthetic resource. (Part 1. E.1.a, E.1.b, E.3.h.) If "Yes", answer questions a - g. If "No", go to Section 10.	∠ nc		YES
	Relevant Part I Question(s)	No, or small impact may occur	Moderate to large impact may occur
a. Proposed action may be visible from any officially designated federal, state, or local scenic or aesthetic resource.	E3h	Ð	
b. The proposed action may result in the obstruction, elimination or significant screening of one or more officially designated scenic views.	E3h, C2b	0	0
c. The proposed action may be visible from publicly accessible vantage points; i. Seasonally (e.g., screened by summer foliage, but visible during other seasons) ii. Year round	E3h	<u>o</u>	0
d. The situation or activity in which viewers are engaged while viewing the proposed action is:	E3h		
i. Routine travel by residents, including travel to and from work	E2q,		0
ii. Recreational or tourism based activities	Elc	0	0
e. The proposed action may cause a diminishment of the public enjoyment and appreciation of the designated aesthetic resource.	E3h	0	0
f. There are similar projects visible within the following distance of the proposed project: 0-1/2 mile '/-3 mile 3-5 mile 5+ mile	Dia, Eia, Dif, Dig	0	а
g. Other impacts:		o	
10. Impact on Historic and Archeological Resources The proposed action may occur in or adjacent to a historic or archaeological resource. (Part 1. E.3.e, f. and g.) If "Yes", answer questions a - e. If "No", go to Section 11.	√ Ne	o [YES
	Relevant Part I Question(s)	No, or small impact may occur	Moderate to large impact may
a. The proposed action may occur wholly or partially within, or substantially contiguous to, any buildings, archaeological site or district which is listed on the National or State Register of Historical Places, or that has been determined by the Commissioner of the NYS Office of Parks, Recreation and Historic Preservation to be eligible for listing on the State Register of Historic Places.	E3e		٥
b. The proposed action may occur wholly or partially within, or substantially contiguous to, an area designated as sensitive for archaeological sites on the NY State Historic Preservation Office (SHPO) archaeological site inventory.	E3f	Ö	ō
c. The proposed action may occur wholly or partially within, or substantially contiguous to, an archaeological site not included on the NY SHPO inventory. Source:	E3g		
<u> </u>			

		earth I	19:98
d. Other impacts:		Ω	D
If any of the above (a-d) are answered "Moderate to large impact may e. occur", continue with the following questions to help support conclusions in Part 3:			
The proposed action may result in the destruction or alteration of all or part of the site or property.	E3e, E3g, E3f	D	O
 The proposed action may result in the alteration of the property's setting or integrity. 	E3e, E3f, E3g, E1a, E1b	u	u
iii. The proposed action may result in the introduction of visual elements which are out of character with the site or property, or may alter its setting.	E3e, E3f, E3g, E3h, C2, C3	0	D
11. Impact on Open Space and Recreation The proposed action may result in a loss of recreational opportunities or a reduction of an open space resource as designated in any adopted municipal open space plan. (See Part 1. C.2.c, E.1.c., E.2.q.) If "Yes", answer questions a - e. If "No", go to Section 12.	√ N0) [YES
ty Tes , unswer questions a - e. If Tro , go to because Te.	Relevant Part I Question(s)	No, or small impact may occur	Moderate to large impact may occur
The proposed action may result in an impairment of natural functions, or "ecosystem services", provided by an undeveloped area, including but not limited to stormwater storage, nutrient cycling, wildlife habitat.	D2e, E1b E2h, E2m, E2o, E2n, E2p	U	u
b. The proposed action may result in the loss of a current or future recreational resource.	C2a, E1c, C2c, E2q	0	D
c. The proposed action may eliminate open space or recreational resource in an area with few such resources.	C2a, C2c E1c, E2q	0	О
d. The proposed action may result in loss of an area now used informally by the community as an open space resource.	C2c, E1c	D	
e. Other impacts:		U	С
12. Impact on Critical Environmental Areas The proposed action may be located within or adjacent to a critical environmental area (CEA). (See Part 1. E.3.d) If "Yes", answer questions a - c. If "No", go to Section 13.	✓ NO	o 🗌	YES
	Relevant Part I Question(s)	No, or small impact may occur	Moderate to large impact may occur
 a. The proposed action may result in a reduction in the quantity of the resource or characteristic which was the basis for designation of the CEA. 	E3d	Ü	° a
b. The proposed action may result in a reduction in the quality of the resource or characteristic which was the basis for designation of the CEA.	E3d	O	a
c. Other impacts:	1 Page	п	ū

١	1		1	a
١	0	ì	0	- 1

13. Impact on Transportation The proposed action may result in a change to existing transportation systems. (See Part 1. D.2.j) If "Yes", answer questions a - f. If "No", go to Section 14.				
If Tes , answer questions a - J. If No , go to Section 14.	Relevant Part I Question(s)	No, or small impact may occur	Moderate to large impact may occur	
a. Projected traffic increase may exceed capacity of existing road network.	D2j	Ø		
b. The proposed action may result in the construction of paved parking area for 500 or more vehicles.	D2j	Ø		
c. The proposed action will degrade existing transit access.	D2j			
d. The proposed action will degrade existing pedestrian or bicycle accommodations.	D2j	[2]		
e. The proposed action may alter the present pattern of movement of people or goods.	D2j	Ø		
f. Other impacts:				
14. Impact on Energy The proposed action may cause an increase in the use of any form of energy. (See Part 1. D.2.k) If "Yes", answer questions a - e. If "No", go to Section 15.				
	Relevant Part I Question(s)	No, or small impact may occur	Moderate to large impact may occur	
a. The proposed action will require a new, or an upgrade to an existing, substation.	D2k	П	0	
b. The proposed action will require the creation or extension of an energy transmission or supply system to serve more than 50 single or two-family residences or to serve a commercial or industrial use.	DIf, Diq, D2k	0	0	
c. The proposed action may utilize more than 2,500 MWhrs per year of electricity.	D2k	0	0	
d. The proposed action may involve heating and/or cooling of more than 100,000 square feet of building area when completed.	Dlg	0	0	
e. Other Impacts:				
15. Impact on Noise, Odor, and Light The proposed action may result in an increase in noise, odors, or outdoor lighting. (See Part 1. D.2.m., n., and o.) If "Yes", answer questions a - f. If "No", go to Section 16.				
	Relevant	No, or	Moderate	
	Part I Question(s)	small impact may occur	to large impact may occur	
The proposed action may produce sound above noise levels established by local regulation.	D2m	0	0	
b. The proposed action may result in blasting within 1,500 feet of any residence,	h	I .		
hospital, school, licensed day care center, or nursing home.	D2m, E1d	0	0	

			191)0
d. The proposed action may result in light shining onto adjoining properties.	D2n	□	C
e. The proposed action may result in lighting creating sky-glow brighter than existing area conditions.	D2n, Ela	П	C
f. Other impacts:		e "	U

The proposed action may have an impact on human health from exposure to new or existing sources of contaminants. (See Part 1.D.2.q., E.1. d. f. g. an If "Yes", answer questions a - m. If "No", go to Section 17.	d h.)		YES
	Relevant Part I Question(s)	No,or small impact may eccur	Moderate to large impact may occur
a. The proposed action is located within 1500 feet of a school, hospital, licensed day care center, group home, nursing home or retirement community.	Eld	u	a
b. The site of the proposed action is currently undergoing remediation.	Elg, Elh	o	0
c. There is a completed emergency spill remediation, or a completed environmental site remediation on, or adjacent to, the site of the proposed action.	Elg, Elh	c	C
d. The site of the action is subject to an institutional control limiting the use of the property (e.g., easement or deed restriction).	Elg, Elh	O	Ú
e. The proposed action may affect institutional control measures that were put in place to ensure that the site remains protective of the environment and human health.	Elg, Elh	D	
f. The proposed action has adequate control measures in place to ensure that future generation, treatment and/or disposal of hazardous wastes will be protective of the environment and human health.	D2t		n
g. The proposed action involves construction or modification of a solid waste management facility.	D2q, E1f	D	0
h. The proposed action may result in the unearthing of solid or hazardous waste.	D2q, E1f	0	0
i. The proposed action may result in an increase in the rate of disposal, or processing, of solid waste.	D2r, D2s		C
j. The proposed action may result in excavation or other disturbance within 2000 feet of a site used for the disposal of solid or hazardous waste.	Elf, Elg Elh	C	C
k. The proposed action may result in the migration of explosive gases from a landfill site to adjacent off site structures.	Elf, Elg	0	0
I. The proposed action may result in the release of contaminated leachate from the project site.	D2s, E1f, D2r	0	
m. Other impacts:			

17. Consistency with Community Plans			
The proposed action is not consistent with adopted land use plans. (See Part 1. C.1, C.2. and C.3.)	∐NO	<u>√</u>] /	/ES
If "Yes", answer questions a - h. If "No", go to Section 18.	Delevent	No. on	Moderate
	Relevant Part I	No, or small	to large
	Question(s)	impact	impact may
		may occur	occur
a. The proposed action's land use components may be different from, or in sharp contrast to, current surrounding land use pattern(s).	C2, C3, D1a Ela, Elb	Ø	
b. The proposed action will cause the permanent population of the city, town or village in which the project is located to grow by more than 5%.	C2		
c. The proposed action is inconsistent with local land use plans or zoning regulations.	C2, C2, C3	Ø	
d. The proposed action is inconsistent with any County plans, or other regional land use plans.	C2, C2	Ø	
e. The proposed action may cause a change in the density of development that is not supported by existing infrastructure or is distant from existing infrastructure.	C3, D1c, D1d, D1f, D1d, Eib	Ø	
f. The proposed action is located in an area characterized by low density development that will require new or expanded public infrastructure.	C4, D2c, D2d D2j		
g. The proposed action may induce secondary development impacts (e.g., residential or commercial development not included in the proposed action)	C2a		
h, Other:		Ø	
18. Consistency with Community Character			
The proposed project is inconsistent with the existing community character. (See Part 1. C.2, C.3, D.2, E.3)	√ NC		YES
The proposed project is inconsistent with the existing community character.			
The proposed project is inconsistent with the existing community character. (See Part 1. C.2, C.3, D.2, E.3)	Relevant	No, or	Moderate
The proposed project is inconsistent with the existing community character. (See Part 1. C.2, C.3, D.2, E.3)			
The proposed project is inconsistent with the existing community character. (See Part 1. C.2, C.3, D.2, E.3)	Relevant Part 1	No, or small impact	Moderate to large impact may
The proposed project is inconsistent with the existing community character. (See Part 1. C.2, C.3, D.2, E.3) If "Yes", answer questions a - g. If "No", proceed to Part 3. a. The proposed action may replace or eliminate existing facilities, structures, or areas	Relevant Part 1 Question(s)	No, or small impact may occur	Moderate to large impact may occur
The proposed project is inconsistent with the existing community character. (See Part 1. C.2, C.3, D.2, E.3) If "Yes", answer questions a - g. If "No", proceed to Part 3. a. The proposed action may replace or eliminate existing facilities, structures, or areas of historic importance to the community. b. The proposed action may create a demand for additional community services (e.g.	Relevant Part 1 Question(s) E3e, E3f, E3g	No, or small impact may occur	Moderate to large impact may occur
The proposed project is inconsistent with the existing community character. (See Part 1. C.2, C.3, D.2, E.3) If "Yes", answer questions a - g. If "No", proceed to Part 3. a. The proposed action may replace or eliminate existing facilities, structures, or areas of historic importance to the community. b. The proposed action may create a demand for additional community services (e.g. schools, police and fire) c. The proposed action may displace affordable or low-income housing in an area where	Relevant Part 1 Question(s) E3e, E3f, E3g C4 C2, C3, D1f	No, or small impact may occur	Moderate to large impact may occur
The proposed project is inconsistent with the existing community character. (See Part 1. C.2, C.3, D.2, E.3) If "Yes", answer questions a - g. If "No", proceed to Part 3. a. The proposed action may replace or eliminate existing facilities, structures, or areas of historic importance to the community. b. The proposed action may create a demand for additional community services (e.g. schools, police and fire) c. The proposed action may displace affordable or low-income housing in an area where there is a shortage of such housing. d. The proposed action may interfere with the use or enjoyment of officially recognized	Relevant Part 1 Question(s) E3e, E3f, E3g C4 C2, C3, D1f D1g, E1a	No, or small impact may occur	Moderate to large impact may occur
The proposed project is inconsistent with the existing community character. (See Part 1. C.2, C.3, D.2, E.3) If "Yes", answer questions a - g. If "No", proceed to Part 3. a. The proposed action may replace or eliminate existing facilities, structures, or areas of historic importance to the community. b. The proposed action may create a demand for additional community services (e.g. schools, police and fire) c. The proposed action may displace affordable or low-income housing in an area where there is a shortage of such housing. d. The proposed action may interfere with the use or enjoyment of officially recognized or designated public resources. e. The proposed action is inconsistent with the predominant architectural scale and	Relevant Part 1 Question(s) E3e, E3f, E3g C4 C2, C3, D1f D1g, E1a C2, E3	No, or small impact may occur	Moderate to large impact may occur

Weire ose All' Systemie

Project

Crittenden Road Property Sa

Date: 07/11/2023

Full Environmental Assessment Form Part 3 - Evaluation of the Magnitude and Importance of Project Impacts and Determination of Significance

Part 3 provides the reasons in support of the determination of significance. The lead agency must complete Part 3 for every question in Part 2 where the impact has been identified as potentially moderate to large or where there is a need to explain why a particular element of the proposed action will not, or may, result in a significant adverse environmental impact.

Based on the analysis in Part 3, the lead agency must decide whether to require an environmental impact statement to further assess the proposed action or whether available information is sufficient for the lead agency to conclude that the proposed action will not have a significant adverse environmental impact. By completing the certification on the next page, the lead agency can complete its determination of significance.

Reasons Supporting This Determination:

To complete this section:

- Identify the impact based on the Part 2 responses and describe its magnitude. Magnitude considers factors such as severity, size or extent of an impact.
- Assess the importance of the impact. Importance relates to the geographic scope, duration, probability of the impact
 occurring, number of people affected by the impact and any additional environmental consequences if the impact were to
 occur.
- The assessment should take into consideration any design element or project changes.
- Repeat this process for each Part 2 question where the impact has been identified as potentially moderate to large or where there is a need to explain why a particular element of the proposed action will not, or may, result in a significant adverse environmental impact.
- Provide the reason(s) why the impact may, or will not, result in a significant adverse environmental impact
- For Conditional Negative Declarations identify the specific condition(s) imposed that will modify the proposed action so that no significant adverse environmental impacts will result.
- Attach additional sheets, as needed.

This action is for the sale of 55 parcels totaling approximately 30+/- acres. This property sale is adjacent to, or substantially contiguous to, the Lehigh Valley Trail Ext. running north/south from the Erie Canal to the Monroe County owned Lehigh Valley Trail running east/west and the Town of Brighton's Lynch Woods Nature Park. Additionally, the Monroe County owned and managed Genesee Valley Park and Genesee Valley Golf Course is approximately 466+/- feet from this action.

On Part 2 of the FEAF, question #7 Indicated that the proposed action may result in a loss of flora or fauna. Currently, these parcels are largely undeveloped. The sale of the parcels may result in development which may cause a loss of flora and fauna on site as the property "will potentially support future substation and transmission upgrades that are in development at this time." Substation and Transmission upgrades may result in clear cutting, filling, and ongoing maintenance to vegetation to the site. The site is not known to host: rare, threatened, or endangered species as listed by New York State or the federal government; any species of special concern or conservation need or any habitat used by the same, as listed by New York State or the federal government. Accordingly, it is not anticipated that any loss of flora or fauna will have no or small impact to the environment.

Question #7(d), Impact on Transportation indicated the proposed action may result in a change to existing transportation systems. The Lehigh Valley Trail Ext. is a non-motorized trail that connects cyclists, pedestrians, and hikers to portions of the City of Rochester and the Town's of Brighton and Henrietta. By connections to other existing trails or mixed use paths, users can connect with many Monroe County communities via the Erie Canal Trail, Lehigh Valley Trail, Aubum Trail, Lake Ontario State Parkway Trail, the Genesee Riverway Trail, the Genesee Greenway Trail, and others. Accordingly, "future substation and transmission upgrades that are in development at this time" may impact the user experience, due to temporary construction debris, delay, or permanent change due to land use changes from forested and early-successional vegetation to developed or commercial land uses. Although, this sale may lead to potential substation and transmission upgrades that may impact the Lehigh Valley Trail the impact is expected to be small and/or temporary in nature.

Question #17, Consistency with Community Plans indicated that the potential development of these parcels for commercial or industrial use is not consistent with the adopted land use plans of the Town of Brighton. The majority of parcels are currently zoned Residential Large Lot (RLL) and future tand use maps from "Envision Brighton 2028 - Comprehensive Plan" identify that this area, potentially parcels a part of this sale are identified as Town Parks and Open Space. Specifically, question 17(g) indicates that the proposed action may induce secondary impacts such as clearing of trees and vegetation, access roads, and commercial development in an area currently zoned residential large lot and proposed in a future land use map as Town Parks and Open Space. Although the area is envisioned as Town Park and Open Space, substations and transmission lines for utilities are ubiquitous in Monroe County and the Town of Brighton and are often intermixed into residential, rural, suburban, and commercial land uses. The development of such, may have small impacts to the community and be inconsistent with community plans, however these impacts may be further ameliorated by buffers, barriers, and site design that allow utilities or industrial uses to fit in to existing land uses or be in close proximity to dissimilar land uses.

Determination of Significance - Type 1 and Unlisted Actions				
SEQR Status:	Type 1	Unlisted		
Identify portions of oe County Legislatur	FAE completed for this Project - September 12, 2023	ject: Part 1	Part 2	Part 3

13.33

Upon review of the information recorded on this EAF, as noted, plus this additional support information Monroe County's Geographic Information Services (GIS) and data sets from the Genesee Transportation Council (GTC). New York State, the Federal Government, and other publicly available datasets.
and considering both the magnitude and importance of each identified potential impact, it is the conclusion of the Monroe County as lead agency that:
A. This project will result in no significant adverse impacts on the environment, and, therefore, an environmental impact statement need not be prepared. Accordingly, this negative declaration is issued.
B. Although this project could have a significant adverse impact on the environment, that impact will be avoided or substantially mitigated because of the following conditions which will be required by the lead agency:
There will, therefore, be no significant adverse impacts from the project as conditioned, and, therefore, this conditioned negative declaration is issued. A conditioned negative declaration may be used only for UNLISTED actions (see 6 NYCRR 617.7(d)).
C. This Project may result in one or more significant adverse impacts on the environment, and an environmental impact statement must be prepared to further assess the impact(s) and possible mitigation and to explore alternatives to avoid or reduce those impacts. Accordingly, this positive declaration is issued.
Name of Action: Crittenden Road Property Sale
Name of Lead Agency: Monroe County
Name of Responsible Officer in Lead Agency: Adam J. Bello
Title of Responsible Officer: County Executive
Signature of Responsible Officer in Lead Agency: Date:
Signature of Preparer (if different from Responsible Officer) The Date: 07/11/2023
For Further Information:
Contact Person: Monroe County
Address: 39 West Main Street, Rochester, NY
Telephone Number: 753-1000
E-mail:
For Type 1 Actions and Conditioned Negative Declarations, a copy of this Notice is sent to:
Chief Executive Officer of the political subdivision in which the action will be principally located (e.g., Town / City / Village of) Other involved agencies (if any) Applicant (if any) Environmental Notice Bulletin: http://www.dec.ny.gov/enb.enb.html





ATTACHMENTS:

Description

Referral

Resolution

File Name

R23-0264.pdf ITEM_13.pdf **Type**

Referral Letter Resolution



Office of the County Executive

Monroe County, New York

Adam J. Bello
County Executive

August 4, 2023

No. 230264

Not to be removed from the Office of the Legislature Of Monroe County

Committee Assignment

WAYS & MEANS

To The Honorable Monroe County Legislature 407 County Office Building Rochester, New York 14614

Subject:

Authorize the Sale of County Owned Property Located Along Crittenden Road in the Town of

Brighton, State of New York

Honorable Legislators:

I recommend that Your Honorable Body authorize a contract to sell county owned tax foreclosure property located at Pembroke Avenue, Compton Park, Belaire Avenue and Crittenden Road in the Town of Brighton as follows:

Parcel	Offeror	Offered Amount
Pembroke Avenue TA # 148.14-4-8 Town of Brighton	Rochester Gas and Electric Corp 3 City Center, 180 S. Clinton Ave Rochester, New York 14604	\$180,000
Pembroke Avenue TA # 148.14-4-9 Town of Brighton	Rochester Gas and Electric Corp 3 City Center, 180 S. Clinton Ave Rochester, New York 14604	
Pembroke Avenue TA # 148.14-4-10 Town of Brighton	Rochester Gas and Electric Corp 3 City Center, 180 S. Clinton Ave Rochester, New York 14604	
Pembroke Avenue TA # 148.14-4-11 Town of Brighton	Rochester Gas and Electric Corp 3 City Center, 180 S. Clinton Ave Rochester, New York 14604	
Pembroke Avenue TA # 148.14-4-12 Town of Brighton	Rochester Gas and Electric Corp 3 City Center, 180 S. Clinton Ave Rochester, New York 14604	
Pembroke Avenue TA # 148.14-4-13 Town of Brighton	Rochester Gas and Electric Corp 3 City Center, 180 S. Clinton Ave Rochester, New York 14604	
Pembroke Avenue TA # 148.14-4-14 Town of Brighton	Rochester Gas and Electric Corp 3 City Center, 180 S. Clinton Ave Rochester, New York 14604	

110 County Office Building • 39 West Main Street • Rochester, New York 14614 (585) 753-1000 • fax: (585) 753-1014 • www.monroecounty.gov • e-mail: countyexecutive@monroecounty.gov

Pembroke Avenue TA # 148.14-4-15 Town of Brighton	Rochester Gas and Electric Corp 3 City Center, 180 S. Clinton Ave Rochester, New York 14604
Compton Park TA # 148.14-4-25 Town of Brighton	Rochester Gas and Electric Corp 3 City Center, 180 S. Clinton Ave Rochester, New York 14604
Compton Park TA # 148.14-4-26 Town of Brighton	Rochester Gas and Electric Corp 3 City Center, 180 S. Clinton Ave Rochester, New York 14604
Compton Park TA # 148.14-4-27 Town of Brighton	Rochester Gas and Electric Corp 3 City Center, 180 S. Clinton Ave Rochester, New York 14604
Compton Park TA # 148.14-4-28 Town of Brighton	Rochester Gas and Electric Corp 3 City Center, 180 S. Clinton Ave Rochester, New York 14604
Compton Park TA # 148.14-4-29 Town of Brighton	Rochester Gas and Electric Corp 3 City Center, 180 S. Clinton Ave Rochester, New York 14604
Pembroke Avenue TA # 148.14-4-30 Town of Brighton	Rochester Gas and Electric Corp 3 City Center, 180 S. Clinton Ave Rochester, New York 14604
Pembroke Avenue TA # 148.14-4-31 Town of Brighton	Rochester Gas and Electric Corp 3 City Center, 180 S. Clinton Ave Rochester, New York 14604
Pembroke Avenue TA # 148.14-4-32 Town of Brighton	Rochester Gas and Electric Corp 3 City Center, 180 S. Clinton Ave Rochester, New York 14604
Pembroke Avenue TA # 148.14-4-33 Town of Brighton	Rochester Gas and Electric Corp 3 City Center, 180 S. Clinton Ave Rochester, New York 14604
Pembroke Avenue TA # 148.14-4-34 Town of Brighton	Rochester Gas and Electric Corp 3 City Center, 180 S. Clinton Ave Rochester, New York 14604
Pembroke Avenue TA # 148.14-4-35 Town of Brighton	Rochester Gas and Electric Corp 3 City Center, 180 S. Clinton Ave Rochester, New York 14604
Pembroke Avenue TA # 148.14-4-36 Town of Brighton	Rochester Gas and Electric Corp 3 City Center, 180 S. Clinton Ave Rochester, New York 14604

> Pembroke Avenue TA # 148.14-4-37 Town of Brighton

Rochester Gas and Electric Corp 3 City Center, 180 S. Clinton Ave Rochester, New York 14604

Compton Park
TA # 148.14-4-38
Town of Brighton

Rochester Gas and Electric Corp 3 City Center, 180 S. Clinton Ave Rochester, New York 14604

Compton Park TA # 148.14-4-39 Town of Brighton Rochester Gas and Electric Corp 3 City Center, 180 S. Clinton Ave Rochester, New York 14604

Compton Park TA # 148.14-4-40 Town of Brighton Rochester Gas and Electric Corp 3 City Center, 180 S. Clinton Ave Rochester, New York 14604

Compton Park TA # 148.14-4-41 Town of Brighton Rochester Gas and Electric Corp 3 City Center, 180 S. Clinton Ave Rochester, New York 14604

Compton Park TA # 148.15-1-3 Town of Brighton Rochester Gas and Electric Corp 3 City Center, 180 S. Clinton Ave Rochester, New York 14604

Compton Park TA # 148.15-1-4 Town of Brighton Rochester Gas and Electric Corp 3 City Center, 180 S. Clinton Ave Rochester, New York 14604

Compton Park TA # 148.15-1-5 Town of Brighton Rochester Gas and Electric Corp 3 City Center, 180 S. Clinton Ave Rochester, New York 14604

Compton Park TA # 148.15-1-6 Town of Brighton Rochester Gas and Electric Corp 3 City Center, 180 S. Clinton Ave Rochester, New York 14604

Compton Park
TA # 148.15-1-7
Town of Brighton

Rochester Gas and Electric Corp 3 City Center, 180 S. Clinton Ave Rochester, New York 14604

Compton Park TA # 148.15-1-8 Town of Brighton Rochester Gas and Electric Corp 3 City Center, 180 S. Clinton Ave Rochester, New York 14604

Compton Park
TA # 148.15-1-10
Town of Brighton

Rochester Gas and Electric Corp 3 City Center, 180 S. Clinton Ave Rochester, New York 14604

Compton Park TA # 148.15-1-11 Town of Brighton Rochester Gas and Electric Corp 3 City Center, 180 S. Clinton Ave Rochester, New York 14604

Compton Park TA # 148.15-1-12	Rochester Gas and Electric Corp 3 City Center, 180 S. Clinton Ave
Town of Brighton	Rochester, New York 14604
Belaire Avenue	Rochester Gas and Electric Corp
TA # 148.15-1-13	3 City Center, 180 S. Clinton Ave
Town of Brighton	Rochester, New York 14604
Belaire Avenue	Rochester Gas and Electric Corp
TA # 148.15-1-14	3 City Center, 180 S. Clinton Ave
Town of Brighton	Rochester, New York 14604
	,
Belaire Avenue	Rochester Gas and Electric Corp
TA # 148.15-1-15	3 City Center, 180 S. Clinton Ave
Town of Brighton	Rochester, New York 14604
Belaire Avenue	Rochester Gas and Electric Corp
TA # 148.15-1-16	3 City Center, 180 S. Clinton Ave
Town of Brighton	Rochester, New York 14604
Town of Brighton	Rochester, New York 14004
Belaire Avenue	Rochester Gas and Electric Corp
TA # 148.15-1-17	3 City Center, 180 S. Clinton Ave
Town of Brighton	Rochester, New York 14604
Belaire Avenue	Rochester Gas and Electric Corp
TA # 148.15-1-18	3 City Center, 180 S. Clinton Ave
Town of Brighton	Rochester, New York 14604
10mi of Brighton	reducing the second second
Belaire Avenue	Rochester Gas and Electric Corp
TA # 148.15-1-19	3 City Center, 180 S. Clinton Ave
Town of Brighton	Rochester, New York 14604
Belaire Avenue	Rochester Gas and Electric Corp
TA # 148.15-1-20	3 City Center, 180 S. Clinton Ave
Town of Brighton	Rochester, New York 14604
Belaire Avenue	Rochester Gas and Electric Corp
TA # 148.15-1-21	3 City Center, 180 S. Clinton Ave
Town of Brighton	Rochester, New York 14604
Belaire Avenue	Rochester Gas and Electric Corp
TA # 148.15-1-27	3 City Center, 180 S. Clinton Ave
Town of Brighton	Rochester, New York 14604
Town of Brighton	Rochester, New York 14004
Belaire Avenue	Rochester Gas and Electric Corp
TA # 148.15-1-28	3 City Center, 180 S. Clinton Ave
Town of Brighton	Rochester, New York 14604
Belaire Avenue	Rochester Gas and Electric Corp
TA # 148.15-1-29	3 City Center, 180 S. Clinton Ave
Town of Brighton	Rochester, New York 14604
TOWN OF DESERTOR	Rochester, New Fork 17007

Belaire Avenue TA # 148.15-1-30 Town of Brighton	Rochester Gas and Electric Corp 3 City Center, 180 S. Clinton Ave Rochester, New York 14604	
Belaire Avenue TA # 148.15-1-31 Town of Brighton	Rochester Gas and Electric Corp 3 City Center, 180 S. Clinton Ave Rochester, New York 14604	
Belaire Avenue TA # 148.15-1-32 Town of Brighton	Rochester Gas and Electric Corp 3 City Center, 180 S. Clinton Ave Rochester, New York 14604	
Belaire Avenue TA # 148.15-1-33 Town of Brighton	Rochester Gas and Electric Corp 3 City Center, 180 S. Clinton Ave Rochester, New York 14604	
Belaire Avenue TA # 148.15-1-34 Town of Brighton	Rochester Gas and Electric Corp 3 City Center, 180 S. Clinton Ave Rochester, New York 14604	
Belaire Avenue TA # 148.15-1-35 Town of Brighton	Rochester Gas and Electric Corp 3 City Center, 180 S. Clinton Ave Rochester, New York 14604	
Belaire Avenue TA # 148.15-1-36 Town of Brighton	Rochester Gas and Electric Corp 3 City Center, 180 S. Clinton Ave Rochester, New York 14604	
Crittenden Road TA # 148.15-1-25 Town of Brighton	Rochester Gas and Electric Corp 3 City Center, 180 S. Clinton Ave Rochester, New York 14604	\$29,000
Crittenden Road TA # 148.15-1-26 Town of Brighton	Rochester Gas and Electric Corp 3 City Center, 180 S. Clinton Ave Rochester, New York 14604	\$29,000

These unimproved parcels were acquired through tax foreclosure, on January 14, 2008 and April 22, 2015, are surplus property and are not needed by Monroe County. The price indicated above was determined to be market value by Monroe County Real Estate

The specific legislative action required is to authorize the County Executive, or his designee, to enter into a contract with the above referenced offeror, to sell the real property identified by the following tax account numbers 148.14-4-8, 148.14-4-9, 148.14-4-10, 148.14-4-11, 148.14-4-12, 148.14-4-13, 148.14-4-14, 148.14-4-15, 148.14-4-25, 148.14-4-26, 148.14-4-27, 148.14-4-28, 148.14-4-29, 148.14-4-30, 148.14-4-31, 148.14-4-32, 148.14-4-33, 148.14-4-34, 148.14-4-35, 148.14-4-36, 148.14-4-37, 148.14-4-38, 148.14-4-39, 148.14-4-40, 148.14-4-41, 148.15-1-3, 148.15-1-4, 148.15-1-5, 148.15-1-6, 148.15-1-7, 148.15-1-8,148.15-1-10, 148.15-1-11, 148.15-1-12, 148.15-1-13, 148.15-1-14, 148.15-1-15, 148.15-1-16, 148.15-1-17, 148.15-1-18, 148.15-1-19, 148.15-1-20, 148.15-1-21, 148.15-1-28, 148.15-1-29, 148.15-1-30, 148.15-1-31, 148.15-1-32, 148.15-1-33, 148.15-1-34, 148.15-1-36, 148.15-1-25, 148.15-1-26, and to execute all documents necessary for the conveyance, for the purchase price set forth above.

The provisions of the New York State Environmental Quality Review Act shall be complied with prior to Your Honorable Body undertaking, funding, or approving the action requested in this referral.

This contract is revenue generating and no net County support is required in the current Monroe County budget.

The records in the Office of the Monroe County Treasury have indicated that neither Rochester Gas and Electric Corp., nor its Chief Executive Officer, Patricia Nilsen. owe any delinquent Monroe County property taxes.

I recommend that this matter be referred to the appropriate committee(s) for favorable action by Your Honorable Body.

Adam'J. Bello

Monroe County Executive

Intro. No.	
------------	--

RESOLUTION NO. __ OF 2023

AUTHORIZING SALE OF COUNTY OWNED PROPERTY LOCATED ALONG CRITTENDEN ROAD IN TOWN OF BRIGHTON, STATE OF NEW YORK

BE IT RESOLVED BY THE LEGISLATURE OF THE COUNTY OF MONROE, as follows:

Section 1. The County Executive, or his designee, is hereby authorized to enter into a contract with the below referenced offeror, to sell the real property identified by the following tax account numbers 148.14-4-8, 148.14-4-9, 148.14-4-10, 148.14-4-11, 148.14-4-12, 148.14-4-13, 148.14-4-14, 148.14-4-15, 148.14-4-25, 148.14-4-26, 148.14-4-27, 148.14-4-28, 148.14-4-29, 148.14-4-30, 148.14-4-31, 148.14-4-32, 148.14-4-33, 148.14-4-34, 148.14-4-35, 148.14-4-36, 148.14-4-37, 148.14-4-38, 148.14-4-39, 148.14-4-40, 148.14-4-41, 148.15-1-3, 148.15-1-4, 148.15-1-5, 148.15-1-6, 148.15-1-7, 148.15-1-8, 148.15-1-10, 148.15-1-11, 148.15-1-12, 148.15-1-13, 148.15-1-14, 148.15-1-15, 148.15-1-16, 148.15-1-17, 148.15-1-18, 148.15-1-19, 148.15-1-20, 148.15-1-21, 148.15-1-27, 148.15-1-28, 148.15-1-29, 148.15-1-30, 148.15-1-31, 148.15-1-32, 148.15-1-33, 148.15-1-35, 148.15-1-36, 148.15-1-25, 148.15-1-26, and to execute all documents necessary for the conveyance, for the purchase price set forth below.

Parcel	Offeror	Offered Amount
Pembroke Avenue TA # 148.14-4-8 Town of Brighton	Rochester Gas and Electric Corp 3 City Center, 180 S. Clinton Ave Rochester, New York 14604	\$180,000
Pembroke Avenue TA # 148.14-4-9 Town of Brighton	Rochester Gas and Electric Corp 3 City Center, 180 S. Clinton Ave Rochester, New York 14604	
Pembroke Avenue TA # 148.14-4-10 Town of Brighton	Rochester Gas and Electric Corp 3 City Center, 180 S. Clinton Ave Rochester, New York 14604	
Pembroke Avenue TA # 148.14-4-11 Town of Brighton	Rochester Gas and Electric Corp 3 City Center, 180 S. Clinton Ave Rochester, New York 14604	
Pembroke Avenue TA # 148.14-4-12 Town of Brighton	Rochester Gas and Electric Corp 3 City Center, 180 S. Clinton Ave Rochester, New York 14604	
Pembroke Avenue TA # 148.14-4-13 Town of Brighton	Rochester Gas and Electric Corp 3 City Center, 180 S. Clinton Ave Rochester, New York 14604	
Pembroke Avenue TA # 148.14-4-14 Town of Brighton	Rochester Gas and Electric Corp 3 City Center, 180 S. Clinton Ave Rochester, New York 14604	

Pembroke Avenue Rochester Gas and Electric Corp 3 City Center, 180 S. Clinton Ave TA # 148.14-4-15 Rochester, New York 14604 Town of Brighton Rochester Gas and Electric Corp Compton Park 3 City Center, 180 S. Clinton Ave TA # 148.14-4-25 Rochester, New York 14604 Town of Brighton Rochester Gas and Electric Corp Compton Park TA # 148.14-4-26 3 City Center, 180 S. Clinton Ave Rochester, New York 14604 Town of Brighton Compton Park Rochester Gas and Electric Corp TA # 148.14-4-27 3 City Center, 180 S. Clinton Ave Rochester, New York 14604 Town of Brighton Rochester Gas and Electric Corp Compton Park TA # 148.14-4-28 3 City Center, 180 S. Clinton Ave Rochester, New York 14604 Town of Brighton Compton Park Rochester Gas and Electric Corp 3 City Center, 180 S. Clinton Ave TA # 148.14-4-29 Town of Brighton Rochester, New York 14604 Pembroke Avenue Rochester Gas and Electric Corp 3 City Center, 180 S. Clinton Ave TA # 148.14-4-30 Rochester, New York 14604 Town of Brighton Rochester Gas and Electric Corp Pembroke Avenue TA # 148.14-4-31 3 City Center, 180 S. Clinton Ave Rochester, New York 14604 Town of Brighton Pembroke Avenue Rochester Gas and Electric Corp 3 City Center, 180 S. Clinton Ave TA # 148.14-4-32 Rochester, New York 14604 Town of Brighton Pembroke Avenue Rochester Gas and Electric Corp TA # 148.14-4-33 3 City Center, 180 S. Clinton Ave Rochester, New York 14604 Town of Brighton Rochester Gas and Electric Corp Pembroke Avenue TA # 148.14-4-34 3 City Center, 180 S. Clinton Ave. Rochester, New York 14604 Town of Brighton Pembroke Avenue Rochester Gas and Electric Corp TA # 148.14-4-35 3 City Center, 180 S. Clinton Ave Rochester, New York 14604 Town of Brighton Pembroke Avenue Rochester Gas and Electric Corp TA # 148.14-4-36 3 City Center, 180 S. Clinton Ave. Rochester, New York 14604 Town of Brighton

Pembroke Avenue Rochester Gas and Electric Corp 3 City Center, 180 S. Clinton Ave. TA # 148.14-4-37 Rochester, New York 14604 Town of Brighton Rochester Gas and Electric Corp Compton Park TA # 148.14-4-38 3 City Center, 180 S. Clinton Ave Rochester, New York 14604 Town of Brighton Rochester Gas and Electric Corp Compton Park TA # 148.14-4-39 3 City Center, 180 S. Clinton Ave Rochester, New York 14604 Town of Brighton Rochester Gas and Electric Corp Compton Park 3 City Center, 180 S. Clinton Ave TA # 148.14-4-40 Town of Brighton Rochester, New York 14604 Rochester Gas and Electric Corp Compton Park TA # 148.14-4-41 3 City Center, 180 S. Clinton Ave. Rochester, New York 14604 Town of Brighton Compton Park Rochester Gas and Electric Corp TA # 148.15-1-3 3 City Center, 180 S. Clinton Ave. Rochester, New York 14604 Town of Brighton Rochester Gas and Electric Corp Compton Park 3 City Center, 180 S. Clinton Ave. TA # 148.15-1-4 Rochester, New York 14604 Town of Brighton Rochester Gas and Electric Corp Compton Park TA # 148.15-1-5 3 City Center, 180 S. Clinton Ave Rochester, New York 14604 Town of Brighton Compton Park Rochester Gas and Electric Corp 3 City Center, 180 S. Clinton Ave TA # 148.15-1-6 Town of Brighton Rochester, New York 14604 Compton Park Rochester Gas and Electric Corp TA # 148.15-1-7 3 City Center, 180 S. Clinton Ave Rochester, New York 14604 Town of Brighton Compton Park Rochester Gas and Electric Corp TA # 148.15-1-8 3 City Center, 180 S. Clinton Ave. Town of Brighton Rochester, New York 14604 Compton Park Rochester Gas and Electric Corp TA # 148.15-1-10 3 City Center, 180 S. Clinton Ave. Rochester, New York 14604 Town of Brighton Compton Park Rochester Gas and Electric Corp TA # 148.15-1-11 3 City Center, 180 S. Clinton Ave Town of Brighton Rochester, New York 14604

Compton Park Rochester Gas and Electric Corp TA # 148.15-1-12 3 City Center, 180 S. Clinton Ave Rochester, New York 14604 Town of Brighton Rochester Gas and Electric Corp Belaire Avenue TA # 148.15-1-13 3 City Center, 180 S. Clinton Ave. Rochester, New York 14604 Town of Brighton Belaire Avenue Rochester Gas and Electric Corp TA # 148.15-1-14 3 City Center, 180 S. Clinton Ave Town of Brighton Rochester, New York 14604 Belaire Avenue Rochester Gas and Electric Corp TA # 148.15-1-15 3 City Center, 180 S. Clinton Ave Town of Brighton Rochester, New York 14604 Belaire Avenue Rochester Gas and Electric Corp TA # 148.15-1-16 3 City Center, 180 S. Clinton Ave Rochester, New York 14604 Town of Brighton Belaire Avenue Rochester Gas and Electric Corp 3 City Center, 180 S. Clinton Ave TA # 148.15-1-17 Rochester, New York 14604 Town of Brighton Belaire Avenue Rochester Gas and Electric Corp TA # 148.15-1-18 3 City Center, 180 S. Clinton Ave Town of Brighton Rochester, New York 14604 Belaire Avenue Rochester Gas and Electric Corp TA # 148.15-1-19 3 City Center, 180 S. Clinton Ave. Town of Brighton Rochester, New York 14604 Belaire Avenue Rochester Gas and Electric Corp TA # 148.15-1-20 3 City Center, 180 S. Clinton Ave Town of Brighton Rochester, New York 14604 Belaire Avenue Rochester Gas and Electric Corp 3 City Center, 180 S. Clinton Ave TA # 148.15-1-21 Town of Brighton Rochester, New York 14604 Belaire Avenue Rochester Gas and Electric Corp 3 City Center, 180 S. Clinton Ave TA # 148.15-1-27 Town of Brighton Rochester, New York 14604 Belaire Avenue Rochester Gas and Electric Corp TA # 148.15-1-28 3 City Center, 180 S. Clinton Ave Town of Brighton Rochester, New York 14604 Belaire Avenue Rochester Gas and Electric Corp TA # 148.15-1-29 3 City Center, 180 S. Clinton Ave Town of Brighton Rochester, New York 14604

Belaire Avenue TA # 148.15-1-30 Town of Brighton	Rochester Gas and Electric Corp 3 City Center, 180 S. Clinton Ave Rochester, New York 14604	
Belaire Avenue TA # 148.15-1-31 Town of Brighton	Rochester Gas and Electric Corp 3 City Center, 180 S. Clinton Ave Rochester, New York 14604	
Belaire Avenue TA # 148.15-1-32 Town of Brighton	Rochester Gas and Electric Corp 3 City Center, 180 S. Clinton Ave Rochester, New York 14604	
Belaire Avenue TA # 148.15-1-33 Town of Brighton	Rochester Gas and Electric Corp 3 City Center, 180 S. Clinton Ave Rochester, New York 14604	
Belaire Avenue TA # 148.15-1-34 Town of Brighton	Rochester Gas and Electric Corp 3 City Center, 180 S. Clinton Ave Rochester, New York 14604	
Belaire Avenue TA # 148.15-1-35 Town of Brighton	Rochester Gas and Electric Corp 3 City Center, 180 S. Clinton Ave Rochester, New York 14604	
Belaire Avenue TA # 148.15-1-36 Town of Brighton	Rochester Gas and Electric Corp 3 City Center, 180 S. Clinton Ave Rochester, New York 14604	
Crittenden Road TA # 148.15-1-25 Town of Brighton	Rochester Gas and Electric Corp 3 City Center, 180 S. Clinton Ave Rochester, New York 14604	\$29,000
Crittenden Road TA # 148.15-1-26 Town of Brighton	Rochester Gas and Electric Corp 3 City Center, 180 S. Clinton Ave Rochester, New York 14604	\$29,000
Section 2. This re County Charter.	solution shall take effect in accordance	ee with Section C2-7 of the Monroe
Ways and Means Committee; Au File No. 23-0264	gust 22, 2023 - CV: 11-0	
ADOPTION: Date:	Vote:	
<u> </u>	ACTION BY THE COUNTY EXECU	TIVE
APPROVED:	VETOED:	
SIGNATURE:	DATE:	
EFFECTIVE DATE OF RESO	LUTION:	



ATTACHMENTS:

Description

Referral

Resolution

File Name R23-0265.pdf ITEM_14.pdf Type
Referral Letter
Resolution



Office of the County Executive

Monroe County, New York

Adam J. Bello
County Executive

August 4, 2023

OFFICIAL FILE COPY

No. 23026**5**

Not to be removed from the Office of the Legislature Of Monroe County

Committee Assignment

ENV. & PUB. WORKS-L WAYS & MEANS

Subject:

Acceptance of a Municipal Waste Reduction and Recycling Grant-In-Aid from the New York State Department of Environmental Conservation for a Municipal Waste Reduction and/or

Recycling Project

Honorable Legislators:

To The Honorable

Monroe County Legislature 407 County Office Building Rochester, New York 14614

I recommend that the Your Honorable Body accept a Municipal Waste Reduction and Recycling Grant-In-Aid from the New York State Department of Environmental Conservation in the amount of \$106,592 for a Municipal Waste Reduction and/or Recycling Project for the period of January 1, 2023 through December 31, 2023.

The State of New York's Municipal Waste Reduction and Recycling Assistance Program is available to counties and provides up to a 50 percent match of eligible costs for recycling planning, education, and promotion, including costs of local recycling coordinator salaries. The County has previously been awarded funding through this program with the most recent grant award authorized with Resolution 215 of 2022. This new grant will provide financial assistance for recycling salaries and public education expenses for the year 2023.

The specific legislative action required is to authorize the County Executive, or his designee to accept an \$106,592 Municipal Waste Reduction and Recycling Grant-In-Aid from, and execute a contract and any amendments thereto with, the New York State Department of Environmental Conservation, for a Municipal Waste Reduction and/or Recycling Project for the period of January 1, 2023 through December 31, 2023.

This action is a Type II Action pursuant to 6 NYCRR § 617.5(c)(26) ("routine or continuing agency administration and management, not including new programs or major reordering of priorities that may affect the environment") and is not subject to further review under the State Environmental Quality Review Act

Funding for this grant, along with 50% matching requirement is included in the 2023 operating budget of the Department of Environmental Services, fund 9009, funds center 8201010000 Solid Waste Administration. No additional net County support is required in the current Monroe County budget.

I recommend that this matter be referred to the appropriate committee(s) for favorable action by Your Honorable Body.

Adam J. Bello

Monroe County Executive

110 County Office Building • 39 West Main Street • Rochester, New York 14614 (585) 753-1000 • fax: (585) 753-1014 • www.monroecounty.gov • e-mail: countyexecutive@monroecounty.gov

By Legislators Johns and Smith

Intro. No
RESOLUTION NO OF 2023
ACCEPTING MUNICIPAL WASTE REDUCTION AND RECYCLING GRANT-IN-AID FROM NEW YORK STATE DEPARTMENT OF ENVIRONMENTAL CONSERVATION FOR MUNICIPAL WASTE REDUCTION AND/OR RECYCLING PROJECT
BE IT RESOLVED BY THE LEGISLATURE OF THE COUNTY OF MONROE, as follows:
Section 1. The County Executive, or his designee, is hereby authorized to accept a \$106,592 Municipal Waste Reduction and Recycling Grant-In-Aid from, and execute a contract and any amendments thereto with, the New York State Department of Environmental Conservation, for a Municipal Waste Reduction and/or Recycling Project for the period of January 1, 2023 through December 31, 2023.
Section 2. Funding for this grant, along with 50% matching requirement is included in the 2023 operating budget of the Department of Environmental Services, fund 9009, funds center 8201010000, Solid Waste Administration.
Section 3. This resolution shall take effect in accordance with Section C2-7 of the Monroe County Charter.
Environment & Public Works Committee; August 21, 2023 - CV: 7-0 Ways and Means Committee; August 22, 2023 - CV: 11-0 File No. 23-0265
ADOPTION: Date: Vote:
ACTION BY THE COUNTY EXECUTIVE
APPROVED: VETOED:
SIGNATURE: DATE:
EFFECTIVE DATE OF RESOLUTION:



ATTACHMENTS:

Description

Referral

Resolution

File Name

R23-0266.pdf ITEM_15.pdf **Type**

Referral Letter Resolution



Office of the County Executive

Monroe County, New York

Adam J. Bello
County Executive

August 4, 2023

OFFICIAL FILE COPY
No. 230266

Not to be reserved from the Office of the Legislature Of Monroe County

Committee Assignment

ENV. & PUB. WORKS-L WAYS & MEANS

To The Honorable Monroe County Legislature 407 County Office Building Rochester, New York 14614

Subject:

Acceptance of Two Grants from the New York State Department of Environmental Conservation for Climate Smart Communities for the Climate Vulnerability Assessment and Climate Adaptation

Honorable Legislators:

I recommend that Your Honorable Body accept two (2) grants from the New York State Department of Environmental Conservation ("NYSDEC") in the amounts of \$75,000 for the Climate Vulnerability Assessment and \$100,000 for the Climate Adaptation Plan.

Monroe County was awarded two (2) grants as part of an initiative by the NYSDEC to provide resources for projects aimed at addressing climate change and its effects. This project complements the goals established in the Monroe County Climate Action Plan, Phase I of which was approved by Your Honorable Body under Resolution 276 of 2022, and the Climate Smart Communities Program, which Your Honorable Body approved under Resolution 260 of 2020. As part of the Climate Smart Communities program, completion of these projects will further Monroe County's goal of achieving Silver Certification in the Climate Smart Communities Program, the highest level in the program.

The grants for the Climate Vulnerability Assessment and the Climate Adaptation Plan will support the development of a Monroe County Climate Adaptation and Resiliency Plan ("CARP"). The CARP will identify, analyze, and prioritize the effects of climate hazards and risks (such as flooding, heat stress, or drought), on specific population segments and the entire community, specific areas, assets, and entire systems. It will consider diversity, equity, inclusion, and justice issues since vulnerabilities will likely lead to varying risks across the diverse populations in our community.

This grant was submitted through the New York State Consolidated Funding Application program in 2022, and the award was announced in January 2023. The Monroe County Department of Environmental Services will lead the project funded by this grant and administer the grant requirements.

The specific legislative actions required are:

- 1. Authorize the County Executive, or his designee, to accept a \$75,000 grant from, and execute a contract and any amendments thereto with, the New York State Department of Environmental Conservation for the Climate Vulnerability Assessment.
- 2. Authorize the County Executive, or his designee, to accept a \$100,000 grant from, and execute a contract and any amendments thereto with, the New York State Department of Environmental Conservation for the Climate Adaptation Plan.

110 County Office Building • 39 West Main Street • Rochester, New York 14614 (585) 753-1000 • fax: (585) 753-1014 • www.monroecounty.gov • e-mail: countyexecutive@monroecounty.gov

- 3. Amend the 2023 operating budget of the Department of Environmental Services by appropriating the sum of \$175,000 into general fund 9300, funds center 8301020000 Climate Initiatives.
- 4. Amend the 2023 operating budget of the Department of Environmental Services by appropriating the sum of \$175,000 of general fund committed fund balance into general fund 9001, funds center 8301020000 Climate Initiatives.
- 5. Authorize the County Executive to appropriate any subsequent years of the grant award in accordance with the grant terms, to reappropriate any unencumbered balances during the grant period according to the grantor requirements, and to make any necessary funding modifications within the grant guidelines to meet contractual commitments.
- 6. Should funding of this program be modified or terminated for any reason, the County Executive is hereby authorized to terminate or modify the program and, where applicable, to terminate or abolish some or all positions funded under such program. Any termination or abolishment of positions shall be in accordance with New York State Civil Service Law and, when applicable, the terms of any labor agreement affecting such positions.

This action is a Type II Action pursuant to 6 NYCRR § 617.5(c)(27) ("conducting concurrent environmental, engineering, economic, feasibility and other studies and preliminary planning and budgetary processes necessary to the formulation of a proposal for action, provided those activities do not commit the agency to commence, engage in or approve such action") and is not subject to further review under the State Environmental Quality Review Act.

These grants require equal local funding matches, in the amounts of \$75,000 for the Climate Vulnerability Assessment and \$100,000 for the Climate Adaptation Plan. The local matches will require additional net County support, for which the appropriation of general fund committed fund balance is requested.

I recommend that this matter be referred to the appropriate committee(s) for favorable action by Your Honorable Body.

Adam J. Bello

Monroe County Executive

By Legislators Johns and Smith
Intro. No
RESOLUTION NO OF 2023
ACCEPTING TWO GRANTS FROM NEW YORK STATE DEPARTMENT OF ENVIRONMENTAL CONSERVATION FOR CLIMATE SMART COMMUNITIES FOR CLIMATE VULNERABILITY ASSESSMENT AND CLIMATE ADAPTATION PLAN
BE IT RESOLVED BY THE LEGISLATURE OF THE COUNTY OF MONROE, as follows:
Section 1. The County Executive, or his designee, is hereby authorized to accept a \$75,000 grant from and execute a contract and any amendments thereto with, the New York State Department of Environmental Conservation for the Climate Vulnerability Assessment.
Section 2. The County Executive, or his designee, is hereby authorized to accept a \$100,000 grant from and execute a contract and any amendments thereto with, the New York State Department of Environmental Conservation for the Climate Adaptation Plan.
Section 3. The 2023 operating budget of the Department of Environmental Services is hereby amended by appropriating the sum of \$175,000 into general fund 9300, funds center 8301020000 Climate Initiatives.
Section 4. The 2023 operating budget of the Department of Environmental Services is hereby amended by appropriating the sum of \$175,000 of general fund committed fund balance into general fund 9001, funds center 8301020000 Climate Initiatives.
Section 5. The County Executive is hereby authorized to appropriate any subsequent years of the grant award in accordance with the grant terms, to reappropriate any unencumbered balances during the grant period according to the grantor requirements, and to make any necessary funding modifications within grant guidelines to meet contractual commitments.
Section 6. Should funding of this program be modified or terminated for any reason, the County Executive is hereby authorized to terminate or modify the program and, where applicable, to terminate or abolish some or all positions funded under such program. Any termination or abolishment of positions shall be in accordance with New York State Civil Service Law and, when applicable, the terms of any labor agreement affecting such positions.
Section 7. This resolution shall take effect in accordance with Section C2-7 of the Monroe County Charter.
Environment and Pubic Works Committee; August 21, 2023 - CV: 7-0 Ways and Means Committee; August 22, 2023 - CV: 11-0 File No. 23-0266
ADOPTION: Date: Vote:
ACTION BY THE COUNTY EXECUTIVE
APPROVED:VETOED:
SIGNATURE: DATE:

EFFECTIVE DATE OF RESOLUTION:



ATTACHMENTS:

Description

Referral

Resolution

File Name R23-0267.pdf ITEM_16.pdf Type Referral Letter Resolution



Office of the County Executive

Monroe County, New York

Adam J. Bello
County Executive

August 4, 2023

OFFICIAL FILE COPY

Not to be removed from the Office of the

Legislature Of Monroe County

Caramittee Assignment

Public Safety WAYS & MEANS

To The Honorable Monroe County Legislature 407 County Office Building Rochester, New York 14614

Subject:

Extension of Provisions of Section 89-p of the New York State Retirement and Social

Security Law to Members Employed as Deputy Sheriff-Civil in the County of Monroe

Honorable Legislators:

This matter is being referred to Your Honorable Body at the request of Sheriff Todd K. Baxter.

On April 11, 2023, Your Honorable Body adopted Resolutions 129 and 130 of 2023 requesting that the New York State Legislature enact legislation to amend the New York State Retirement and Social Security Law to change the retirement classification for deputy sheriffs-civil to allow for their retirement after twenty-five years of creditable service.

In response to Resolutions 129 and 130, the New York State Legislature enacted and Governor Kathy Hochul signed into law Section 89-x of the New York State Retirement and Social Security Law entitled "Retirement of deputy sheriffs-civil in Monroe county." The new State law became effective May 3, 2023 and will allow for the change in retirement classification for deputy sheriffs-civil in Monroe County under Section 89-p of the Retirement and Social Security Law and permit their retirement after twenty-five years of creditable service.

Section 89-x of the New York State Retirement and Social Security Law authorizes Monroe County to adopt a resolution on or before December 31, 2024 to extend the provisions of Section 89-p to members employed as deputy sheriff-civil.

The New York State and Local Retirement System estimates that the extension of the provisions of Section 89-p to members employed as deputy sheriff-civil will increase Monroe County's annual contribution to New York State for fiscal year ending March 31, 2024 by approximately \$24,000 and cause Monroe County to incur a past service cost of approximately \$147,000. In future years, the annual contributions will vary as the billing rates and salary of the affected members change.

The specific legislative action required is pursuant to Section 89-x of the New York State Retirement and Social Security Law, authorize the extension of the provisions of Section 89-p of the New York State Retirement and Social Security Law to those members employed as deputy sheriff-civil in Monroe County.

110 County Office Building • 39 West Main Street • Rochester, New York 14614
(585) 753-1000 • fax: (585) 753-1014 • www.monroecounty.gov • e-mail: countyexecutive@monroecounty.gov

This is a Type II Action pursuant to 6 NYCRR §617.5(c)(26) ("routine or continuing agency administration and management, not including new programs or major reordering of priorities that may affect the environment") and is not subject to further review under the State Environmental Quality Review Act.

Funding for this action is included in the 2023 operating budget of the Sheriff's Office, fund 9001, funds center 3802010000, Civil Bureau, and will be requested in future years' budgets. No additional net County support is required in the current Monroe County budget.

I recommend that this matter be referred to the appropriate committee(s) for favorable action by Your Honorable Body.

Adam J. Bello

Monroe County Executive

By	Legislators	Dondorfer	and	Smith
- 1	TIPETOTALCOLO	, 200111101	***	~

Intro. No
RESOLUTION NO OF 2023
EXTENDING PROVISIONS OF SECTION 89-P OF NEW YORK STATE RETIREMENT AND SOCIAL SECURITY LAW TO MEMBERS EMPLOYED AS DEPUTY SHERIFF-CIVIL IN COUNTY OF MONROE
BE IT RESOLVED BY THE LEGISLATURE OF THE COUNTY OF MONROE, as follows:
Section 1. Pursuant to Section 89-x of the New York State Retirement and Social Security Law, the Monroe County Legislature hereby authorizes the extension of the provisions of Section 89-p of the New York State Retirement and Social Security Law to those members employed as deputy sheriff-civil in Monroe County.
Section 2. Funding for this action is included in the 2023 operating budget of the Sheriff's Office, general fund 9001, funds center 3802010000, Civil Bureau, and will be requested in future years' budgets.

Section 3. County Charter.	This resolution shall take effect in	accordance wit	th Section C2	-7 of the Moi	nroe
2	tee; August 22, 2023 - CV: 9-0 nmittee; August 22, 2023 - CV: 11-0				
ADOPTION: Date:	Vote:				
	ACTION BY THE COUNTY	<u>(EXECUTIVI</u>			
APPROVED:	VETOED:				
SIGNATURE:	DA	ATE:		_	

EFFECTIVE DATE OF RESOLUTION:



ATTACHMENTS:

Description

Referral

Resolution

File Name R23-0268.pdf ITEM_17.pdf Type
Referral Letter
Resolution



Office of the County Executive

Monroe County, New York

Adam J. Bello County Executive

August 4, 2023

No. 230268

Not to be removed from the Office of the Legislature Of Monroe County

Committee Assignment

PUBLIC SAFETY -L
ENV. & PUB. WORKS

WAYS & MEANS

To The Honorable Monroe County Legislature 407 County Office Building Rochester, New York 14614

Subject:

Amend the 2023-2028 Capital Improvement Program and the 2023 Capital Budget to Add a Project Entitled "CDC Annex - Mod B Renovation" and Authorize Financing for the Project

Honorable Legislators:

I recommend that Your Honorable Body amend the 2023-2028 Capital Improvement Program and the 2023 Capital Budget to add a project entitled "CDC Annex - Mod B Renovation," in the amount of \$1,000,000, and authorize financing for the project in the amount of \$1,000,000.

Pursuant to Resolution 62 of 2023, Your Honorable Body authorized a contract for the construction of new facilities at the Children's Detention Center in the Town of Rush. A notice-to-proceed was issued and the work began in May of this year. The project's estimated completion date is December 2024. In the interim, the Courts have increased the number of juveniles assigned to the Children's Detention Center and the occupancy limit at the Detention Center has been exceeded on various occasions. In response to the increased number of youths assigned to the Detention Center, the New York State Office of Children and Family Services ("OCFS") has permitted Monroe County to use the former Monroe County Correctional Facility located at 750 East Henrietta Road in the Town of Brighton for the supplemental placement of juveniles.

This project will create ten additional bedrooms and associated program space for the placement of juveniles at times when the Rush facility is at capacity. Modular Unit B at the former Monroe County Correctional Facility will be renovated to meet secure detention criteria to permit its potential use as a secure facility for juveniles. OCFS provided approval for design of this project on July 12, 2023. Over time OCFS will reimburse the County for forty-nine percent of the cost of constructing the secure detention beds.

This project will be considered by the Monroe County Planning Board on August 24, 2023.

The specific legislative actions required are:

- 1. Amend the 2023-2028 Capital Improvement Program to add a project entitled "CDC Annex Mod B Renovation," in the amount of \$1,000,000.
- 2. Amend the 2023 Capital Budget to add a project entitled "CDC Annex Mod B Renovation," in the amount of \$1,000,000.
- 3. Authorize financing for the project entitled "CDC Annex Mod B Renovation," in the amount of \$1,000,000.

110 County Office Building • 39 West Main Street • Rochester, New York 14614

(585) 753-1000 • fax: (585) 753-1014 • www.monroecounty.gov • e-mail: countyexecutive@monroecounty.gov

This action is a Type II Action pursuant to 6 NYCRR §617.5(c)(1) ("maintenance or repair involving no substantial changes in an existing structure or facility") and (2) ("replacement, rehabilitation or reconstruction of a structure or facility, in kind, on the same site, including upgrading buildings to meet building, energy, or fire codes unless such action meets or exceeds any of the thresholds in section 617.4 of this Part") and is not subject to further review under the State Environmental Quality Review Act.

Funding for this project, consistent with authorized uses, will be included in the capital fund to be created and any other capital fund(s) created for the same intended purpose. No additional net County support is required in the current Monroe County budget.

I recommend that this matter be referred to the appropriate committee(s) for favorable action by Your Honorable Body.

Adam I Ballo

Monroe County Executive

AJB:db

By Legislators Dondorfer, Johns, and Smith

Intro. No
RESOLUTION NO OF 2023
AMENDING 2023-2028 CAPITAL IMPROVEMENT PROGRAM TO ADD PROJECT ENTITLED "CDC ANNEX - MOD B RENOVATION"
BE IT RESOLVED BY THE LEGISLATURE OF THE COUNTY OF MONROE, as follows:
Section 1. The 2023-2028 Capital Improvement Program is hereby amended to add a project entitled "CDC Annex – Mod B Renovation" in the amount of \$1,000,000.
Section 2. Funding for this project, consistent with authorized uses, will be included in the capital fund to be created and any other capital fund(s) created for the same intended purpose.
Section 3. This resolution shall take effect in accordance with Section C2-7 of the Monroe County Charter.
Public Safety Committee; August 22, 2023 - CV: 9-0 Environment and Public Works Committee; August 21, 2023 - CV: 7-0 Ways and Means Committee; August 22, 2023 - CV: 11-0 File No. 23-0268
ADOPTION: Date: Vote:
ACTION BY THE COUNTY EXECUTIVE
APPROVED: VETOED:
SIGNATURE: DATE:
EFFECTIVE DATE OF RESOLUTION:



Description

Referral

Resolution

File Name R23-0268.pdf

ITEM_18.pdf

Type

Referral Letter Resolution



Monroe County, New York

Adam J. Bello County Executive

August 4, 2023

No. 230268

Not to be removed from the Office of the Legislature Of Monroe County

Committee Assignment

PUBLIC SAFETY -L
ENV. & PUB. WORKS

WAYS & MEANS

To The Honorable Monroe County Legislature 407 County Office Building Rochester, New York 14614

Subject:

Amend the 2023-2028 Capital Improvement Program and the 2023 Capital Budget to Add a Project Entitled "CDC Annex - Mod B Renovation" and Authorize Financing for the Project

Honorable Legislators:

I recommend that Your Honorable Body amend the 2023-2028 Capital Improvement Program and the 2023 Capital Budget to add a project entitled "CDC Annex - Mod B Renovation," in the amount of \$1,000,000, and authorize financing for the project in the amount of \$1,000,000.

Pursuant to Resolution 62 of 2023, Your Honorable Body authorized a contract for the construction of new facilities at the Children's Detention Center in the Town of Rush. A notice-to-proceed was issued and the work began in May of this year. The project's estimated completion date is December 2024. In the interim, the Courts have increased the number of juveniles assigned to the Children's Detention Center and the occupancy limit at the Detention Center has been exceeded on various occasions. In response to the increased number of youths assigned to the Detention Center, the New York State Office of Children and Family Services ("OCFS") has permitted Monroe County to use the former Monroe County Correctional Facility located at 750 East Henrietta Road in the Town of Brighton for the supplemental placement of juveniles.

This project will create ten additional bedrooms and associated program space for the placement of juveniles at times when the Rush facility is at capacity. Modular Unit B at the former Monroe County Correctional Facility will be renovated to meet secure detention criteria to permit its potential use as a secure facility for juveniles. OCFS provided approval for design of this project on July 12, 2023. Over time OCFS will reimburse the County for forty-nine percent of the cost of constructing the secure detention beds.

This project will be considered by the Monroe County Planning Board on August 24, 2023.

The specific legislative actions required are:

- 1. Amend the 2023-2028 Capital Improvement Program to add a project entitled "CDC Annex Mod B Renovation," in the amount of \$1,000,000.
- 2. Amend the 2023 Capital Budget to add a project entitled "CDC Annex Mod B Renovation," in the amount of \$1,000,000.
- 3. Authorize financing for the project entitled "CDC Annex Mod B Renovation," in the amount of \$1,000,000.

110 County Office Building • 39 West Main Street • Rochester, New York 14614

(585) 753-1000 • fax: (585) 753-1014 • www.monroecounty.gov • e-mail: countyexecutive@monroecounty.gov

Monroe County Legislature August 4, 2023 Page 2

This action is a Type II Action pursuant to 6 NYCRR §617.5(c)(1) ("maintenance or repair involving no substantial changes in an existing structure or facility") and (2) ("replacement, rehabilitation or reconstruction of a structure or facility, in kind, on the same site, including upgrading buildings to meet building, energy, or fire codes unless such action meets or exceeds any of the thresholds in section 617.4 of this Part") and is not subject to further review under the State Environmental Quality Review Act.

Funding for this project, consistent with authorized uses, will be included in the capital fund to be created and any other capital fund(s) created for the same intended purpose. No additional net County support is required in the current Monroe County budget.

I recommend that this matter be referred to the appropriate committee(s) for favorable action by Your Honorable Body.

Adam I Ballo

Monroe County Executive

AJB:db

By Legislators Dondorfer, Johns and Smith

Intro.	No		
RESOLUTION	NO.	OF	2023

BOND RESOLUTION DATED SEPTEMBER 12, 2023

RESOLUTION AUTHORIZING THE ISSUANCE OF \$1,000,000 BONDS OF THE COUNTY OF MONROE, NEW YORK, TO FINANCE THE COST OF THE CDC ANNEX - MOD B RENOVATION, IN AND FOR SAID COUNTY, AT AN ESTIMATED MAXIMUM COST OF \$1,000,000

BE IT RESOLVED BY THE AFFIRMATIVE VOTE OF **NOT LESS THAN TWO-THIRDS OF THE TOTAL VOTING STRENGTH** OF THE LEGISLATURE OF THE COUNTY OF MONROE, as follows:

Section 1. For the object or purpose of financing the cost of the renovation of Mod B at the Children's Detention Center Annex in the Town of Brighton, in and for the County of Monroe, New York (the "County"), there are hereby authorized to be issued \$1,000,000 bonds of the County, pursuant to the provisions of the Local Finance Law. The duly adopted current Capital Budget of the County, to the extent inconsistent herewith, is hereby amended to provide for the appropriation of the amount hereby authorized to pay the cost of the aforesaid specific object or purpose. The period of probable usefulness of the aforesaid specific object or purpose is twenty-five (25) years, pursuant to subdivision 12(a)(1) of paragraph a of Section 11.00 of the Local Finance Law.

Section 2. The maximum estimated cost thereof is \$1,000,000, and the plan for the financing thereof is by the issuance of \$1,000,000 bonds of said County herein authorized; provided, however, that to the extent any state and/or federal aid and/or grant and/or gift is received for the aforesaid purpose, the County Executive, or his designee, is hereby authorized to accept and shall use such funds to redeem any outstanding indebtedness incurred for such purpose or apply it, dollar for dollar, to reduce the amount of bonds to be issued for such purpose.

Section 3. The faith and credit of the County are hereby irrevocably pledged for the payment of the principal of and interest on such obligations as the same respectively become due and payable. An annual appropriation shall be made in each year sufficient to pay the principal of and interest on such obligations becoming due and payable in such year. There shall annually be levied on all the taxable real property of said County a tax sufficient to pay the principal of and interest on such obligations as the same become due and payable.

Section 4. Subject to the provisions of the Local Finance Law, the power to authorize the issuance of and to sell the bonds and bond anticipation notes in anticipation of the issuance and sale of the bonds herein authorized, including renewals of such notes, is hereby delegated to the Director of Finance - Chief Financial Officer, the chief fiscal officer of the County under the Local Finance Law. The Director of Finance - Chief Financial Officer may sell such bonds or notes at public or private sale, at a discount or premium, at fixed or variable rates of interest or at no interest whatsoever, or as capital appreciation bonds, and with such amortization of principal as the Director of Finance – Chief Financial Officer shall determine is most favorable to the County, and in compliance with any rules of the State Comptroller applicable thereto. Such bonds or notes shall be of such terms, form and contents, and shall be sold in such manner, as may be prescribed by said Director of Finance - Chief Financial Officer, consistent with the provisions of the Local Finance Law. The Director of Finance - Chief Financial Officer may, in the event it is determined to issue

variable rate bonds or notes, enter into such agreements as said officer finds reasonable to facilitate the issuance, sale, resale and repurchase of such bonds or notes, as authorized under Section 54.90 of the Local Finance Law. The Director of Finance - Chief Financial Officer is also authorized to enter into such agreements and take such other action as may be necessary or appropriate and lawful to assure that, to the extent possible, (i) interest on the bonds and notes authorized hereby will not be includable in the gross income, for federal income tax purposes, of the recipients thereof, and (ii) to enable the purchaser thereof to comply with Securities and Exchange Commission Rule 15c2-12. The Director of Finance – Chief Financial Officer is hereby further delegated all powers of this County Legislature with respect to agreements for credit enhancement, derived from and pursuant to Section 168.00 of the Local Finance Law, for such bonds or notes, including, but not limited to the determination of the provider of such credit enhancement facility or facilities and the terms and contents of any agreement or agreements related thereto.

Section 5. All other matters, except as provided herein, relating to such bonds or notes, including prescribing whether manual or facsimile signatures shall appear on said bonds or notes, prescribing the method for the recording of ownership of said bonds or notes, appointing the fiscal agent or agents for said bonds or notes, providing for the printing and delivery of said bonds or notes (and if said bonds or notes are to be executed in the name of the County by only facsimile signatures, providing for the manual countersignature of a fiscal agent or of a designated official of the County), the date, form, denominations, maturities, interest rate or rates, terms of and manner of sale and interest payment dates, place or places of payment, and also including the consolidation with other issues, shall be determined by the Director of Finance - Chief Financial Officer. The Director of Finance - Chief Financial Officer may elect to become the fiscal agent for the bonds or notes, or may contract on behalf of the County for this service pursuant to the Local Finance Law. Such bonds or notes shall contain substantially the recital of validity clause provided for in Section 52.00 of the Local Finance Law and shall otherwise be in such form and contain such recitals, in addition to those required by Section 52.00 of the Local Finance Law, as the Director of Finance - Chief Financial Officer shall determine.

Section 6. The validity of such bonds and bond anticipation notes, as authorized by this resolution, may be contested only if:

- such obligations are authorized for an object or purpose for which said County is not authorized to expend money, or
- 2) the provisions of law which should be complied with at the date of publication of this resolution are not substantially complied with, and
 - an action, suit or proceeding contesting such validity is commenced within twenty (20) days after the date of such publication, or
- 3) such obligations are authorized in violation of the provisions of the Constitution.

Section 7. This resolution shall constitute a statement of official intent for purposes of Section 1.150-2 of the Treasury Regulations. Other than as specified in this resolution, no monies are, or are reasonably expected to be, reserved, allocated on a long-term basis, or otherwise set aside with respect to the permanent funding of the objects or purposes described herein.

County Charter and the Clerk of the Legislature is h	effect in accordance with Section C2-7 of the Monroe ereby authorized and directed to publish this resolution or notice attached in substantially the form and in the manner w.
Public Safety Committee; August 22, 2023 - CV: 9-0 Environment and Public Works Committee; August Ways and Means Committee; August 22, 2023 - CV: File No. 23-0268.br	21, 2023 - CV: 7-0
ADOPTION: Date: September 12, 2023	Vote:
ACTION BY THE	COUNTY EXECUTIVE
APPROVED:V	ETOED:
SIGNATURE:	DATE:
EFFECTIVE DATE OF RESOLUTION:	



Description

Referral

Resolution

File Name R23-0269.pdf

ITEM_19.pdf

Type

Referral Letter Resolution



Monroe County, New York

Adam J. Bello
County Executive

No. 230269

Not to be removed from the

Office of the Legislature Of Monroe County

OFFICIAL FILE COPY

Committee Assignment

-L

WAYS & MEANS

August 4, 2023

To The Honorable Monroe County Legislature 407 County Office Building Rochester, New York 14614

Subject: Authorize Various Budget Appropriations Transfers Related to the 2023 Operating Budget

Honorable Legislators:

I recommend that Your Honorable Body authorize a series of budget appropriations transfers which will revise the 2023 amended budget to conform to the 2023 anticipated financial needs. The reason for the necessity of these transactions is to allow for cash-funding of certain capital project expenditures, to better align employee benefit contracts with the Human Resources department, support higher service volumes at County parks and golf courses, and address other areas of need.

This action is consistent with similar actions taken in prior years during the 4th quarter. It is authorized by Monroe County Administrative Code Section A8-4, "Supplemental Appropriations", Section A8-6, "Unanticipated Revenues" and Section A8-8, "Budget Controls."

The specific legislative action required is to authorize various budget appropriations transfers related to the 2023 operating budget in accordance with the attachment hereto.

There will be no net effect on the County's property tax levy as a result of this action.

I recommend that this matter be referred to the appropriate committee(s) for favorable action by Your Honorable Body.

Adam J. Bello

Monroe County Executive

110 County Office Building • 39 West Main Street • Rochester, New York 14614 (585) 753-1000 • fax: (585) 753-1014 • www.monroecounty.gov • e-mail: countyexecutive@monroecounty.gov

2023 3RD QUARTER REALLOCATION ADDENDUM

FD	DEP	DP NAME	FUND CENTER	FC NAME	ĊI		то		FROM
1957	80	TRANSPORTATION	8002040000	ROAD MAINTENANCE	NA	\$	2,193,247		
1959	80	TRANSPORTATION	8002040000	ROAD MAINTENANCE	NA	\$	3,300,000		
1799	25	DISTRICT ATTORNEY	2501010000	CENTRAL ADMINISTRATION	NA	\$	262		
9001	12	FINANCE DEPARTMENT	1209020000	COUNTY GENERAL	Cash	П		\$ (5,493,509
						П			
1874	80	TRANSPORTATION	8002010000	ROAD MAINTENANCE	NA	\$	97,906		
1897	80	TRANSPORTATION	8002010000	ROAD MAINTENANCE	NA	\$	34,191		
9002	80	TRANSPORTATION	8001010000	DOT ADMIN/PLANNING	Cash	П		\$	132,097
						П			
		· · · · · · · · · · · · · · · · · · ·		CAPITAL FUND TOTAL		\$	5,625,606	\$:	5,625,606
9001	17	HUMAN RESOURCES	1701010000	HR -CIVIL SERVICE SUPPORT	504320	\$	235,285		
9001	17	HUMAN RESOURCES	1703010000	EMPLOYMENT SUPPORT SVCS	504320	\$	82,341		
9001	17	HUMAN RESOURCES	1703010000	EMPLOYMENT SUPPORT SVCS	504320	\$	180,000		
9001	58	PUBLIC HEALTH	5804010000	FORENSIC PATH/ADMIN	505040	\$	110,000		
9001	74	VETERANS SERVICE AGENCY	7401010000	VETERANS SVC	501000	\$	50,000		
9001	88	PARKS	8804010000	SENECA ZOO ADMIN	504800	\$	28,000		
9001	88	PARKS	8804010000	SENECA ZOO ADMIN	504205	\$	8,000		
9001	88	PARKS	8804010000	SENECA ZOO ADMIN	505055	\$	90,000	П	
9001	88	PARKS	8804010000	SENECA ZOO ADMIN	505070	\$	10,000		
9001	88	PARKS	8808010000	GOLF COURSE - ADMINISTRATION	504265	\$	10,000		
9001	88	PARKS	8808010000	GOLF COURSE - ADMINISTRATION	504376	\$	5,000		
9001	88	PARKS	8808010000	GOLF COURSE - ADMINISTRATION	505015	\$	30,000		
9001	88	PARKS	8808010000	GOLF COURSE - ADMINISTRATION	505120	\$	40,000		
9001	88	PARKS	8802010000	PARKS OP ADMIN	501000	\$	130,000		
9001	88	PARKS	8802010000	PARKS OP ADMIN	501005	\$	200,000		
9001	88	PARKS	8803010000	SUPPORT SVC ADMIN	501000	\$	55,000		
9001	88	PARKS	8803010000	SUPPORT SVC ADMIN	501005	\$	80,000		
9001	88	PARKS	8808010000	GOLF COURSE - ADMINISTRATION	501000	\$	130,000		
9001	88	PARKS	8808010000	GOLF COURSE - ADMINISTRATION	501005	\$	205,000		
9001	12	FINANCE DEPARTMENT	1209030000	TRF TO OTHER FUNDS	509035	\$	180,000		
9001	51	HUMAN SERVICES	5110010000	SAFETY NET ASSIST	504400	П		\$	1,858,626
		1		GENERAL FUND TOTAL		\$	1,858,626	\$	1,858,626
	1		"			П			
9002	80	TRANSPORTATION	8002040000	ROAD MAINTENANCE	503000	\$	180,000		
9002	80	TRANSPORTATION	8001010000	DOT-ADMIN/PLANNING	412000	\$	(180,000)		
						П			
	1		1	ROAD FUND TOTAL		\$		\$	-
				GRAND TOTAL		\$	7,484,232	\$	7,484,232

Bv	Legis	ators	Smith	and	Delchanty
----	-------	-------	-------	-----	-----------

Intro. No
RESOLUTION NO OF 2023
AUTHORIZING VARIOUS BUDGET APPROPRIATIONS TRANSFERS RELATED TO 2023 OPERATING BUDGET
BE IT RESOLVED BY THE LEGISLATURE OF THE COUNTY OF MONROE, as follows:
Section 1. The Monroe County Legislator hereby authorizes various budget appropriations transfers related to the 2023 operating budget in accordance with the attachment hereto.
Section 2. This resolution shall take effect in accordance with Section C2-7 of the Monroe County Charter.
Ways and Means Committee; August 22, 2023 - CV: 9-2 File No. 23-0269
ADOPTION: Date: Vote:
ACTION BY THE COUNTY EXECUTIVE
APPROVED: VETOED:
SIGNATURE: DATE:

EFFECTIVE DATE OF RESOLUTION:

2023 3RD QUARTER REALLOCATION ADDENDUM

FD	DEP	DP NAME	FUND CENTER	FC NAME	CI	TO	FROM
1957	80	TRANSPORTATION	8002040000	ROAD MAINTENANCE	NA	\$ 2,193,247	
1959	80	TRANSPORTATION	8002040000	ROAD MAINTENANCE	NA	\$ 3,300,000	
1799	25	DISTRICT ATTORNEY	2501010000	CENTRAL ADMINISTRATION	NA	\$ 262	
9001	12	FINANCE DEPARTMENT	1209020000	COUNTY GENERAL	Cash		\$ 5,493,509
1874	80	TRANSPORTATION	8002010000	ROAD MAINTENANCE	NA	\$ 97,906	
1897	80	TRANSPORTATION	8002010000	ROAD MAINTENANCE	NA	\$ 34,191	
9002	80	TRANSPORTATION	8001010000	DOT ADMIN/PLANNING	Cash		\$ 132,097
	T			CAPITAL FUND TOTAL		\$ 5,625,606	\$ 5,625,606
9001	17	HUMAN RESOURCES	1701010000	HR -CIVIL SERVICE SUPPORT	504320	\$ 235,285	
9001	17	HUMAN RESOURCES	1703010000	EMPLOYMENT SUPPORT SVCS	504320	\$ 82,341	
9001	17	HUMAN RESOURCES	1703010000	EMPLOYMENT SUPPORT SVCS	504320	\$ 180,000	
9001	58	PUBLIC HEALTH	5804010000	FORENSIC PATH/ADMIN	505040	\$ 110,000	
9001	74	VETERANS SERVICE AGENCY	7401010000	VETERANS SVC	501000	\$ 50,000	
9001	88	PARKS	8804010000	SENECA ZOO ADMIN	504800	\$ 28,000	
9001	88	PARKS	8804010000	SENECA ZOO ADMIN	504205	\$ 8,000	
9001	88	PARKS	8804010000	SENECA ZOO ADMIN	505055	\$ 90,000	
9001	88	PARKS	8804010000	SENECA ZOO ADMIN	505070	\$ 10,000	
9001	88	PARKS	8808010000	GOLF COURSE - ADMINISTRATION	504265	\$ 10,000	
9001	88	PARKS	8808010000	GOLF COURSE - ADMINISTRATION	504376	\$ 5,000	
9001	88	PARKS	8808010000	GOLF COURSE - ADMINISTRATION	505015	\$ 30,000	
9001	88	PARKS	8808010000	GOLF COURSE - ADMINISTRATION	505120	\$ 40,000	
9001	88	PARKS	8802010000	PARKS OP ADMIN	501000	\$ 130,000	
9001	88	PARKS	8802010000	PARKS OP ADMIN	501005	\$ 200,000	
9001	88	PARKS	8803010000	SUPPORT SVC ADMIN	501000	\$ 55,000	
9001	88	PARKS	8803010000	SUPPORT SVC ADMIN	501005	\$ 80,000	
9001	86	PARKS	8808010000	GOLF COURSE - ADMINISTRATION	501000	\$ 130,000	
9001	88	PARKS	8808010000	GOLF COURSE - ADMINISTRATION	501005	\$ 205,000	
9001	12	FINANCE DEPARTMENT	1209030000	TRF TO OTHER FUNDS	509035	\$ 180,000	
9001	51	HUMAN SERVICES	5110010000	SAFETY NET ASSIST	504400		\$ 1,858,626
-							
				GENERAL FUND TOTAL		\$ 1,868,626	\$ 1,858,626
9002	80	TRANSPORTATION	8002040000	ROAD MAINTENANCE	503000	\$ 180,000	
9002	80	TRANSPORTATION	8001010000	DOT-ADMIN/PLANNING	412000	\$ (180,000)	<u> </u>
3002	100	HARDEANIATION	0001010000	DO PROMINE CONTINUO		,,,,,,,,,,,,	
				ROAD FUND TOTAL		\$.	\$ -
							0 - 10 - 20
	1			GRAND TOTAL		\$ 7,484,232	\$ 7,484,232



Description

Referral

Resolution

File Name

R23-0271.pdf ITEM_20.pdf Type

Referral Letter Resolution



Monroe County, New York

Adam J. Bello County Executive

OFFICIAL FILE COPY

Not to be removed from the Office of the Legislature Of Monroe County

Committee Assignment

-L

WAYS & MEANS

August 15, 2023

To The Honorable Monroe County Legislature 407 County Office Building Rochester, New York 14614

Subject: Remove 5 Flint Street and 15 Flint Street from In Rem Action 147 (Index No. E2023003207)

Honorable Legislators:

I recommend that Your Honorable Body approve the Director of Finance to remove 5 Flint Street, Rochester, New York 14607 (Tax ID Number 121.77-1-10.001) and 15 Flint Street, Rochester, New York 14607 (Tax ID Number 121.77-1-11) (together, the "Property") from In Rem Action 147 (Index No. E2023003207), in accordance with § 635-9 of the Monroe County Code because the parcels are known hazardous waste sites.

Under the Monroe County In Rem Tax Foreclosure Act (the "Act"), the Director of Finance may withdraw any parcel from an in rem tax foreclosure proceeding, with the approval by resolution of the Legislature, if the parcel qualifies for one of the reasons set forth in the Act. One such permissible reason is if the County's tax lien affects a parcel which is either a known or suspected hazardous waste site. Investigations at the Property indicate the widespread presence of various contaminants in soil and groundwater including petroleum compounds, metals, PCBs, pesticides, and some chlorinated volatile organic compounds.

The specific legislative action required is to approve the Director of Finance to remove 5 Flint Street, Rochester, New York 14607 (Tax ID Number 121.77-1-10.001) and 15 Flint Street, Rochester, New York 14607 (Tax ID Number 121.77-1-11) from In Rem Action 147 (Index No. E2023003207) in accordance with § 635-9 of the Monroe County Code because the parcels are known hazardous waste sites.

This is a Type II Action pursuant to 6 NYCRR § 617.5(c)(26) ("routine or continuing agency administration and management, not including new programs or major reordering of priorities that may affect the environment") and is not subject to further review under the State Environmental Quality Review Act.

This resolution will have no impact on the revenue or expenditures of the current Monroe County budget.

I recommend that this matter be referred to the appropriate committee(s) for favorable action by Your Honorable Body.

WW Lex

Monroe County Executive

By Legislators Smith and Delehanty

Intro No
RESOLUTION NO OF 2023
REMOVING 5 FLINT STREET AND 15 FLINT STREET FROM IN REM ACTION 147 (INDEX NO. E2023003207)
BE IT RESOLVED BY THE LEGISLATURE OF THE COUNTY OF MONROE, as follows:
Section 1. The Monroe County Legislator hereby approves the Director of Finance to remove 5 Flint Street, Rochester New York 14607 (Tax ID Number 121.77-1-10.001) and 15 Flint Street, Rochester, New York 14607 (Tax ID Number 121.77-1-11) from In Rem Action 147 (Index No. E2023003207) in accordance with §635-9 of the Monroe County Code because the parcels are known hazardous waste sites.
Section 2. This resolution shall take effect in accordance with Section C2-7 of the Monroe County Charter.
Ways and Means Committee; August 22, 2023 – CV: 11-0 File No. 23-0271
ADOPTION: Date: Vote:
ACTION BY THE COUNTY EXECUTIVE
APPROVED: VETOED:
SIGNATURE: DATE:
EFFECTIVE DATE OF RESOLUTION:



Description

Referral

Resolution

File Name R23-0273.pdf ITEM_21.pdf Type
Referral Letter
Resolution



Monroe County, New York

Adam J. Bello County Executive

September 8, 2023

OFFICIAL FILE COPY
No. 239273
Not to be remeved from the
Office of the
· Logislatura Of
Monroe County
Committee Assignment
URGENT -L

To The Honorable Monroe County Legislature 407 County Office Building Rochester, New York 14614

Subject:

Authorize a Contract with Nexstar Media Inc. for an Annual Digital Advertising

Package for Recruitment and Community Engagement

Honorable Legislators:

This matter is being referred to Your Honorable Body at the request of Sheriff Todd K. Baxter.

I recommend that Your Honorable Body authorize a contract with Nexstar Media Inc., doing business locally as WROC News Channel 8 (WROC), in an amount not to exceed \$30,000 for a digital advertising package for recruitment and community engagement for the period of October 15, 2023 through October 14, 2024, with the option to renew for two (2) additional one-year terms in an amount not to exceed \$30,000 for each renewal term.

In today's employee marketplace, a digital presence is essential to reach the largest audience of prospective candidates. The pool of job applicants for law enforcement jobs is highly competitive and digital advertising will enable the Sheriff's Office to reach a larger, more encompassing audience of candidates. A large pool of applicants will enable the Sheriff's Office to hire the most qualitied persons for the job.

A request for proposals was issued for this contract and Nexstar Media Inc., doing business locally as WROC News Channel 8 (WROC), was selected as the most qualified to provide this service.

The specific legislative action required is to authorize the County Executive, or his designee, to execute a contract, and any amendments thereto, with Nexstar Media Inc., doing business locally as WROC News Channel 8 (WROC), 545 E. John Carpenter Freeway, Suite 700, Irving, Texas 75062, for an annual digital advertising package for recruitment and community engagement in an amount not to exceed \$30,000 for the period of October 15, 2023 through October 14, 2024, with the option to renew for two (2) additional one-year terms in an amount not to exceed \$30,000 for each renewal term.

Monroe County Legislature September 8, 2023 Page 2

This is a Type II Action pursuant to 6 NYCRR §617.5(c)(26) ("routine or continuing agency administration and management, not including new programs or major reordering of priorities that may affect the environment") and is not subject to further review under the State Environmental Quality Review Act.

Funding for this contract is included in the 2023 operating budget of the Sheriff's Office, general fund 9001, funds center 3800601000, Staff Services Administration, and will be requested in future years budgets. No additional net County support is required in the current Monroe County budget.

The records in the Office of the Monroe County Treasury have indicated that neither Nexstar Media Inc., doing business locally as WROC News Channel 8 (WROC), nor any of its principal officers, owe any delinquent Monroe County property taxes. The principal officers are:

Perry A, Sook, Chief Executive Officer Michael Biard, Chief Operating Officer Lee Ann Gliha, Chief Financial Officer

I recommend that this matter receive favorable action by Your Honorable Body.

Monroe County Executive

By Legislators and
Intro. No
RESOLUTION NO OF 2023
AUTHORIZING CONTRACT WITH NEXSTAR MEDIA INC. FOR ANNUAL DIGITAL ADVERTISING PACKAGE FOR RECRUITMENT AND COMMUNITY ENGAGEMENT
BE IT RESOLVED BY THE LEGISLATURE OF THE COUNTY OF MONROE, as follows:
Section 1. The County Executive, or his designee, is hereby authorized to execute a contract, and any amendments thereto, with Nexstar Media Inc. doing business locally as WROC News Channel 8 (WROC), for an annual digital advertising package for recruitment and community engagement in an amount not to exceed \$30,000 for the period of October 15, 2023 through October 14, 2024, with the option to renew for two (2) additional one-year terms in an amount not to exceed \$30,000 for each renewal term.
Section 2. Funding for this contract is included in the 2023 operating budget of the Sheriff's Office, general fund 9001, funds center 3800601000, Staff Services Administration, and will be requested in future years budgets.
Section 3. This resolution shall take effect in accordance with Section C2-7 of the Monroe County Charter.
Matter of Urgency File No. 23-0
ADOPTION: Date: Vote:
ACTION BY THE COUNTY EXECUTIVE
APPROVED: VETOED:
SIGNATURE: DATE:
EFFECTIVE DATE OF RESOLUTION:

By Legislators Smith and Delehanty

Intro. No	_
RESOLUTION NO.	OF 2023

AUTHORIZING CONTRACT WITH NEXSTAR MEDIA INC. FOR ANNUAL DIGITAL ADVERTISING PACKAGE FOR RECRUITMENT AND COMMUNITY ENGAGEMENT

BE IT RESOLVED BY THE LEGISLATURE OF THE COUNTY OF MONROE, as follows:
Section 1. The County Executive, or his designee, is hereby authorized to execute a contract, and any amendments thereto, with Nexstar Media Inc. doing business locally as WROC News Channel 8 (WROC), for an annual digital advertising package for recruitment and community engagement in an amount not to exceed \$30,000 for the period of October 15, 2023 through October 14, 2024, with the option to renew for two (2) additional one-year terms in an amount not to exceed \$30,000 for each renewal term.
Section 2. Funding for this contract is included in the 2023 operating budget of the Sheriff's Office, general fund 9001, funds center 3800601000, Staff Services Administration, and will be requested in future years budgets.
Section 3. This resolution shall take effect in accordance with Section C2-7 of the Monroe County Charter.
Matter of Urgency File No. 23-0273
ADOPTION: Date: Vote:
ACTION BY THE COUNTY EXECUTIVE
APPROVED: VETOED:
SIGNATURE: DATE:
EFFECTIVE DATE OF RESOLUTION: